# **Public Document Pack**



#### BROMSGROVE DISTRICT COUNCIL

#### MEETING OF THE COUNCIL

#### WEDNESDAY 22ND JANUARY 2025, AT 6.00 P.M.

#### PARKSIDE SUITE - PARKSIDE

#### APPENDICES DOCUMENTATION

# PLEASE NOTE THAT THE APPENDICES FOR AGENDA ITEMS 12a, 12b, 12c and 12d OF THE MAIN AGENDA PACK ARE CONTAINED IN THIS SUPPLEMENTARY PAPERS PACK.

- 12a Bromsgrove Local Heritage List (Pages 3 88)
- 12b Low Cost Housing Capital Receipts (Pages 89 110)
- 12c Carbon Reduction Strategy and Implementation Plan (Pages 111 136)
- 12d Bromsgrove Draft Air Quality Action Plan 2025 2030 (Pages 137 276)

S. Hanley Chief Executive

Parkside Market Street BROMSGROVE Worcestershire B61 8DA

14th January 2025

This page is intentionally left blank

### Alvechurch

Scarfield Wharf Stables			
Scarfield Hill	B48 7SQ	Alvechurch	BDC ID ALV001

#### Description / Summary

Stable building, probably built in 1861 after the 1847 wharf enlargement. A smaller building appears on the 1842 Tithe map, and this may be incorporated in the current building, but there are no obvious indications in the building fabric. Scarfield Wharf was originally constructed around 1806, following the construction of the canal stretch between Hopwood and Tardebigge, and included a winding hole, stables, machine house and weighbridge, the latter of which was taken from Hopwood Wharf. In 1808 the wharf was the southern terminus for a horse-drawn packet boat service, conveying goods and people between Alvechurch and Birmingham, although this enterprise only lasted 5 years. The stables likely used bricks from the then nearby Wynn's Brickworks, which operated from 1860-1939.

#### Age, Authenticity and Rarity

Mid-C19th with possible earlier parts incorporated. There are minimal signs of change to principal form and fabric since 1861, although windows and rainwater goods appear to be modern. The building is one of only a handful of surviving historic wharf buildings in the area.

#### Architectural Interest

Simple, utilitarian form with interesting brickwork.

#### Historic Interest

Historic association with the canal, particularly associated with Wynn's Brickworks as probable supplier for its principal fabric, and subsequent occupier as the brickworks leased the wharf for transporting its goods.

#### Townscape/Villagescape/Landscape Interest

Positive contribution to canal corridor, strengthening the line of the bridge and marking an intersection of travel modes.

New Alvechurch Marina Bui	lding			
Scarfield Hill	B48 7SQ	Alvechurch	BDC ID	ALV002
Description / Summary				
Marina Offices and Chandle	ry, built in the 1980s-90	Os, to designs from local	firm Frank Helm	Associates.
Age, Authenticity and Rarit	ÿ			
Late C20th, but an authent in the area.	ic and unique design; p	ossibly the only purpose	-designed modern	canal building
Architectural Interest				
Unique, modern form appe boats. The building is desig	•			-
Historic Interest				

The conversion of the wharf from industrial use to leisure use was a key moment in its history and ensured its ongoing survival as a piece of canal infrastructure. The Marina building has been the hub of local canal life for over 40 years.

Townscape/Villagescape/Landscape Interest

Positive contribution to canal corridor, modern but not jarring or harmful.

			Agenda Item 12a
The Weighbridge Freehouse			Agenda Reni 120
Scarfield Hill	B48 7SQ	Alvechurch	BDC ID ALV003
Description / Summary			
Pub, originally weighbridge offices a expansion. It was converted to a pub			•
Age, Authenticity and Rarity			
Mid-C19th with C20th conversion to puilding in the area.	pub. Exterior is w	vell preserved; the o	only known surviving weighbridge
Architectural Interest			
Symmetrical composition, casement first floor window to gable facing ca		king surrounds, deco	orative brick hood moulds, large
Historic Interest			
Historic association with the canal fumore recent social/communal impor		goods for further t	ransit at the road intersection,
Townscape/Villagescape/Landscape	Interest		
Positive contribution to canal corrido	or, marking inter	section of travel mo	des.
The Hydaulic Ram House			
Located to the east of Rowney Gree		Rowney Green	BDC ID ALV0069
Description / Summary			
A small brick structure with a flat ro possible to access so it was not clear water pressure to pump water.			<b>S P</b>
Age, Authenticity and Rarity			
Installed in the 1880's using just the House Farm and Seechem Manor - ov 1928.	•••	•	•
Architectural Interest			

Historic Interest

Provided an early supply of running water to properties in the village.

Hopwood Villago Hall			Agenda Item 12a
Hopwood Village Hall		Hopwood	
Birmingham Road	B48 7AL	Hopwood	BDC ID ALV011
Description / Summary			
Village Hall, formerly a lemonade fac opened in 1914.	ctory given to t	he village by F.J.Ba	tchelor, extended, converted and
Age, Authenticity and Rarity			
Largely early C20th conversion with	late 20th centu	ry windows. Overall	form is well preserved.
Architectural Interest			
Large, striking bay window facing Bir	rmingham Road	, rowlock brick with	plain tile window cills.
Historic Interest			
	en gifted to the	village, and a focus	of community life for over 100 years.
Townscape/Villagescape/Landscape			
Positive feature, standing forward of along with the canal bridge.	r predominant b	building line. Marks a	a 'second centre' for Hopwood village
Wharf Cottages			
Callow Hill Road	B48 7LR	Alvechurch	BDC ID ALV013
Description / Summary	D IO / LIC	, avection en	
Cottages, formerly stables to Callow	Hill Wharf from	mid-C19th which	operated as a coal vard until around
the 1920s.		rind erzen, which	operated as a coat yard until around
Age, Authenticity and Rarity			
Mid-C19th construction showing rare	use of stone; v	ery unusual for a lo	w-status building of this age, which
gives credence to the rumour that th		•	
nearby St. Lawrence's Church. Windo openings.	ows are modern	Upvc replacements	and there are signs of infilled
Architectural Interest		<b>C</b>	
Use of coursed, roughly squared ston unusually low pitch.	ie, possibly take	en from the village of	church. The slate roof has an
Historic Interest			
Historic association with the canal's	industrial use a	nd the associated co	pal yard.
Townscape/Villagescape/Landscape	Interest		
Positive contribution to canal corrido		ersection of travel m	odes.

		Aq	enda Item 12a
The Bakery, 1A			
Latimer Road	B48 7NP	Alvechurch	BDC ID ALV014
Description / Summary			
Part of former bakehouse, interwar,	converted to dw	elling in 1980s/90s.	
Age, Authenticity and Rarity			
Interwar building with later modification porches and dormer may be later ad		• • • •	sonably well preserved;
Architectural Interest			
Lancet Gothic features, rare for this gambrel roof and string course with			style dominated. Reversed
Historic Interest			
Part of original bakery serving worke	ers on interwar "N	lew Station Road" estate, r	ear train station.
Rosemary Cottages			
Bittell Road	B48 7BN	Alvechurch	BDC ID ALV018
Description / Summary			
C19th cottages with functional connection	ection to the can	al and the needle-making	industry
Age, Authenticity and Rarity C19th, present on 1842 Tithe map. S	Simple/typical for	m modernised with rende	ar and Unic windows
erven, present on 1042 rune map. 3	simple/ typicat for	in, modernised with rende	
Architectural Interest			
Historic Interest			
Original two dwelling occupied by Jo and two of his sons were needle-mal area; it is not clear if the house itse	kers. Connection	with both canal and needl	
Townscape/Villagescape/Landscape	Interest		

Positive contribution to reservoir and canalside landscape; unusual interjection sitting in lowland adjacent to embanked, raised canal.

457		Age	enda Item 12a
457			
Birmingham Road	B97 6RL	Alvechurch	BDC ID ALV022
Description / Summary			
Interwar, Modernist dwelling.			
Age, Authenticity and Rarity			
Constructed between 1927 and 193	8, in a Modernist s	style, rare in the region, and	reasonably well preserved
in overall form.			
Architectural Interest			
Unusual and well executed Moderni	st dwelling.		
Historic Interest			
Townscape/Villagescape/Landscape	e Interest		
Positive contribution to streetscape	e as a standout pie	ce of architectural design.	
The Crown Inn			
Withybed Lane	B48 7PN	Alvechurch	BDC ID ALV031
Description / Summary			
C19th boaters' inn, known locally as was nearby.	s the 'Drawbridge'	or 'Heave-up' due to the form	ner vertical lift bridge that
Age, Authenticity and Rarity			
C19th, well preserved inn with atta	ached stable block	( intact; some later subservi	ent additions.
Architectural Interest			
Simple architecture with some inte floor windows, timber shutters to f with light headers.	-		-
Historic Interest			
Social importance to village; histor	ically more so to t	he canal and local Withvbed	community
Townscape/Villagescape/Landscape			
Positive contribution to canal corrice Withybed Green.	dor and road, mar	King intersection of travel m	odes and gateway to

			Agenda Item 12a
Havencroft Nursing Home	1		
Formerly The Elms, Birmingham Roa	B48 7AS	Hopwood	BDC ID ALV032
Description / Summary			
Large, late C19th house occupying a	prominent positi	on in Hopwood, I	now a care home.
Age, Authenticity and Rarity			
Late C19th with well-preserved from	tage, but heavily	extended to rea	r.
Architectural Interest			
Asymmetrical composition with three pediment; main entrance to central modillioned, moulded cornice and sh octagonal turret roof and three winc and drip moulds. Roof is clay tiled w over left hand bay.	bay with moulden aped pediment; lows per storey u	d, two centred a right hand bay ha nder gauged bric	arch and brick buttressed porch with as two storey bay window with ck segmental arches with key blocks
Historic Interest Original high status dwelling, occupi almhouses to Belbroughton (Wood La Townscape/Villagescape/Landscape	ane) in 1903.	aker, widower o	f Richard Skidmore. Baker gave
Landmark building in streetscape wit	th mature tree so	reen to frontage	
1 & 2			
1 & 2 Birmingham Road, Hopwood	B48 7TR	Hopwood	BDC ID ALV036
Description / Summary			
C19th canal cottages associated with	ı original Hopwoo	od Wharf.	
Age, Authenticity and Rarity			
Early to mid-C19th, plan form and si	mplicity preserve	ed, but otherwise	e modernised.
Architectural Interest			
Simple cottages, painted brick and r	ecently re-roofed	in clay tiles.	
Historic Interest			
Only surviving remnant of Hopwood		-	easing of the wharf's activities, housed
canal workers including fume extrac	tion attendant fo	r Wast Hills Tunr	nel.
Townscape/Villagescape/Landscape	Interest		
Forms gateway with pub opposite, m southern portion of the village.	arking location o	f canal/road inte	ersection and the beginning of the

Post Office and Adjoining Building, 1		Age	nda Item 12a				
Bear Hill	B48 7JX	Alvechurch	BDC ID ALV037				
Description / Summary C18th former grammar school, later post office and shops in village centre.							
Age, Authenticity and Rarity C18th origins with later modifications, but reasonably well preserved overall form and materials.							
rendered unit, with bow window to right hand unit and attractive, curve	Hipped slate roof with brick stacks, dentilled eaves. Rounded arch windows to second floor of left hand, rendered unit, with bow window to ground floor shop. Tripartite window to first floor projecting section of right hand unit and attractive, curved corner shop front to ground floor. Also, to the side and visible from access, original external stair on west gable end, originally leading to 2nd floor dormitories, and blue brick,						
Historic Interest Originally a grammar school for the its various guises.	village, later post	office and shops; a central	part of village life under				
Townscape/Villagescape/Landscape Marks the edge of the retail/comme opposite.		e village, forming a gateway	with the village hall				
Town Mill							
Radford Road	B48 7LD	Alvechurch	BDC ID ALV038				
Description / Summary							
Former flour mill dating from 1875 a	at the edge of the	village centre, now convert	ed into commercial offices.				
Age, Authenticity and Rarity							
Late C19th, converted and modified industrial building in local area.	but street-facing	frontage is preserved. Rare	example of remaining				
Architectural Interest							
Designed by locally renowned archit responsible for a number of schools is three storeys with four bays, regu brick segmental arches.	and churches, and	l one time mayor of Worcest	ter. The principal building				
Historic Interest							
Historic economic importance to the	e village as a place	e of industry and employmer	nt.				
Townscape/Villagescape/Landscape		on the eastern extent along	Padford Poad				
Set back from the road, marks the e	use of the vittage	on the eastern extent along					

Λ

1

		Ade	nda Item 12a
The Old School House		, , , , , , , , , , , , , , , , , , , ,	
School Lane	B48 7SA	Alvechurch	BDC ID ALV039
Description / Summary			
Dwelling constructed circa 1856, orig	ginally attached t	o adjacent former school as	schoolmaster's house.
Age, Authenticity and Rarity			
Mid-C19th, extended and adapted, b	out main body and	l more decorative east façac	le remain intact.
Architectural Interest			
Designed by renowned architect Will clay-tiled roof and off-centre, stepp windows. Ground floor has two caser relieving arches above, and a centra gable parapet doubles as its roof.	ed brick stack. Fi ment windows un	rst floor has black brick diap der flat, polychromatic arch	bering and three casement es with segmental
Historic Interest			
Connection with the adjacent school	, built to serve th	ne parish in the nineteenth c	entury.
Townscape/Villagescape/Landscape	Interest		
Limited, edge of village and not part	ticularly promine	nt.	
Methodist Chapel			
Chapel Lane	B48 7QH	Rowney Green	BDC ID ALV040
Description / Summary			
Wesleyan chapel built in 1869, rema	ins in use as a vil	age church.	
Age, Authenticity and Rarity			
Mid-late C19th, extended to rear but	t otherwise well p	preserved; locally rare.	
Architectural Interest			
Simple, understated but with distinc	tive classical feat	ures; clearly Nonconformist	•
Historic Interest			
Local communal importance to villag	e as a spiritual h	ase and centre of communit	v life
· · · ·			,
Townscape/Villagescape/Landscape			
Limited contribution due to location	and scale.		

Red Lion Street       B48 7LG       Alvechurch       BDC ID       ALV041         Description / Summary         Baptish chapel built in 1860, remains in use as a Baptist church.         Age, Authenticity and Rarity         Mid-C19th, extended and adapted, but main body and more decorative east façade remain intact. Sunday school to rear added 1928 by Bloomer and Gough. Church is well preserved and locally rare.         Architectural Interest         Designed by well-known architect James Cranston in a High Victorian Gothic style. Cranston was also architect of, inter alia, the Grade IP listed pump rooms at Tenbury Wells. The church northeast gable of the church has grouped lancet windows in stome tracery, with a sawtooth brick, pointed arch. The east entrance door has a similar arch, whilst two small windows either side of the central group are set under drip moulds. The building is mainly brick and includes black/red polychromy.         Historic Interest       Local communal importance to village as a spiritual base and centre of community life.         Townscape/Villagescape/Landscape Interest       Positive contribution to streetscene; set back from established frontage line, but making its presence known through its decorative quality.         Old Railway Station       B48 75E       Alvechurch       BDC ID       ALV042         Description / Summary       Raidway station built in 1859 as part of the Redditch railway. Now in use as a children's nursery.       Age, Authenticity and Rarity         Mid-C19th, extended and modified but the principal form is intact. The only station in this parish.	Baptist Chapel		Age	enda Item 12a
Baptish chapel built in 1860, remains in use as a Baptish church. Age, Authenticity and Rarity Mid-C19th, extended and adapted, but main body and more decorative east facade remain intact. Sunday school to rear added 1928 by Bloomer and Gough. Church is well preserved and locally rare. Architectural Interest Designed by well-known architect James Cranston in a High Victorian Gothic style. Cranston was also architect of, inter alia, the Grade II* listed pump rooms at Tenbury Wells. The church northeast gable of the church has grouped lancet windows in stone tracery, with a sawtooth brick, pointed arch. The east entrance door has a similar arch, whilst two small windows either side of the central group are set under drip moulds. The building is mainly brick and includes black/red polychromy. Historic Interest Local communal importance to village as a spiritual base and centre of community life. Townscape/Villagescape/Landscape Interest Positive contribution to streetscene; set back from established frontage line, but making its presence known through its decorative quality. Old Railway Station Station Road <u>B48 75E</u> <u>Alvechurch</u> <u>BDC ID ALV042</u> Description / Summary Railway station built in 1859 as part of the Redditch railway. Now in use as a children's nursery. Age, Authenticity and Rarity Mid-C19th, extended and modified but the principal form is intact. The only station in this parish. Architectural Interest Simple single storey brick building with deep verge overhangs. Windows have rendered segmental arches with keyblocks. Historic Interest Important transport node historically connecting Alvechurch to surrounding towns and Birmingham; catalyst for growth of the village towards the southwest. Townscape/Villagescape/Landscape Interest	Red Lion Street	B48 7LG	Alvechurch	BDC ID ALV041
Age, Authenticity and Rarity Mid-C19th, extended and adapted, but main body and more decorative east façade remain intact. Sunday school to rear added 1928 by Bloomer and Gough. Church is well preserved and locally rare. Architectural Interest Designed by well-known architect James Cranston in a High Victorian Gothic style. Cranston was also architect of, inter alia, the Grade II* listed pump rooms at Tenbury Wells. The church northeast gable of the church has grouped lancet windows in stone tracery, with a sawtooth brick, pointed arch. The east entrance door has a similar arch, whilst two small windows either side of the central group are set under drip moulds. The building is mainly brick and includes black/red polychromy. Historic Interest Local communal importance to village as a spiritual base and centre of community life. Townscape/Villagescape/Landscape Interest Positive contribution to streetscene; set back from established frontage line, but making its presence known through its decorative quality. Old Railway Station Station Road B48 7SE Alvechurch BDC ID ALV042 Description / Summary Railway station built in 1859 as part of the Redditch railway. Now in use as a children's nursery. Age, Authenticity and Rarity Mid-C19th, extended and modified but the principal form is intact. The only station in this parish. Architectural Interest Simple single storey brick building with deep verge overhangs. Windows have rendered segmental arches with keyblocks. Historic Interest Important transport node historically connecting Alvechurch to surrounding towns and Birmingham; catalyst for growth of the village towards the southwest. Townscape/Villagescape/Landscape Interest	Description / Summary			
Mid-C19th, extended and adapted, but main body and more decorative east façade remain intact. Sunday school to rear added 1928 by Bloomer and Gough. Church is well preserved and locally rare. Architectural Interest Designed by well-known architect James Cranston in a High Victorian Gothic style. Cranston was also architect of, inter alia, the Grade II" listed pump rooms at Tenbury Wells. The church northeast gable of the church has grouped lancet windows in stone tracery, with a sawtooth brick, pointed arch. The east entrance door has a similar arch, whilst two small windows either side of the central group are set under drip moulds. The building is mainly brick and includes black/red polychromy. Historic Interest Local communal importance to village as a spiritual base and centre of community life. Townscape/Villagescape/Landscape Interest Positive contribution to streetscene; set back from established frontage line, but making its presence known through its decorative quality. Old Railway Station Station Road B48 75E Alvechurch BDC ID ALV042 Description / Summary Railway station built in 1859 as part of the Redditch railway. Now in use as a children's nursery. Age, Authenticity and Rarity Mid-C19th, extended and modified but the principal form is intact. The only station in this parish. Architectural Interest Simple single storey brick building with deep verge overhangs. Windows have rendered segmental arches with keyblocks. Historic Interest Important transport node historically connecting Alvechurch to surrounding towns and Birmingham; catalyst for growth of the village scape/Landscape Interest	Baptish chapel built in 1860, remains	s in use as a Bapti	st church.	
school to rear added 1928 by Bloomer and Gough. Church is well preserved and locally rare. Architectural Interest Designed by well-known architect James Cranston in a High Victorian Gothic style. Cranston was also architect of, inter alia, the Grade II* listed pump rooms at Tenbury Wells. The church northeast gable of the church has grouped lancet windows in stone tracery, with a sawtooth brick, pointed arch. The east entrance door has a similar arch, whilst two small windows either side of the central group are set under drip moulds. The building is mainly brick and includes black/red polychromy. Historic Interest Local communal importance to village as a spiritual base and centre of community life. Townscape/Villagescape/Landscape Interest Positive contribution to streetscene; set back from established frontage line, but making its presence known through its decorative quality. Old Railway Station Station Road B48 7SE Alvechurch BDC ID ALV042 Description / Summary Railway station built in 1859 as part of the Redditch railway. Now in use as a children's nursery. Age, Authenticity and Rarity Mid-C19th, extended and modified but the principal form is intact. The only station in this parish. Architectural Interest Simple single storey brick building with deep verge overhangs. Windows have rendered segmental arches with keyblocks. Historic Interest Important transport node historically connecting Alvechurch to surrounding towns and Birmingham; catalyst for growth of the village towards the southwest. Townscape/Villagescape/Landscape Interest	Age, Authenticity and Rarity			
Designed by well-known architect James Cranston in a High Victorian Gothic style. Cranston was also architect of, inter alia, the Grade II* listed pump rooms at Tenbury Wells. The church northeast gable of the church has grouped lancet windows in stone tracery, with a sawtooth brick, pointed arch. The east entrance door has a similar arch, whilst two small windows either side of the central group are set under drip moulds. The buidling is mainly brick and includes black/red polychromy. Historic Interest Local communal importance to village as a spiritual base and centre of community life. Townscape/Villagescape/Landscape Interest Positive contribution to streetscene; set back from established frontage line, but making its presence known through its decorative quality. Old Railway Station Station Road B48 7SE Alvechurch BDC ID ALV042 Description / Summary Railway station built in 1859 as part of the Redditch railway. Now in use as a children's nursery. Age, Authenticity and Rarity Mid-C19th, extended and modified but the principal form is intact. The only station in this parish. Architectural Interest Simple single storey brick building with deep verge overhangs. Windows have rendered segmental arches with keyblocks. Historic Interest Important transport node historically connecting Alvechurch to surrounding towns and Birmingham; catalyst for growth of the village towards the southwest. Townscape/Villagescape/Landscape Interest	-			-
architect of, inter alia, the Grade II* listed pump rooms at Tenbury Wells. The church northeast gable of the church has grouped lancet windows in stone tracery, with a sawtooth brick, pointed arch. The east entrance door has a similar arch, whilst two small windows either side of the central group are set under drip moulds. The building is mainly brick and includes black/red polychromy. Historic Interest Local communal importance to village as a spiritual base and centre of community life. Townscape/Villagescape/Landscape Interest Positive contribution to streetscene; set back from established frontage line, but making its presence known through its decorative quality. Old Railway Station Station Road B48 7SE Alvechurch BDC ID ALV042 Description / Summary Railway station built in 1859 as part of the Redditch railway. Now in use as a children's nursery. Age, Authenticity and Rarity Mid-C19th, extended and modified but the principal form is intact. The only station in this parish. Architectural Interest Simple single storey brick building with deep verge overhangs. Windows have rendered segmental arches with keyblocks. Historic Interest Important transport node historically connecting Alvechurch to surrounding towns and Birmingham; catalyst for growth of the village towards the southwest. Townscape/Villagescape/Landscape Interest	Architectural Interest			
Local communal importance to village as a spiritual base and centre of community life. Townscape/Villagescape/Landscape Interest Positive contribution to streetscene; set back from established frontage line, but making its presence known through its decorative quality. Old Railway Station Station Road B48 7SE Alvechurch BDC ID ALV042 Description / Summary Railway station built in 1859 as part of the Redditch railway. Now in use as a children's nursery. Age, Authenticity and Rarity Mid-C19th, extended and modified but the principal form is intact. The only station in this parish. Architectural Interest Simple single storey brick building with deep verge overhangs. Windows have rendered segmental arches with keyblocks. Historic Interest Important transport node historically connecting Alvechurch to surrounding towns and Birmingham; catalyst for growth of the village towards the southwest. Townscape/Villagescape/Landscape Interest	architect of, inter alia, the Grade II the church has grouped lancet windo entrance door has a similar arch, wh	* listed pump room ows in stone trace ilst two small win	ms at Tenbury Wells. The ch ry, with a sawtooth brick, p dows either side of the cen	nurch northeast gable of pointed arch. The east
Townscape/Villagescape/Landscape Interest Positive contribution to streetscene; set back from established frontage line, but making its presence known through its decorative quality. Old Railway Station Station Road B48 7SE Alvechurch BDC ID ALV042 Description / Summary Railway station built in 1859 as part of the Redditch railway. Now in use as a children's nursery. Age, Authenticity and Rarity Mid-C19th, extended and modified but the principal form is intact. The only station in this parish. Architectural Interest Simple single storey brick building with deep verge overhangs. Windows have rendered segmental arches with keyblocks. Historic Interest Important transport node historically connecting Alvechurch to surrounding towns and Birmingham; catalyst for growth of the village towards the southwest. Townscape/Villagescape/Landscape Interest	Historic Interest			
Positive contribution to streetscene; set back from established frontage line, but making its presence known through its decorative quality. Old Railway Station Station Road B48 7SE Alvechurch BDC ID ALV042 Description / Summary Railway station built in 1859 as part of the Redditch railway. Now in use as a children's nursery. Age, Authenticity and Rarity Mid-C19th, extended and modified but the principal form is intact. The only station in this parish. Architectural Interest Simple single storey brick building with deep verge overhangs. Windows have rendered segmental arches with keyblocks. Historic Interest Important transport node historically connecting Alvechurch to surrounding towns and Birmingham; catalyst for growth of the village towards the southwest. Townscape/Villagescape/Landscape Interest	Local communal importance to villag	ge as a spiritual ba	ase and centre of communit	y life.
Positive contribution to streetscene; set back from established frontage line, but making its presence known through its decorative quality. Old Railway Station Station Road B48 7SE Alvechurch BDC ID ALV042 Description / Summary Railway station built in 1859 as part of the Redditch railway. Now in use as a children's nursery. Age, Authenticity and Rarity Mid-C19th, extended and modified but the principal form is intact. The only station in this parish. Architectural Interest Simple single storey brick building with deep verge overhangs. Windows have rendered segmental arches with keyblocks. Historic Interest Important transport node historically connecting Alvechurch to surrounding towns and Birmingham; catalyst for growth of the village towards the southwest. Townscape/Villagescape/Landscape Interest	Townscape/Villagescape/Landscape	Interest		
Station Road       B48 7SE       Alvechurch       BDC ID ALV042         Description / Summary       Railway station built in 1859 as part of the Redditch railway. Now in use as a children's nursery.       Age, Authenticity and Rarity         Mid-C19th, extended and modified but the principal form is intact. The only station in this parish.       Architectural Interest         Simple single storey brick building with deep verge overhangs. Windows have rendered segmental arches with keyblocks.       Historic Interest         Historic Interest       Important transport node historically connecting Alvechurch to surrounding towns and Birmingham; catalyst for growth of the village towards the southwest.       Townscape/Villagescape/Landscape Interest			stablished frontage line, bu	t making its presence
Description / Summary Railway station built in 1859 as part of the Redditch railway. Now in use as a children's nursery. Age, Authenticity and Rarity Mid-C19th, extended and modified but the principal form is intact. The only station in this parish. Architectural Interest Simple single storey brick building with deep verge overhangs. Windows have rendered segmental arches with keyblocks. Historic Interest Important transport node historically connecting Alvechurch to surrounding towns and Birmingham; catalyst for growth of the village towards the southwest. Townscape/Villagescape/Landscape Interest	Old Railway Station			
Railway station built in 1859 as part of the Redditch railway. Now in use as a children's nursery. Age, Authenticity and Rarity Mid-C19th, extended and modified but the principal form is intact. The only station in this parish. Architectural Interest Simple single storey brick building with deep verge overhangs. Windows have rendered segmental arches with keyblocks. Historic Interest Important transport node historically connecting Alvechurch to surrounding towns and Birmingham; catalyst for growth of the village towards the southwest. Townscape/Villagescape/Landscape Interest	Station Road	B48 7SE	Alvechurch	BDC ID ALV042
Age, Authenticity and Rarity Mid-C19th, extended and modified but the principal form is intact. The only station in this parish. Architectural Interest Simple single storey brick building with deep verge overhangs. Windows have rendered segmental arches with keyblocks. Historic Interest Important transport node historically connecting Alvechurch to surrounding towns and Birmingham; catalyst for growth of the village towards the southwest. Townscape/Villagescape/Landscape Interest	Description / Summary			
Mid-C19th, extended and modified but the principal form is intact. The only station in this parish. Architectural Interest Simple single storey brick building with deep verge overhangs. Windows have rendered segmental arches with keyblocks. Historic Interest Important transport node historically connecting Alvechurch to surrounding towns and Birmingham; catalyst for growth of the village towards the southwest. Townscape/Villagescape/Landscape Interest	Railway station built in 1859 as part	of the Redditch ra	ailway. Now in use as a chil	dren's nursery.
Architectural Interest Simple single storey brick building with deep verge overhangs. Windows have rendered segmental arches with keyblocks. Historic Interest Important transport node historically connecting Alvechurch to surrounding towns and Birmingham; catalyst for growth of the village towards the southwest. Townscape/Villagescape/Landscape Interest	Age, Authenticity and Rarity			
Simple single storey brick building with deep verge overhangs. Windows have rendered segmental arches with keyblocks. Historic Interest Important transport node historically connecting Alvechurch to surrounding towns and Birmingham; catalyst for growth of the village towards the southwest. Townscape/Villagescape/Landscape Interest	Mid-C19th, extended and modified b	ut the principal fo	orm is intact. The only stati	on in this parish.
Simple single storey brick building with deep verge overhangs. Windows have rendered segmental arches with keyblocks. Historic Interest Important transport node historically connecting Alvechurch to surrounding towns and Birmingham; catalyst for growth of the village towards the southwest. Townscape/Villagescape/Landscape Interest	Architectural Interest			
Important transport node historically connecting Alvechurch to surrounding towns and Birmingham; catalyst for growth of the village towards the southwest. Townscape/Villagescape/Landscape Interest		ith deep verge ov	erhangs. Windows have reno	dered segmental arches
for growth of the village towards the southwest. Townscape/Villagescape/Landscape Interest	Historic Interest			
		-	church to surrounding towns	and Birmingham; catalyst
	Townscape/Villagescape/Landscape	Interest		

Bordesley Park Farmhouse			Agenda Item 12a
Dagnell End Road	B98 9BH	Beoley	BDC ID ALV045
	0707011	beoley	
Description / Summary Bordesley Park Farm, Alvechurch buildings.	. Partially extant	17th century unlisted f	armstead with unconverted
Age, Authenticity and Rarity			
Farmstead with C17th origins, no	w in use as a wed	lding venue.	
Architectural Interest			
The main farmhouse is a fairly ty prominent east gable stack. Time dovecote which matches with an	ber framing is visi	ble to the rear, and one	<b>.</b> .
Historic Interest			
Historically associated with Bord	esley Hall.		
Townscape/Villagescape/Landsca	ape Interest		
Positive contribution to Bordesle	•	as a historic farmstead.	
Lodge Farm (now Rowney Lodge Rowney Green Lane	Farm and Alpine I B48 7QZ	Lodge Farm) Rowney Green	BDC ID ALV046
<b>-</b>		Rowney Green	
Description / Summary Early C19th farmstead.			
Age, Authenticity and Rarity			
At least 1842 (present on Tithe m	preserved. Farms	stead retains some origi	nal outbuildings. The ownership of
Architectural Interest			
Farmhouse appears to follow Geo a rounded arched entrance fanlig possibly original; the remainder a	ght. The upper ce	ntral and right windows	low-pitched, hipped slate roof and are 4/8 sashes without horns,
Historic Interest			
No known notable associations or	inhabitants.		
Townscape/Villagescape/Landsca	ape Interest		
Positive contribution to landscap	•	eserved farmstead.	

		Aae	nda Item 12a
Village Hall			
Bear Hill	B48 7JX	Alvechurch	BDC ID ALV047
Description / Summary			
Early C20th village hall.			
Age, Authenticity and Rarity			
Built in 1929, principal features are with Upvc.	preserved althoug	h the dormer windows appea	ar to have been replaced
Architectural Interest			
Designed by Bloomer and Gough, red neaders and has contrasting brick qu crease lintels, whilst those on the m decorative brick and tile sub-cills. Do timber dormers to the roof, with a lo	oining. Windows t ain body of the bu oors have vertical	to the east projecting gable uilding are set between brick , riveted timber bars. There	have multi-layered, tile pilasters and have
Historic Interest			
Historic communal interest as a socia	al hub to the villa	ge.	
Townscape/Villagescape/Landscape			
Prominent building on Bear Hill with	unique architecti		
Tunnel House			
Wast Hills Lane	B48 7AT	Hopwood	BDC ID ALV048
Description / Summary			
House adjacent to south entrance to poarded up.	Wast Hills tunnel	, probably late C18th. Curre	ntly unoccupied and
Age, Authenticity and Rarity			
Late C18th, updated roof and porch well preserved. Unique building func		ws are boarded but potential	ly historic, overall form is
Architectural Interest			
Simple brick building with clay tiled arches with a bottom row of red, ro			
Historic Interest			
Historically associated with the cana	l tunnel's operatio	on, important to local indust	ry and commerce.
Fownscape/Villagescape/Landscape			
Prominent feature on Wast Hills Lane which is otherwise hidden in a deep	e, very close to ro	adside and helping to mark	the presence of the canal
	carcing.		

2, 4, & 6			Agenda Item 12a
Swan Street	B48 7RP	Alvechurch	BDC ID ALV049
Description / Summary			
Row of C18th cottages, originally a	workhouse, no	w three dwellings incl	uding a barbers in Number 4.
Age, Authenticity and Rarity			
C18th origins, evidence of workhou Number 4's ground floor shop front			-
Architectural Interest Two-storey, linear brick range with string at first floor level and segme signs of an older building beneath,	ental brick arch	es to ground floor wind	dows. The building's plinth shows
Historic Interest			
Historical use as a workhouse is of	interest, impor	tant to the area's socia	al history.
Townscape/Villagescape/Landscap Not highly significant, but maintair		us building line along t	he west side of Swan Street.
Groveley Hall (Groveley House)			
Birmingham Road	B31 4UH	Hopwood	BDC ID ALV050
Description / Summary			
Originally C16th farmstead with su	bstantial later a	alterations and extensi	ons, now a dwelling.
Age, Authenticity and Rarity			
C16th origins, heavily modified and externally.	l extended, but	rare for its age. Some	e parts of timber frame still visible
Architectural Interest			
Timber frame and brick farmhouse	, large modern	brick extensions are o	f low interest.
Historic Interest			
The manor of Groveley was owned 1544, then sold to John Coombes in century it was sold by Robert Midd	n 1548-9, and a	gain to Sir John Lyttel	•
Townscape/Villagescape/Landscap	e Interest		
Positive contribution to landscape		eserved farmstead.	

	e 60), Worcester and Bir	mingham Canal	Agenda Item 12a
Station Road	B48 7SQ	Alvechurch	BDC ID ALV051
Description / Summary			
Early C19th road canal road	d bridge.		
Age, Authenticity and Rarit	ty		
	k below road surface lev	vel. The lower parts of	rm is retained, as are stone end the arch stilt arrises, towpath wear.
Architectural Interest			
Stilted arch road bridge, fa	airly typical design, ston	e end pier caps remain	
Historic Interest			
Important as adjacent to fi also.	irst wharf on this sectior	n of the canal, key inte	rsection for passenger boat trips
Townscape/Villagescape/L	andscape Interest		
Positive contribution as typ	pical hump-backed canal	l bridge within canal er	nvironment
Bittell Bridge (Bridge 66),			
Bittell Bridge (Bridge 66), V Bittell Farm Road	Worcester and Birmingha B45 8BJ	am Canal Alvechurch	BDC ID ALV052
Bittell Farm Road Description / Summary	B45 8BJ		BDC ID ALV052
Bittell Farm Road	B45 8BJ		BDC ID ALV052
Bittell Farm Road Description / Summary Early C19th road canal acc Age, Authenticity and Rarit	B45 8BJ ommodation bridge.	Alvechurch	
Bittell Farm Road Description / Summary Early C19th road canal acc	B45 8BJ ommodation bridge.	Alvechurch	
Bittell Farm Road Description / Summary Early C19th road canal acc Age, Authenticity and Rarit	B45 8BJ ommodation bridge.	Alvechurch	
Bittell Farm Road Description / Summary Early C19th road canal accord Age, Authenticity and Rarit Early C19th. North side sub	B45 8BJ ommodation bridge. ty ostantially rebuilt, but so	Alvechurch	ly original.
Bittell Farm Road Description / Summary Early C19th road canal accord Age, Authenticity and Rarit Early C19th. North side sub Architectural Interest	B45 8BJ ommodation bridge. ty ostantially rebuilt, but so	Alvechurch	ly original.
Bittell Farm Road Description / Summary Early C19th road canal accor Age, Authenticity and Rarit Early C19th. North side sub Architectural Interest Stilted arch road bridge, fa	B45 8BJ ommodation bridge. ty ostantially rebuilt, but so airly typical design, roun	Alvechurch outh side is substantial nded stone coping to so	ly original.
Bittell Farm Road Description / Summary Early C19th road canal accord Age, Authenticity and Rarit Early C19th. North side sub Architectural Interest Stilted arch road bridge, far Historic Interest	B45 8BJ ommodation bridge. ty ostantially rebuilt, but so airly typical design, roun nnecting local Bittell Fa	Alvechurch outh side is substantial nded stone coping to so	ly original.

			Agenda Item 12a
Hopwood Bridge (Bridge 68	,	ngham Canal	
N/A	B48 7AQ	Hopwood	BDC ID ALV053
Description / Summary			
Early C19th road canal acc	ommodation bridge.		
Age, Authenticity and Rarit	•		
Early C19th. Substantially i an early repair.	ntact, some replaceme	nt brickwork to arch	stilt arris, with rope marks, possibly
Architectural Interest			
Stilted arch road bridge, fa end pier caps, remain.	airly typical design, part	s of rounded stone c	oping to south parapet, and stone
Historic Interest			
Marker of canal history.			
Townscape/Villagescape/L	andscape Interest		
Positive contribution as typ	vical hump-backed cana	l bridge within canal	environment.
Uplands			
Coopers Hill	B48 7BX	Alvechurch	BDC ID ALV054
Description / Summary			
Mid-C19th century dwelling	3.		
Age, Authenticity and Rari	ty		
Mid-C19th century, very we	ell preserved and rare le	evel of decorative sty	/le.
Architectural Interest			
-		•	h brick eaves, verve and string
			stone mullions at ground floor. drels over stone lintels. 1/4 octagonal
	•		side, all with decorative, coloured
Historic Interest			
Was home to local archited unknown.	t Francis Bromilow in e:	arly twentieth centu	ry; original architect and occupiers
Townscape/Villagescape/L	andscape Interest		
Limited contribution due to	o location.		

			Agenda Item 12a
St Mary's Catholic Church			
School Lane	B48 7SA	Alvechurch	BDC ID ALV055
Description / Summary			
Former mid-C19th century school	ol, now a Catholic	church.	
Age, Authenticity and Rarity			
Built 1856-8, poorly extended a house, represents a rare surviva			till legible. Paired with the school the region.
Architectural Interest			
By William Butterfield, tall and gable and to rear. Rear has a fla		•	ointed arch window to street-facing drel above.
Historic Interest			
A key part of village life in the r spiritual significance as a churcl		entieth centuries. Since	e the 1970s it has also taken on
Townscape/Villagescape/Landso	cape Interest		
Limited, edge of village and not	particularly prom	inent.	
The Peacock			
		E - sh 11	
Icknield Street	B38 0EH	Forhill	BDC ID ALV056
Description / Summary			
Early C19th century public hous	e, formerly part of	the Weatheroak Estate	е.
Age, Authenticity and Rarity			
Built circa 1826, extended and a preserved.	altered but princip	al form and a number o	of architectural features are
Architectural Interest			
Original building in an L-plan, to end stacks and shaped timber b dentilled corbelling to verge. Up includes inset post box in wall.	arge boards. South	gable stack flutes are	
Historic Interest			
Social importance to surroundin premises on Cadbury-owned lan area.	•	-	said to be the only licensed important for travellers through the
Townscape/Villagescape/Landso	cape Interest		
Positive, landmark building at a	•	s in an otherwise open	area.

Dingle House			Agenda Item 12a
Birmingham Road	B31 4UE	Alvechurch	BDC ID ALV057
	DJT 40L	Awechurch	BDC ID ALV037
Description / Summary			
C19th century farmhouse and farms	stead with unconv		
Age, Authenticity and Rarity Assumed early C19th, well preserve	d including unbor	and timber cach wi	ndows, ovtonsion to side is
subservient and does not detract.		neu timper sasii wi	ndows, extension to side is
Architectural Interest			
	ces and are 2/2 sa		, and a low-pitched, hipped slate , possibly original. Central door has
moulded cornice and pillaster surro	Julia.		
Historic Interest			
No known notable associations or in	nhabitants.		
Townscape/Villagescape/Landscape	e Interest		
Positive contribution to landscape a	as a partially pres	erved farmstead.	
Farmhouse and outbuildings at Broo	okhouse Farm		
Stonehouse Lane	B48 7BB		BDC ID ALV058
Description / Summary			
C19th, three-storey farmhouse with	n unconverted out	buildings.	
Age, Authenticity and Rarity			
Assumed early C19th original; substretained some parts of original out height is rare. Rear workshop has u	buildings. Farmho	use is modernised b	out retains overall form; three-storey
Architectural Interest			
are all modern, with segmental arc	hes, and central c ground and first f	loor has later porch	roof with brick end stacks. Windows on brick pillars. Rear workshop has huttered openings to the centre, all
Historic Interest			
No known notable associations or in	nhabitants.		
Townscape/Villagescape/Landscape	e Interest		
Positive contribution to landscape a		erved farmstead.	

Carrahawaa Miaadlarada Ca			Agenda Item 12a
Farmhouse, Woodlands Fa			<b>.</b>
Chapel Lane	B48 7QJ	Rowney Green	BDC ID ALV059
Description / Summary			
C19th farmhouse and farm	nstead with unconverted	outbuildings.	
Age, Authenticity and Rar	ity		
Assumed to be C19th, ver be earlier.	y fine and well preserved	l farmhouse. Adjacent b	arn is timber framed and likely to
Architectural Interest			
to both floors of right and all horned. All windows ha	l left bays; central bay ha ave plaster quoin surroun ss to the roof, with timbe	as infilled first floor win Ids, ground floor also wi	acks. Three bays with 8/8 sashes dow and 6/6 sash to ground floor, th drip moulds. The adjacent barn or; ground floor not discernible
Historic Interest			
No known notable associa	tions or inhabitants.		
Townscape/Villagescape/ Positive contribution to la		eserved farmstead.	
Lea End House			
Lea End Lane	B48 7AY	Lea End	BDC ID ALV060
Description / Summary			
C18th farmstead with late	er farmhouse and unconv	erted outbuildings.	
Age, Authenticity and Rar	ity		
	probably original as it sho	-	of timber frame. Farmhouse is
Architectural Interest			
right gable and secondary giant brick stack. Window	projecting gable off-cen s are all casements with	tre. Entrance door is of a unique, beaded profil	vith projecting left gable, flush f-centre to right, adjacent to e to transoms and mullions and four-centred brick arches over.
Historic Interest			
No known notable associa	tions or inhabitants.		
Townscape/Villagescape/	Landscape Interest		
	•	eserved farmstead; land	Imark building on Lea End Lane.

			Agenda Item 12a
Peacock Cottage			
Icknield Street	B38 0EH	Forhill	BDC ID ALV061
Description / Summary			
C19th blacksmith's shop, now	dwelling, with uncon	verted outbuilding.	
Age, Authenticity and Rarity			
Early C19th, maybe coeval w windows and doors, but form		ent, as they have sor	ne similar detailing. Modernised
Architectural Interest			
Two storey brick cottage with moulds, matching the Peacoc			windows have projecting brick drip -centred brick arch.
Historic Interest			
Noted as house, blacksmith's	shop and garden on 1	842 Tithe apportionr	nent.
Townscape ///illagoscape /l.an	decapa Interest		
Townscape/Villagescape/Lan Positive contribution to cross	•	dary landmark, addiı	ng to group value with the Peacock
20 & 22			
Bear Hill	B48 7JX	Alvechurch	BDC ID ALV062
Description / Summary Late C19th cottages.			
Age, Authenticity and Rarity			
	eserved externally, a	rare example of sim	ple domestic work by John Cotton.
Architectural Interest			
Designed by John Cotton, syn	per-modillioned verge		stack from a plain tiled roof. Each barge boards. First and ground floor
Historic Interest			
No known notable association	ıs or inhabitants.		
Townscape/Villagescape/Lan	dscape Interest		
Positive contribution to conti	•	Hill; understated bu	it very well detailed.

# Agondo Itom 120

The Swan Public House			Ayenua ilem 12a
Swan Street	B48 7RP	Alvechurch	BDC ID ALV063
Description / Summary			
C19th public house.			
Age, Authenticity and Rarity			
Mid-C19th, well preserved externation	ally.		
Architectural Interest			
Four bays with wagon door to sout has a volute-bracketed cornice ov		-	-
Historic Interest			
Historic communal importance to	village.		
Townscape/Villagescape/Landsca	pe Interest		
Positive contribution to streetscap continues the sense of enclosure.	pe, stands out as	s a public building amon	g a mainly residential street, but
Fairfield			
Radford Road	B48 7ST	Alvechurch	BDC ID ALV064
Description / Summary			
Early C20th detached dwelling.			
Age, Authenticity and Rarity			
Built in 1906, appears to have mo & Crafts at this scale.	dern windows bu	ut otherwise well preser	ved, a rare example in area of Arts
Architectural Interest			
Designed by Gerald McMichael and with two gable projections and a entrance door has a stepped, rour southern end.	low, sweeping re	oof with dormers at first	floor and attic level. The
Historic Interest			
No known notable associations or	inhabitants.		
Townscape/Villagescape/Landsca	pe Interest		
Located in a largely open area, it	contributes pos	itively to the landscape	as a unique, landmark building.

Hopwood House Inn			Agenda Item 12a
Birmingham Road	B48 7AB	Hopwood	BDC ID ALV065
Description / Summary			
C19th public house associat	ed with development of	of Hopwood Wharf.	
Age, Authenticity and Rarit	у		
Built in 1867, the building h canal-facing façade remain		extended to the south	and west, although its principal
Architectural Interest			

Simple, gabled rectangle form, with 2/2 sash windows and flat, rubbed brick arches and two canted bays to the ground floor. The roof ridge has decorative crest tiles, but these may be replicas as the main roof slates are not original.

**Historic Interest** 

Historic communal importance to village and to the development of the canal and its users.

Townscape/Villagescape/Landscape Interest

Forms gateway with cottages opposite, marking location of canal/road intersection and the beginning of the southern portion of the village.

Wast Hills House			Agenda item 12a
Wast Hills Lane	B38 9ET	Alvechurch	BDC ID ALV066
Description / Summary			
Early C20th mansion built f	or W.A. Cadbury.		
Age, Authenticity and Rarit	у		
Puilt in 1005 the building b	as been altered and a	dapted but its overall for	m and character remain. Pare for

1 - ----

Built in 1905, the building has been altered and adapted but its overall form and character remain. Rare for its size and period.

#### Architectural Interest

Designed by Arthur E. McKewan, with a matching lodge adjacent to the access. The house is of roughcast over brick with sandstone dressings, diamond patterned gables and green slate roofs, rather like over-scaled Voysey. It has two storeys with attic and a spinal corridor to each floor with rooms at either side. The entrance front has a series of three gables at left and the single-storey service court at right. The fenestration is of two and three-light casements with stone surrounds and there are inserted C20th windows to the first floor. The doorway is at far left. It has a cambered arch with a keystone and to the immediate right of this there is a datestone which is inscribed "C / WA+EH / 1905". To right of this are two conjoined gables, the left hand one of which has a projecting C20th extension to the present dining room with a flat roof at ground floor level with four-light window. The kitchen court has a hipped roof with a louvred bellcote. The entrance hall has an inglenook fireplace with oak panelling, polychromatic tiling and a copper hood to the fire and fixed benches. There are stained glass windows to the inglenook showing a ship [probably of 1930s date] and to the heads of the basket-arched lights of the screen which divides the entrance lobby from the seating area. A broad spinal corridor at ground floor level has slender vertical panels to the walls which extend up to a plate rack and have niches with hood moulds and projecting shelves with brackets. The entrance hall staircase is of open-well design. The newel posts are of square section with carved foliage to the corners and caps. The study has fitted shelves, drawers and cupboards of mahogany. The mezzanine landing of the later [1910] staircase, at west, has a mullioned and transomed window of three lights including panels of Pre-Raphaelite-influenced design. Several of the ceilings at ground floor and first floor levels have panels with foliage in relief.

#### Historic Interest

Built for William Adlington Cadbury of the prominent local Quaker family. It was initially intended as a summer house for the family, who continued to also live at Edgbaston. Improvements in the roads between Wast Hills and Bournville and the purchase of a motor car made it possible to live at Wast Hills all year round and additions were built in 1910, also by McKewan. The Cadbury family gave the house to the University of Birmingham in 1968 and it was used as a conference centre until shortly before 2007.

#### Townscape/Villagescape/Landscape Interest

Despite its size, the dwelling is well concealed from public view, nevertheless it makes a positive contribution to the landscape as a landmark building.

### Agenda Item 12a

Bordesley Hall			/ .90	
The Holloway	B48 7QA	Rowney Green		BDC ID ALV067

#### Description / Summary

C18th hall and its former gardens and park.

#### Age, Authenticity and Rarity

C18th hall with possible earlier origins for the original park. The hall was heavily modified, extended and its immediate setting developed in the C20th, however much of this has now been removed to make way for a residential development.

#### Architectural Interest

The southeast elevation is of most interest and comprises two storeys divided into five bays, with a projecting central bay with entrance portico under, it appears, a copper roof. First floor windows are 8/12 horned timber sashes and ground floor 12/12 to match. There are stone details such as a square string course and moulded cornice, but most detailing is lost due to the fact the building has been roughcast rendered. A raised forecourt is laid out in front of this elevation, from which there are restricted, but still available in glimpses, views out across the landscape, including the hall's former parkland and beyond.

#### Historic Interest

The hall's origins are associated with Lord Foley, and the land is thought to have originally been part of Bordesley Abbey's estate, sold to Edward Lord Windsor in the sixteenth century, following the Dissolution. A number of associated farmhouses and barns in the area also add to the historic group value of the Bordesley estate.

#### Townscape/Villagescape/Landscape Interest

The landscaped park has been eroded and subdivided and a tree belt south of the Hall now obscures much of the view to and from the Hall and its former parkland landscape, however views to the southeast remain possible, particularly in winter months when the deciduous trees shed their leaves. Despite erosion, there remain untouched pockets of the nineteenth century parkland, visible from the site and identifiable in aerial photography. This includes small stands of trees, ponds, boundary positions and the scar of one of the historic footpaths through the park.

## Agenda Item 12a

Canadian War Memorial	1	genda nem 12
On land close to the corner of Rown	Rowney Green	BDC ID ALV068
Description / Summary		
A small plaque with the following wording, ' FO H H BARTON PO G J GALLAGHER Sgt CRG LONG PO J H MAGNES Sgt A J O'Neill OF THE ROYAL CANADIAN AIR FORCE WHO LC AT ROWNEY GREEN ON 9 NOV 1943 ''WE WILL REMEMBER THEM'' Alvechurch Ex-servicemen Association 2007 It is mounted on the ground adjacent to a Ma	OST THEIR LIVES WHEN THEIR W	
Age, Authenticity and Rarity		
A modest, early 21st century memorial, whic crashed in Rowney Green during the Second		nen killed when their plane
Architectural Interest		
Historic Interest		

### Belbroughton

### Belbroughton Primary School

Bradford Lane	DY9 9TF	Belbroughton	BDC ID	BEL001

Description / Summary

School building by J.A Chatwin constructed from brick with clay tiled roof in a Gothic style.Vigorous diapered red and blue brick work with a central stepped gable with chimney. Bold, circular cloackroom apse left of porch with conical roof. Large modern extension to the rear.

#### Age, Authenticity and Rarity

Though the school building has been significantly extended to the rear, it is considered that the principal elevation fronting Bradford Lane retains its authenticity and is a good example of J.A Chatwin's work.

#### Architectural Interest

Described by Pevsner as being 'Gothic, 1876, nothing special'. However, it is considered that the front, principal elevation of the building is of high architectural merit. Was designed by the architect J.A Chatwin who went on to become the principal architect for Lloyds Bank, amongst other things. He designed a number of buildings in Birmingham and the Midlands, many now listed. The school was built by Mr Thomas Baylis of Belbroughton who also built the school at Fairfield.

#### Historic Interest

The school is illustrative of an important aspect of both local and social history and serves a5s a reminder of the development of the settlement in that it usurped 'The Old Schoolhouse' on Church Hill.

#### Townscape/Villagescape/Landscape Interest

In a prominent location on the route into the Belbroughton Conservation Area and is a striking local landmark.

22, 24 & 26

Church Hill

DY9 0DT

Belbroughton

BDC ID BEL002

Agenda Item 12a

#### Description / Summary

C18th and originally built as almshouses and converted to a parish workhouse in 1823, with it becoming subdivided into a beerhouse and a shop with associated houses following its sale in 1837. IT stayed as a public house until the 1970s when it was converted into a restaurant and finally to a single dwelling circa 2001. Sitting over two storeys and five principle bays and constructed in red brick, reading from left: tripartite timber casement with leaded lights set under arched lintel with similar to first floor set under dentilled eaves; door with canopy, now closed; double casement to ground and first floor; main entrance door set under flat bracketed canopy with pilasters; double casement to ground and first floors. Right hand three bays consist of a pair of large 4/4 fixed lights with smaller lights at top, separated by door now disused, each with timber and leaded canopies. Tripartite casements to first floor. Shallow hipped roof covered in blue slate with one double brick stack to right centre of roof.

#### Age, Authenticity and Rarity

The building is an authentic and rare example of an Almshouse dating to the C18th.

#### Architectural Interest

Its simple and understated architecture with modern, but sympathetic, windows, retaining original slate roof. Large windows to right-hand bay are likely to be later inserts from the use as a pub/ beerhouse.

#### Historic Interest

The building is illustrative of changing social needs within the parish. The building was originally a poor house before being used as a Workhouse in 1823. By 1837 the workshouse was sold following the new Bromsgrove Union. It then became a public house, then restaurant and is now used as a private dwelling.

Old School House, 28		<i>F</i>	Agenda Item 12a
Church Hill	DY9 0DT	Belbroughton	BDC ID BEL003
Description / Summary			
gable roof with dentilated features projecting first fl under the eaves. Construc	l brick cornice at eaves. loor with flat roof, stone ted of local red brick wi ded casements. Three po	Two chimney stack to the carved 'The Old School I th sandstone end quoins. pint ogee stone arched do	ipal elevation comprising a tile e south end of roof. Central bay House/ Circa 1750' positioned Mullioned stone window porway. Originally built as single
Age, Authenticity and Rar	ity		
The building retains its au carried out in the 1990s.	thenticity and has had m	ninimal alterations, altho	ugh some restoration work was
Architectural Interest			
The building is a good exa	mple of Gothic architect	ure within the parish cor	nstructed in sandstone.
Historic Interest			
		ing a building of bistoria	and in the second second second
			social importance due to its Belbroughton Primary School on
Townscape/Villagescape/	Landscape Interest		
Building is in a prominent Conservation Area Apprais		er of Church Hill. Noted	as a landmark building in the
Outbuilding to Fieldhouse	Farm		
Dark Lane	DY9 9SS	Belbroughton	BDC ID BEL004
Description / Summary			
Outbuilding to Field House chimneys, ornated gablets	-	•	k Lane with 6 matching, slender er.
Age, Authenticity and Rar	ity		
A traditional outbuilding v	vith an unusually high lev	vel of detail and craftsma	anship.
Architectural Interest			

Historic Interest

Townscape/Villagescape/Landscape Interest

The building forms an essential part of the street scene giving the north-eastern end of the village a sense of place.

			Agenda Item 12a
Outbuilding east of 8 Drayton Roa	d		igenda item 12a
Hackmans Gate Lane	DY9 0DX	Belbroughton	BDC ID BEL005
Description / Summary			
Red brick construction with gable brickwork in the eaves of the sour south-east elevations. Rectangula At least late C18th. Has appearan up segmental arch openings.	th-west elevatior Ir window on sour	n. It has dentilated eaves th-east elevation with de	cornices on north-west and
Age, Authenticity and Rarity			
Unusual late C18th outbuilding, a Belbroughton. It could have been Brook House and the Malt House v	part of the mill	complex that sat by the I	
Architectural Interest			
Good degree of architectural qua	lity for a modest	outbuilding.	
Historic Interest			
Part of the mill which was located	d adjacent to the	watercourse on Drayton	Road.
Townscape/Villagescape/Landsca	po Interest		
The structure is a dominant featu prominence atop the nearby hill.	•	pe when walking along D	rayton Road due to its
The Old Chapel			
Forge Lane	DY9 0DT	Belbroughton	BDC ID BEL006
Description / Summary			
Former Primitive Methodist chape the east. Now in commercial use. with rounded brick arches and the central timber door with a simple the HER suggests dates the building	Each of the orig ick glazing bars, s stone surround a	inal elevations comprise sat on stone cills. The pr and timber roof. There is	two large double height windows incipal elevation features a a defaced stone plaque which
Age, Authenticity and Rarity			
Rare surviving example of Primiti	ve Methodist chu	rch within the parish.	
Architectural Interest			

#### Historic Interest

The building displays a strong aspect of the area's religious history - Primitive Methodism was a major movement in England from c.1810 until the Methodist Union in 1932. It is also an example of the kind of religious nonconformity often associated with manufacturing areas.

		Α	vgenda Item 12a
The Talbot			
Hartle Lane	DY9 9TG	Belbroughton	BDC ID BEL007
Description / Summary			
-	• • •		ern hipped porch located at Evidence of internal timber
Age, Authenticity and Ra	rity		
The building remains larg C17th/18th public house		condition with few alterat	ions. It is a good example of a
Architectural Interest			
Historic Interest			
Noted on the 1840 Tithe	map and the 1883 OS map	o as 'Talbot Hotel'. It is a l	ong surviving public house.
Townscape/Villagescape	/Landscape Interest		
Sits on a prominent road west.	intersection within Belbro	bughton with approaching	views from the east, south and
44			
High Street	DY9 9SU	Belbroughton	BDC ID BEL008

#### Description / Summary

A two storey building of brick construction with clay hipped roof, sat on a blue engineering brick plinth. It is noted as being a police station on the 1902 Second Edition OS map, but now in residential use. Principal elevation fronting onto the High Street is symmetrical, comprising a central timber door with painted stone surround and prominent key stone. To either side of the door is a modern window in original openings, with painted stone shouldered lintels and central key stones and painted stone cills. Windows are repeated to the first floor with cambered brick arches. Building also has original retaining wall.

#### Age, Authenticity and Rarity

Aside from the modern Upvc casement windows, the building is largely authentic to its construction, with original features and planform remaining. The building is a rare example of a municipal building from the 19th century within the village.

#### Architectural Interest

Historic Interest

The building, as a former police station, displays an important aspect of the area's social and political history.

		A	Agenda Item 12a
Ye Old Horse Shoe Inn		1	
High Street	DY9 9ST	Belbroughton	BDC ID BEL009
Description / Summary			
-		• • •	e, shop, house and garden. Tile . Chimney stacks have string
Age, Authenticity and Rari	ity		
			ouse and garden. Few alterations ed on the original OS maps.
Architectural Interest			
Historic Interest			
A surviving example of a C	18th public house. Prov	ides an insight into the so	cial history of the area.
Townscape/Villagescape/I A visible landmark located	•		
4-10			
High Street	DY9 9SY	Belbroughton	BDC ID BEL010
Description / Summary			
A row of modest C19th dw openings survive, although	-	•	roofs. The original window
Age, Authenticity and Rari	ity		
Modest C19th dwellings or at this time.	iginally constructed for	scythe-making workers, a	major industry in Belbroughton
Architectural Interest			
Slate gable roof with chim	ings and stone cills. The	through-passage has a se	rick cornice at eaves. Windows mi-circular arch. Early C19th sent on 1840 Tithe map.
Historic Interest			
Historically home to the so of Belbroughton	cythe workers at the loc	al mill. A surviving remna	nt of the scythe-making industry
Townscape/Villagescape/I	_andscape Interest		

Former Nash Works			Agenda hem 12a
Forge Lane	DY9 9TD	Belbroughton	BDC ID BEL011
Description / Summary			

Agonda Itom 12a

Medium sized brick building in English Garden Wall bond with dentilation at eaves. Large bay window on ground floor, modern with Upvc windows. Large window on 1st floor that appears to be an infilled loading bay door.

Age, Authenticity and Rarity

Evident on 1840 Tithe map as Waldron scythe mill and associated buildings and 1890 OS maps as Nash Works. Largely demolished with one surviving building. The site has largely been turned into a residential development.

Architectural Interest

Historic Interest

The last surviving remnant of the Nash Works. Scythe works had been established on this site as early as 1774 by Thomas Aston Waldron and had been a common industry in Belbroughton. Bought in 1874 by Isaac Nash the manufactory would then be known as the Nash Works and was the main source of employment within Belbroughton.

Dordale Cottage					
Dordale Road	DY9 OBA		BDC ID BEL12		
Description / Summary					
C17th dwelling - single storey with a chimney stack between two gables.			construction with large central brick		
Age, Authenticity and Rarity					
The building largely dates to the C17 thought to be older, making this a ra					
Architectural Interest					
The building is a rare example of tim	nber-framing of	this date.			
Historic Interest					
The building is visible on the Tithe maps and 1880s OS maps, although it clearly predates both.					
Townscape/Villagescape/Landscape	Interest				
The building is clearly visible from D	ordale Road				

Dordale Barn			<ul> <li>Agenda Item 12a</li> </ul>
Dordale Road	DY9 0BA		BDC ID BEL13
Description / Summary			
nogging construction. A simple	e rectangular planforr	n with tie-beams	with attic and timber-frame and brick and studs exposed on end gables. Roof side elevation for the entrance.
Age, Authenticity and Rarity			
-	give the building chara		ne timber-framed elements of the good example of an earlier timber-
Architectural Interest			
The building is a good examp	le of timber-framing d	ating from the C1	7th.
Historic Interest			
Once a farm buidling now cor to the north. The barn illustra			associated with Dordale Farm directly
Townscape/Villagescape/Lan The building is visible from D the character of the area.	•	chitectural and hi	storic quality contribute positively to
Broomhill Farm			
Dordale Road	DY9 0AZ		BDC ID BEL14
Description / Summary			
<b>.</b>		•	ncrete tiled roof. Ventilation holes to brick beneath pitched concrete tiled
Age, Authenticity and Rarity			
C19th threshing barn with att	ached farm buildings.	Evident on 1880s	OS maps.
Architectural Interest			
Good venacular architectural	design.		
Historic Interest			
A good example of a surviving	g threshing barn which	has not been con	verted to residential use.
Townscape/Villagescape/Lan	dscape Interest		

			Agenda Item 12a
33			
Brook Road	B61 9JZ	Fairfield	BDC ID BEL15
Description / Summary			
	•		e eaves. Heavily rendered exterior. ge. Former nailers cottage.
Age, Authenticity and Rar	ity		
Mid-C19th nailers cottage	. Evident on First edition	1883 OS map	
Architectural Interest Historic Interest			
Former nailers cottage lir	ked with the historic nai	ling industry of Belbro	oughton and Bromsgrove
Townscape/Villagescape/	Landscape Interest		

			25 & 27
BDC ID BEL16	Fairfield	B61 9JZ	Brook Road
			Description / Summary
n the 1840 Tithe map. Now	a house, garden and s with converted roof sp	ng is also present a nally single storey	Mid-late C19th with C20th ex 1901 OS map, although a bui converted to two. Possibly of cornice. Chimney stacks have
			Age, Authenticity and Rarity
	on the 1901 OS map.	nsions clearly show	Mid-late C19th with C20th ex
	i on the 1901 OS map.	nsions clearly show	Mid-late C19th with C20th ex

Architectural Interest

Historic Interest

Former nailers cottage linked with the historic nailing industry of Belbroughton and Bromsgrove

#### Mearse Lane

DY9 9YE

Agenda Item 12a

#### Description / Summary

A range of farm buildings constructed around a loose courtyard fronting to the roadside. Evident on the 1830 Ordnance Survey map but most likely pre-date this, and remain in the same planform. Main barn to the roadside has been heavily altered with steel frame to remains of brick wall, with smaller barns gable-end facing on to the road, both most likley of late C18th to early C19th date. Main range, forming the western and rear elements of the loose courtyard: western range has main barn with waney-edged oak boarding to side elevations with two large doors to the western elevation and with a tiled roof. Single bay to the gable elevation of C17th timber-framed construction with king-post truss visible with brick nogging - possibly earlier element. Northern range of single storey with central carriage arch all constructed in brick - possibly stables. Farmhouse dates to 1960s/ 1970s and is of no interest.

#### Age, Authenticity and Rarity

A historic farmstead of unconverted farm buildings includes a timber-framed C17th century barn with king post truss visible on the northern gable, and early C19th brick barns.

#### Architectural Interest

#### Historic Interest

A extant farmstead with unconverted buildings still used for agriculture. Timber-framing is still evident. Modern alterations have been made along separate range running along the road with C19th wall with C20th buttresses

#### Townscape/Villagescape/Landscape Interest

Barn at Money Lane Farm					
Money Lane	B61 0QY	BDC ID BEL18			

#### Description / Summary

A threshing barn with a segmental arch and honeycomb brickwork for ventilation and dentilled eaves. Large opening partially blocked. Clay tile roof. Later C19th extension to side with segmental arched doorway with stable door. Both main building and side wing have been re-roofed in plain red clay tiels.

#### Age, Authenticity and Rarity

Buildings present on 1839 Tithe map as a complete farm. Buildings occupy the same footprint and form as that on historic maps with little evidence to suggest significant alterations.

#### Architectural Interest

#### Historic Interest

A largley intact farmstead that has remained unconverted. The form and historic nature of the site is largely still legible.

		Ager	nda Item 12a
Outbuilding at Money Lane Farm		7,901	
Money Lane	B61 0QY		BDC ID BEL19
Description / Summary			
C19th outbuilding at Money Lane Sch eaves at the gable. Square window o plain clay tiles.			
Age, Authenticity and Rarity			
Building is present on 1893 OS but no	ot on earlier Tith	e maps.	
Architectural Interest			
Historic Interest			
Part of a largley intact C19th farmst historic nature of the site is largely s		ained unconverted to residenti	al use. The form and
Townscape/Villagescape/Landscape	Interest		
Money Lane Farmhouse			
Money Lane	B61 0QY		BDC ID BEL20
Description / Summary	DOT OQT		
Early C19th brick farmhouse with tile bands. Dentilated eaves cornice. Seg the farm buildings, gable end to the	gmental arched w		-
Age, Authenticity and Rarity			
Building is present on 1839 Tithe ma	p. Now in use as	an educational farm as part of	Chapmans Hill Farm.
Architectural Interest			
Historic Interest			
Part of a largley intact early C19th residential use. The form and histori		•	ed unconverted to
Townscape/Villagescape/Landscape	Interest		

The Swan Inn

Stourbridge Road

B61 9NG

BDC ID BEL21

Agenda Item 12a

Description / Summary

A two-storey public house of painted brick construction on a stone plinth. The pub is comprised of three adjoining buildings which decrease in height from south to north. The principal elevation which fronts the B4091 has a squared bay window to either side of the door at the ground floor, two of which are in the principal building and flank a central timber door which has a moulded timber surround and blocked fanlight. To the first floor of the principal building there are 2 modern, timber casement windows in what appear to be the original openings. There is a dentilated brick course to the eaves and to the gables. The second range, most likely originally a barn, has two further squared bay windows at ground floor with dentilled eaves. The final range sitting over a single storey has no window openings.

Age, Authenticity and Rarity

The building remains largely intact and is is good condition. It is a good example of a mid-C19th public house within the district.

Architectural Interest

Historic Interest

The building is present on the Tithe map as an 'Inn' and has remained in the same use throughout its life.

# Townscape/Villagescape/Landscape Interest

The building is in a prominent location at the junction of Swan Lane and the B4091 Stoubridge Road.

Church of St Mark				
Stourbridge Road	B61 9LZ	BDC ID BEL22		

# Description / Summary

Church, built in 1853-4 by Benjamin Ferrey. Opened in 1857. Snecked sandstone, with pattered tiled roof. Nave and chancel in one, with south porch and west bell cote. Below the latter, five shafted lancets, the central one wider and blind. Otherwise the nave has plate tracery, the chancel lancets, the east end three stepped below a large rose. Inside each lancet pair is linked by an arcade with central shaft well detached from the wall. Tall arch-braced roof. Most furnishings survive, notably the sexfoil-shaped font and polygonal stone pulpit. The later re-set adjoining a low stone wall (meant to carry a wrought iron screen) by Webb and Grey, 1938. Communion rails c. 1916. Stained glass in east window 1949, by F.M Baker.

#### Age, Authenticity and Rarity

Prominent church along the Fairfield main road. Built in 1854 and has remained in good condition.

#### Architectural Interest

Built by Benjamin Ferrey. A very good example of victorian church building in the medieval styles with early english lancet windows and plate tracery.

#### Historic Interest

Associated with area's religious history and and victorian church building at the time.

Townscape/Villagescape/Landscape Interest

Placed prominently along Stourbridge Road. A signifiance building within the village at a central location

147		
War	Memorial	

Stourbridge Road

B61 9LZ

BDC ID BEL23

Agenda Item 12a

#### Description / Summary

A WW1 stone memorial Latin cross with 3 octagonal steps and octagonal plinth and shaft. The memorial was designed by the Bromsgrove Guild and was unveiled by General Sir Percy Radcliffe. The inscription reads: "To the Glory of God and in Memory of the Men of Fairfield who gave their lives for God, King and Country in the Great War 1914 - 1919 and Lest We Forget".

# Age, Authenticity and Rarity

The memorial is a good, complete example of a WW1 war memorial desinged by the Bromsgrove Guild.

#### Architectural Interest

The memorial was designed by the Bromsgrove Guild. The Bromsgrove Guild was founded by sculpter Walter Guilbert. Their most well known commissions were the gates of Buckingham Palace and the Liverbirds in Liverpool.

#### Historic Interest

The memorial is a symbol of collective memory associated with the memorial of World War 1.

# Townscape/Villagescape/Landscape Interest

Located in a prominent position on the main road by the village hall.

Loop-holed walls			
Stourbridge Road	B61 9LZ	BDC ID	BEL24

#### Description / Summary

Two red brick walls with loopholes from WWII. Walls are constructed in red brick with blue brick copings, with walls most likely dating to the mid-C19th with loop-holes formed by removed bricks. Located on the southern and northern side of the Brook Road and Stourbridge Road juction.

#### Age, Authenticity and Rarity

The loopholed walls are both locally and nationally rare examples of Home Front fortification from World War Two.

#### Architectural Interest

The defensive features of the walls are architecturally rare in both Bromsgrove and nationally and are a good example of loopholes that are still fully intact and unaltered.

#### Historic Interest

The walls are a reminder of the Home Guard fortifications that the country went through during World War Two.

#### Townscape/Villagescape/Landscape Interest

The walls are located on a prominent junction within the settlement.

Agenda	Itom	122
лусниа	пенн	120

Fairfield	First	Primary	School
-----------	-------	---------	--------

Stourbridge Road

BDC ID BEL25

Description / Summary

Late C19th primary school. School hidden behind church. Red brick with tiled and gabled roof. Segmental arch windows with blue brick openings.

Age, Authenticity and Rarity

Building present on 1882 OS map with prominent Victorian architectural styles. Similar to Belbroughton Primary School constructed around a similar time.

#### Architectural Interest

Similar in appearance to Belbroughton Primary School. While not designed by J. A. Chatwin, it is possibly inspired by his design for Belbroughton. Front elevation shows a high degree of architectural merit.

Historic Interest

The school is illustrative of an important aspect of both local and social history

B61 9LZ

Townscape/Villagescape/Landscape Interest

Wildmoor Primitive Methodist Chapel				
Top Road	B61 ORD		BDC ID	BEL26

# Description / Summary

A former Jubilee Primitive Methodist chapel of red brick construction designed by Mr. Ewan Harper of Barnt Green and Birmingham and built by Mr Baylis of Belbroughton. The principal elevation fronting Top Road comprises a central timber door with a stained glass window directly above to the first floor. Stained glass depicts a shepherd and sheep with the statement "In Memory of Mr and Mrs O'Lees". Above this window is a carved stone which reads "Jubliee Methodist Chapel" with Jubilee arising from the Jubilee of the Primitive Methodist Missionary Society. There is a decorative, stepped brick course to the eaves and a small lean-to to the north.

#### Age, Authenticity and Rarity

The building is rare surviving example of a Primitive Methodist church within the parish and remains in its original planform with little to no alterations.

#### Architectural Interest

The building was designed by the prominent Birmingham architect Mr. Ewan Harper.

Historic Interest

The building displays a strong aspect of the area's religious history - Primitive Methodism was a major movement in England from c.1810 until the Methodist Union in 1932. It is also an example of the kind of religious non-conformity often associated with manufacturing areas.

The Wildmoor Oak PH

Top Road

B61 ORB

BDC ID BEL27

Agenda Item 12a

Description / Summary

Listed on OS maps as Royal Oak PH dating from at least 1883 although the building appears to be present on the 1839 Tithe map as a house and garden. Original range on north side running east to west. East gable is higher and a much steeper pitch. Possibly the original building with the lower gable as an extension. Three chimney stacks. One of each gable end and a third central through the roofline. Slate tile roof. Multiple modern extensions to the rear.

# Age, Authenticity and Rarity

Evident on the 1883 OS maps as Royal Oak PH, it has retained the original range running east to west and its use as a public house. Modern extensions to the south have impacted upon its completeness and significance.

Architectural Interest

Historic Interest

A public house that has remained in use for the previous 150+ years. A isolated building indicating the rural history of the area and the social history,

# Townscape/Villagescape/Landscape Interest

Prominent position at the bottom of Top Road and as a social landmark that has existed within the landscape for over 150 years.

Wildmoor Mill Farm		
Mill Lane	B61 0BX	BDC ID BEL28

# Description / Summary

A three-storey mill building of rendered brick construction, recorded on the 1839 Tithe map as 'Wildmoor Corn Mill' with mill house, stable and garden. It has a clay tiled roof with painted brick work and a dentilated course to the eaves. There are modern windows throughout the building in what appear to be the original openings with those to the ground and first floor having segmental arches. There is a central window to the second floor under a semi-circular arch. Between the first and second floor is a clock. Adjoining the building to the south is a single storey range which is visible from from the Tithe map onwards, though is likely to be a later addition.

# Age, Authenticity and Rarity

The building represents a good example of a relatively unaltered late eighteenth century corn mill, in terms of legibility and plan form.

# Architectural Interest

The building is a surviving example of a corn mill that is still architecturally recognisable as its former use.

Historic Interest

The building holds evidence for its former industrial use as a corn mill and is recognisable for its association with the growth of mill industries in the area.

Townscape/Villagescape/Landscape Interest

The building is located on 'Mill Lane' which it can be assumed was named after Wildmoor Corn Mill.

Former	Primitive	Methodist	Chapel
--------	-----------	-----------	--------

Chapel Lane

DY9 9XJ

BDC ID BEL29

Agenda Item 12a

Description / Summary

A former Primitive Methodist chapel of red brick construction with blue engineering brick diapering, built in 1873. The principal elevation fronting Chapel Lane has a central, projecting porch with a modern window rather than a door with a semi-circular arched head and a blue brick cill. There are semi circular arched window openings with blue brick detailing above on the front and side elevations, with replacement windows. There is a dentilated brick course to the gable and a trefoil shaped ventilator opening in a stone rectangle in the gable apex. Now converted to residential use.

# Age, Authenticity and Rarity

The building is good surviving example of a Primitive Methodist chapel within the parish. Its original plan form is legible, despite additions to the side and rear.

Architectural Interest

Historic Interest

The building displays a strong aspect of the area's religious history - Primitive Methodism was a major movement in England from c.1810 until the Methodist Union in 1932. It is also an example of the kind of religious non-conformity often associated with manufacturing areas.

# Townscape/Villagescape/Landscape Interest

The building is located on 'Chapel Lane' which it can be assumed was named after the Methodist chapel, in a prominent position.

The Ram House			
Hartle Lane	DY9 9TN	BDC ID	BEL30

# Description / Summary

A red brick building described on the Tithe map of 1840 as Mill, Piggery and Stables. The building is present on the 1st edition 1880s OS map as part of Bell End Mill and described as a Hydraulic Ram from the 2nd edition 1901 map. The principal elevation fronting Hartle Lane has a central, modern timber door in an original opening under a segmental arch. This is flanked by two modern windows which are also in original openings under segmental arches with blue engineering brick cills. The gable end to the west comprises a large, 8-paned modern window which sits under a large timber lintel and segmental brick arch.

#### Age, Authenticity and Rarity

The building is a surving example of a hydraulic ram house that remains in good condition and is associated with the milling industry within the parish.

#### Architectural Interest

The building is a surviving example of a hydraulic ram house that is still architecturally recognisable as its former use.

Historic Interest

The building is evidence of the areas former industrial life which is associated with Bell End Mill.

East Lodge

Hartle Lane

DY9 9UL

BDC ID BEL31

Agenda Item 12a

Description / Summary

A two-storey building of red brick construction with decorative blue engineering brick diapering. Decorative tiled roof with bands of fish-scale tiles. Multi-gabled roof to the northern elevation with a single brick chimney stack to the northern gable end. The principal east elevation has a large, steep gable which comprises a central bay window (now with Upvc) to the ground floor and a modern Upvc window to the first floor in the original opening with a shouldered stone lintel the details of which are repeated throughout the building. The lodge is associated with Bell Hall and was probably built during the rebuild of the Hall c.1847 (it not being present on the 1840 Tithe map). The retaining wall was rebuilt between 2010 and 2018 but the original design in blue brick with red brick detailing with stone copings was replicated.

Age, Authenticity and Rarity

It retains its Victorian Gothic character and legibility as a lodge house.

Architectural Interest

Possibly designed by Edward Smith of Oldwinsford in conjuction with Bell Hall, now listed Grade II, in a Victorian Gothic style.

Historic Interest

The lodge was built in conjuction with Bell Hall for Charles Noel who was the High Sheriff of Worcestershire. The existence of a pair of lodges to this property (see West Lodge) indicates its high status.

Townscape/Villagescape/Landscape Interest

The building is in a prominent position on Hartle Lane.

West Lodge		
Harlte Lane	DY9 9TP	BDC ID BEL32

Description / Summary

A two-storey building with modern cream render on north and east elevations with tile hanging on the side wing and west elevation. Main body of building is in half-cruciform plan with steep gables of clay tile with three rooflights on the north elevation. Extended to the west with a catslide roof to the north and tile hanging to the west in a restrained Arts & crafts style, although possibly constructed in the 1950s.

Age, Authenticity and Rarity

It retains some of its original character, and legibility as the other (most likely secondary) lodge to Bell Hall.

Architectural Interest

Historic Interest

The lodge was built to service Bell Hall, probably during the rebuilding c.1847. Although significantly altered and extended in the twentieth century it is still legible as a lodge to Bell Hall and the existence of a pair of lodges to this property (see East Lodge) indicates its high status.

Townscape/Villagescape/Landscape Interest

The building is in a prominent position on Hartle Lane.

22

# Agenda Item 12a

Hartle Lane

DY9 9TJ

BDC ID BEL33

# **Description / Summary**

A two-storey white painted brick building to the east with a single storey timber-framed element to the west with white brick infill. Tile gable roof with tile gable dormers facing Hartle Lane. Windows have segmental arch openings. Large chimney stacks with string course and cornice. Single storey extension to the east (left) just below timber beam. C20th porch on north elevation.

# Age, Authenticity and Rarity

The timber-framing on the single storey element to the west (right) shows evidence of age and is considerd to date from the C17th. Although remodelling has taken place, evidence of the original fabric is visible to the street elevation, and extensions have allowed the original planform of the dwelling to be understood. A rare example of a timber-framed house in Belbroughton.

# Architectural Interest

A good example of a C17th building developed overtime. Showing clearly later additions and alterations such as dormers, porch and painted exterior.

Historic Interest

Townscape/Villagescape/Landscape Interest

Brookfield Farm				
Hackman's Gate Lane	DY9 0DL	BDC ID BEL34		

Hackman's Gate Lane

**Description / Summary** 

Two-storey brick farmhouse with incised render on gable ends. Two large chimney stacks, one on gable end and another on rear elevation. Stone lintels above windows and doorway with front elevation dominated by central projecting gable. Enclosed U-plan farmbuildings to the rear of the farmhouse with entrance through a large basket arch in the south side of the building. Built largely of red brick with a clay tile roof. Opposite building features door openings with segmental arches. A threshing barn is located in the mid-section of the plan. Late C19th with honeycomb brickwork for ventilation and diamond pattern ventilation in gable eaves, visable from the roadside.

# Age, Authenticity and Rarity

An intact mid- to late C19th farmstead with farmhouse retaining an enclosed courtyard plan. Evident on 1882 1st edition OS maps of Belbroughton. Less than 50% loss of traditional building

# Architectural Interest

A good example of a mid- to late C19th farmhouse and farmstead in an enclosed U-plan form.

# Historic Interest

Building is visible on the 1882 1st Edition OS maps

# Townscape/Villagescape/Landscape Interest

The building is one of few along Hackman's Gate Lane and sits prominently within the landscape

Coalyard	Farm

Heath End Road

DY9 9XH

BDC ID BEL35

Agenda Item 12a

# Description / Summary

C17th timber-framed house with red brick infill and a tiled roof. One storey with an attic, three bays wide, with simple door assymetrically placed in centre. Single casement window to the left and right and assymetrical gable window. To the right single storey one bay extension. To the left there exists an C18th barn.

Age, Authenticity and Rarity

Dated to C17th with timber-framing and red brick infill. Evident on 1882 1st edition OS maps: house and barn are also recorded on the 1838 Belbroughton tithe. There has been a partial loss of traditional buildings.

# Architectural Interest

Linear plan farmbuilding with farmhouse attached and is a rare occurance within Bromsgrove District and Worcestershire as a whole. The timber-framing construction indicates the historic architectural practices for construction and design.

# Historic Interest

The building is an example of Belbroughtons rural history and agricultural practices.

# Townscape/Villagescape/Landscape Interest

Hill Cottage					
Hockley Brook Lane	DY9 0AD	BDC ID BEL36			

Description / Summary

L-Plan C19th brick cottage, painted white. Chimney stacks on both north and south gable ends. Dentilated cornices with segmented arches above windows. Timber porch with brick foundation. Clay tile roof. Has received little visible alterations to the front elevation compared with outline in 1884 OS map.

#### Age, Authenticity and Rarity

Dated to the mid-C19th. Evidence on the 1884 OS map, linked with brickworks and clay pit to the rear of the property.

Architectural Interest

Modest vernacular architecture, constructed in local materials.

#### Historic Interest

Visible on 1884 1st Edition OS map and likely connected with historic brickworks and clay pit in the neighbouring field.

Hill	Farmhouse
mu	1 al li

Hockley Brook Lane

DY9 0AA

BDC ID BEL37

Agenda Item 12a

Description / Summary

Has large stone chimney at rear of building topped with large brick stacks possibly star-shaped. Heavily rendered house exterior. Possibly C16th timber-frame partially rebuilt in brick and extended in C19th.Building present on 1840 Tithe map.

Age, Authenticity and Rarity

Dated to the C16th with timber-framing. Extended in brick and heavily rendered. Linked with the farmbuildings opposite and evident as Hill Farm on 1840 Tithe map.

Architectural Interest

Historic Interest

A partially complete farmstead with converted buildings retaining much of their form. Set within the historic context of the agricultural history of the area.

Townscape/Villagescape/Landscape Interest

The Milking Parlour, Hill Farm							
DY9 0AA		BDC ID BEL38					
U-plan farmstead with threshing barn, granary, hayloft and cart shed, all of which have been converted to residential use. Cart shed has been significantly altered and illegible.							
Possibly dated to C17th but with C19th extensive rebuilding. Present on 1840 Tithe map. Buildings have been converted to residential buildings but retain much of their character and significance.							
Architectural Interest							
	n, granary, haylof significantly altere Oth extensive rebu	n, granary, hayloft and cart shed, all of which significantly altered and illegible. Oth extensive rebuilding. Present on 1840 Tithe					

Basket arch with diamond-shaped brick piercing. U-shaped courtyard with detached farmhouse opposite. South cart shed has been altered significantly through residential conversion but main threshing barn preserves the character and significance of the farm.

Historic Interest

A partially complete farmstead with converted buildings retaining much of their form. Set within the historic context of the agricultural history of the area.

The Furlongs

Holy Cross Lane

DY9 9SJ

BDC ID BEL39

Agenda Item 12a

Description / Summary

Dating to the mid- to late C19th. Red brick construction with tiled gable roof with chimney through ridge. Dormer windows. Segmental head windows with shaped shoulders on second floor. Lintelstring band. Pointed stone arch entranceway. Rear courtyard retains much of its original form.

# Age, Authenticity and Rarity

Mid- to late C19th. Present on 1st edition 1883 OS map and has retained its planform. Many original features remain such as the pointed arch entrance and the fenestrations. A mixture of modern and origninal window joinery. Unsympathetic modern extensions to the east and west of the building.

# Architectural Interest

Good level of design and craftmanship present within the original building to create an impressive, complete Victorian country farmhouse.

Historic Interest

Townscape/Villagescape/Landscape Interest

Gorse Farm House				
Gorse Green Lane	DY9 9UH	В	DC ID	BEL40

Description / Summary

Gorse Farm, Belbroughton. Partially extant early to mid-C19th farmstead with converted buildings. Regular courtyard with multiple yards. The farmhouse is detached with gable on to the yard. There has been some loss of traditional buildings.

#### Age, Authenticity and Rarity

Early to mid-C19th farmhouse and farmstead. Present on 1840 Tithe map. The farmhouse has retained much of its form with little alterations, although the farmstead has suffered from partial loss of farm buildings; surviving farm buildings have been converted to residential dwellings.

Architectural Interest

Good level of architectural design evident in the farmhouse. High level of craftsmanship and design present. Looks to have maintained original sash windows.

Historic Interest

Evident on 1840 Tithe map with few alterations made to its built form. A good example of a C19th farmstead, illustrating the agricultural working methods of the time.

Galtons Mill

Galton Lane

DY9 9TS

BDC ID BEL41

Agenda Item 12a

# Description / Summary

Historic C18th mill (now converted) of red brick construction with modern windows in original openings under segmental brick arches. There is a large, modern brick extension to the west and rear of the building. The HER suggests that the building was originally referred to as Savage's Mill and was used for grinding corn. By 1751 it was ownership was tranferred to Farmer and Galton and the mill was used for grinding gun barrels. By 1846 Isaac Nash rented the mill and it became a scythe factory. In 1870, the building was used as a grinding mill only and then closed in 1940. Grade II Listed Water Wheel on site.

#### Age, Authenticity and Rarity

The building is considered to date from the C18th, although a mill has been present here since the C16th making it is a rare surviving example of an historic water mill.

Architectural Interest

Historic Interest

The building has associations with Farmer and Galton and Isaac Nash, all of whom were important industrial figures in the West Midlands.

# Townscape/Villagescape/Landscape Interest

The building historically used as a mill for grinding corn, and residing in much of its original plan form and lcation, is a positive example of local history and positively contributes to the character and appaearance of the landscape and area.

# Brookhouse Farm

Sandy Lane	B61 0QW	BDC ID	BEL42

Description / Summary

Early C19th. Slate gable roof with chimney stacks in each end gable. First floor windows have rusticated arches with a central keystone. Possible sash windows. Plain eaves cornice.

# Age, Authenticity and Rarity

C19th farmhouse. Appears on 1st edition OS map with few alterations evident in the footprint since the C19th.

# Architectural Interest

A good example of craftmanship and high quality design. Survives relatively unaltered.

Historic Interest

The Hayloft, Hill Farm Barns Agenda Item 12a					
Hockley Brook Lane	DY9 0AA	Belbroughton	BDC ID BEL43		
Description / Summary					
South-eastern range of farm granary, hayloft and cart she significantly altered and ille	ed, all of which have b		farmstead with threshing barn, tial use. Cart shed has been		
Age, Authenticity and Rarity	,				
Architectural Interest					
Historic Interest					
A partially complete farmste	ead with converted bu	ildings retaining much of t	heir form. Set within the		

historic context of the agricultural history of the area.

Townscape/Villagescape/Landscape Interest

# Beoley

Rosecroft			
Alcester Road	B48 7HX	Beoley	BDC ID BEO001

Description / Summary

A small C19th century cottage constructed in red brick raised from a T-planform with late twentieth century extension to the side. Brick beneath a shallow pitched roof. Original vernacular casement windows to front elevation. HER suggest it was a nail-makers cottage, however it lacks the distinctive single-storey workshop projection. It could have been two back to backs.

Age, Authenticity and Rarity

A small mid- to late C19th workers cottage or possibly pair of cottages, clearly on the 1st Edition 1884 OS map, where it appears to be two, back-to-back cottages. It is unaltered save for being extended to the side, although would now appear to be one dwelling.

Architectural Interest

Surviving example of a modest mid to late C19th brick dwelling.

Historic Interest

The HER refers to it being a nailmakers cottage, although the form is slightly different to that seen in other parts of the district. It's also an unusual location. However it is a rare survival of an unaltered workers cottage or pair of cottages.

Townscape/Villagescape/Landscape Interest

Stands out being located close to the road in an area which is architecturally undistinguished.

Arrowdale & Holt End Farm			Agenda Item 12a
Beoley Lane	B98 9AN	Beoley	BDC ID BEO003
Description / Summary			
C16th century origins, timber-frame Farm, now converted to two dwelli Post Office until 1919. Two parallel Weather square timber-framing wit	ngs: Arrowdale ranges with ga h brick infill an positioned side	and Holt End Farm. ble ends to road. W d plain tiled roof. T on to the yard. The	estern range slightly set back. wo storeys with 3 brick chimneys. building was formerly Grade III listed
Age, Authenticity and Rarity			
C16th origins, with 20th century ad banels.	ditions and alte	erations. Timber-fra	ming with largely modern brick infill
Architectural Interest Good surviving example of a rural v time.	ernacular timb	er-framed building,	illustrating the craftsmanship of the
listoric Interest			
llustrates the agricultural history o	f Holt End and	was the home of Be	oley's first post office until 1919.
Fownscape/Villagescape/Landscape	e Interest		
Central location within the village of neighbouring former agricultural bu	of Holt End and	-	
Beoley Village Hall			
Beoley Lane	B98 9AN	Beoley	BDC ID BEO004
Description / Summary			
1905 by WF Edwards. Built as a Rea roof, extended in 1933, 1959 and 1	988. Requisition	ned in November 19	

#### Age, Authenticity and Rarity

A rare example of an Andrew Carnegie library within the district. The building however, has been extended and altered a number of times.

Guard. Roll of honour wall with 66 names from WWI. Now used as Beoley village hall.

#### Architectural Interest

A modest, simple structure designed in a sub Arts & Crafts style.

Historic Interest

Historic interest as a Carnegie-funded library and use of the building during WWI as a first aid point and Platoon Headquarters. Roll of honour attached to building.

# Townscape/Villagescape/Landscape Interest

Building of local social importance due to its use as a public building. It is a landmark at the western entry point to the village.

Beoley First School & Woodla	and House Day		Agenda Item 12a
Beoley Lane	B98 9AN	Beoley	BDC ID BEO005
Description / Summary			
a plain clay tile roof. School	now extended to the al gate piers remain.	east. Former Headn Modern windows and	lush blue brick string courses, beneath nasters House, now a day nursery, d modern extension to east. Building
Age, Authenticity and Rarity			
		•	ls were constructed following the 1870 extensions the original building is still
Architectural Interest			
John Cotton was a locally im one of his schools with many	-	he C19th based in B	romsgrove. This is a good example of
Historic Interest			
A post-1870 Education Act Be	oard School, illustratin	ng an important era	in educational and social history.
Townscape/Villagescape/La	ndscape Interest		
	•	as a public building.	Landmark building at entrance to
Madeley Green			
Billesley Lane	B48 7HE	Beoley	BDC ID BEO006
Description / Summary			
single storey additions. Origi	inal timber-frame eler	ment has 2 plain brid	th brick, with later two-storey and ck chimneys to gable ends. Red clay 761 engraved into internal beam.

#### Age, Authenticity and Rarity

Late C17th and visible on the 1834 Tithe Map. Rare survival of unlisted building of this age. Building has been extended over time.

Extant internal features include timber-framing and inglenook fireplace. 1855 Billings Directory of Worcestershire list resident as a farmer. Building shown on 1834 Tithe Map. Formerly Grade III listed.

#### Architectural Interest

Good surviving example of timber-framed building, with internal features, albeit with later additions, illustrating the craftsmanship of the time.

#### Historic Interest

A good example of what was originally a modest agricultural dwelling dating from the C17th. It provides evidence of the living conditions from this period as well as the nature of many modest farmsteads from the C17th and well into the C19th.

#### Townscape/Villagescape/Landscape Interest

The property is set back from the road behind extensive hedges and so has little street presence. It does however illustrate the isolated nature of many of these small, early farmsteads.

			Agenda Item 12a
Billesley Farm & Billesley Farm Cottage			
Billesley Lane	B48 7HF	Beoley	BDC ID BEO007

#### Description / Summary

Farmhouse including adjacent detached cottage, originally an outbuilding, and adjacent unconverted Lshaped barn. The farmhouse has a T-shaped plan and is single storey with attic to the east/west range and two-storey to the north/south range. Timber-framed with infilled brick panels to west elevation. East/west range and gable end to north/south range constructed of brick, now rendered. Clay tile roof with gabled dormer windows. Brick, now rendered construction with clay tile roof. Later lean-to single storey element to principal gable. Upvc windows. Main chimney stack has three star-shaped shafts; later rectangular chimney to rear. Brick built detached barn with clay tiles located to west of farmhouse. Shown on 1843 Tithe map.

Age, Authenticity and Rarity

Late C17th and visible on the 1834 Tithe Map. Rare survival of unlisted building of this age. Building has been extended over time.

#### Architectural Interest

Good surviving example of timber-framed building, with internal features, albeit with later additions, illustrating the craftsmanship of the time.

#### Historic Interest

The small farmstead has some architectural interest, but, in their form, configuration, interrelationship and character, the buildings also offer important evidential value, which allows an understanding not only of the form and function of historic farm complexes, but also evidential value for the character and history of the parish, and its isolated hamlets.

#### Townscape/Villagescape/Landscape Interest

Located close to the road and therefore a prominent feature in the rural streetscene. Illustrates the isolated nature of the areas early farmsteads.

Longfield			
Bleachfield Lane	B98 9AX	Beoley	BDC ID BEO008

Description / Summary

C17th detached cottage. Timber-frame with painted brick infill panels. Painted brick C20th cross-gabled extension to south and C20th single storey extension with catslide roof to east (rear) with dentiled eaves with clay tile roof. Modern lean-to porch to front elevation. Modern casement windows. Shown on 1834 Tithe Map. Located within the Beoley Conservation Area.

#### Age, Authenticity and Rarity

Building dates to C17th and visible on the 1834 Tithe Map. Building has been extended over time, but the original structure is clearly legible.

Architectural Interest

Good surviving example of timber-framed building illustrating the craftsmanship of the time.

Historic Interest

Illustrates the early development of the settlement at Holt End, and the history of Beoley.

Townscape/Villagescape/Landscape Interest

Forms a prominent feature at the eastern end of the Conservation Area.

			Agenda Item 12a		
Carpenters Hill House			, igenaa nem 12a		
Carpenters Hill	B98 9BS	Beoley	BDC ID BEO009		
Description / Summary					
plan: original part to north ex casements with leaded lights. Former gamekeeper's cottage	tended in C20th to so Vernacular Revival s to Beoley Hall. Late	outh around small v tyle. Main entranc r additions in 1938	plain tiled roofs of varied form in U- vest courtyard. Two storeys. Hardwood e to east adjacent to tall stair window. and 1965 of high standard of design aditional form and detail in the Arts		
Age, Authenticity and Rarity					
A cottage clearly shown on th Although it has been extende		•	he 1840 Tithe Map. Timber-framed. building is still apparent.		
Architectural Interest					
A distinctive example of timb considered later additions in			craftsmanship of the time, but with		
Historic Interest					
Illustrates the isolated nature	of the farmsteads in	the parish in the C	17th to C19th.		
Townscape/Villagescape/Lan	dscape Interest				
Hawthorn Cottage					
Chapel Lane	B98 9FH	Beoley	BDC ID BEO010		
Description / Summary					
	•		k infill. Plain clay tile roof. Single ered porch to front elevation. Building		
Age, Authenticity and Rarity					
A modest timber-framed cottage. Although there are extensions, a significant proportion of the historic building is still legible. Clearly shown on the 1840 Tithe map.					
Architectural Interest					
A good example of a modest	imber-framed cottag	e, illustrating the o	raftsmanship of the time.		
Historic Interest					
Illustrates the early developm	nent of this settlemer	nt.			

Townscape/Villagescape/Landscape Interest

Being located close to the road, the property forms a prominent feature in the streetscene.

		Ade	nda Item 12a
Uplow Cottage & The Cottage		, .90	
Holt Hill	B98 9AT	Beoley	BDC ID BEO011
Description / Summary			
Pair of semi-detached cottages. Orig rendered brickwork. Formerly known Conservation Area.			•
Age, Authenticity and Rarity			
A pair of late C17th cottages shown	on the 1834 Tithe	Map, partly timber-framed.	,
Architectural Interest			
Example of modest partly timber-fra	amed cottages.		
Historic Interest They illustrate the early development	nt of the settleme	nt	
They mustrate the early development	it of the settleme		
Townscape/Villagescape/Landscape			
Located set-back from the road but the Conservation Area.	clearly visible, ma	aking a positive contribution	to the streetscene and
the conservation Area.			
The Village Inn			
Holt Hill	B98 9AT	Beoley	BDC ID BEO012
Description / Summary			
Detached brick, now rendered, publ brick chimneys. Bay windows and tir other elevations. Stone cills and dec extension to rear. Front chimney sta	mber sashes to the corative lintels. Mo	e front elevation and mid-C2 odern C20th porch to front e	Oth timber casements to elevation with flat roof
Age, Authenticity and Rarity			
Early C19th property, has been in us	e as a public hous	e at least since the 1st Edit	ion of the OS in 1883.
Architectural Interest			
Historic Interest			
The building is an important elemen	t in the social hist	cory of the settlement.	
Townscape/Villagescape/Landscape	Interest		
The building is located on a promine	ent corner on the i	main road through the settle	ement of Holt End, and is a
focal point in the village.			

			Agenda Item 12a
Old Forge Cottage			/ genaa nem 12a
Icknield street	B98 9AP	Beoley	BDC ID BEO013
Description / Summary			
timber-framed with render end stacks. 4 bays. Single	ed infill and with rende storey and attic. Collar	ered and brick addit and tie-beam truss	divided into two dwellings. Partly cions. Plain tiled roof with ridge and exposed at north end. Replacement luding timber-framing is still apparent.
Age, Authenticity and Rari	Г <b>у</b>		
		•	1st Edition OS Map, although likely to /ith a significant amount of surviving
Architectural Interest			
A vernacular, timber-frame	ed pair of cottages, dati	ing back, in part, to	o the C17th.
Historic Interest			
	-	•	ocated immediately to the north of the e been a service building to the Hall.
Townscape/Villagescape/L	andscape Interest		
Walled Garden at Brook Fa	rm (Former Walled Gard	den to Beolev Hall)	
Icknield street	B98 9AL	Beoley	BDC ID BEO014
Description / Summary			
Walled garden, former kito plinth, buttressing and blu	e brick ridged coping. G y in south west elevatio	ateway in south ele	n garden wall bond with chamfered evation has pointed archway and ornate double doors. Now forms part of Brook
Age, Authenticity and Rari	ty		

An early C19th element of the formal gardens at Beoley Hall. A rare survival of a C19th walled garden structure.

Architectural Interest

A substantial structure, constructed of local materials.

Historic Interest

A rare survival in the District of a walled garden associated with Beoley Hall, who owned a significant amount of the surrounding area during the C19th.

# Townscape/Villagescape/Landscape Interest

Parts of the walled garden are visible from Icknield Street, and forms a prominent feature on this road.

Lilley Green Hall		Age	nda Item 12a					
Lilley Green Road	B48 7HA	Beoley	BDC ID BEO015					
Description / Summary								
Large early C19th detached, two storey house. Stuccoed and castellated west (front) elevation frontage with garlands below the cornice. Symmetrical of 5 bays to the west front with wider central bay with battlemented porch with Ionic columns in antis. Modern late C20th extension to north elevation with garage at ground floor. Upvc windows.								
Age, Authenticity and Rarity								
House dated by the recent Pevsner to retains some of its original character		-						
Architectural Interest								
A distinctive and imposing building w retains much of its original form and		•	ing. Its main façade					
Historic Interest								
Townscape/Villagescape/Landscape Interest								
Old Farm (including barn to north of	farmhouse)							

Old Lane	B48 7EY	Beoley	BDC
----------	---------	--------	-----

# Description / Summary

An extant C19th farmstead, although the farmhouse is clearly older having a substantial timber-framed element. The north east wing of the courtyard appears to have been rebuilt but the remaining buildings around the farmyard appear to be original. Substantial timber-framed building, much altered but frame appears largely intact from external inspection. Farm buildings still in agricultural use and little altered. Threshing barn to north of farmhouse.

D BEO016

# Age, Authenticity and Rarity

The farmhouse is likely to be late C17th comprising a largely timber-framed structure with brick infill panels. Despite later extensions the original form is still legible. It sits within an extant C19th farmstead.

# Architectural Interest

A good example of a modest timber-framed cottage, illustrating the craftsmanship of the time, with some later additions.

#### Historic Interest

A good example of a smaller C19th farmstead, but with a much older farmhouse, which illustrates agricultural practices of the time. The buildings provide information, which allows an understanding not only of the form and function of historic farm complexes, and their place in our rural social history, but also evidential value for the character and history of the parish, and its isolated hamlets.

# Townscape/Villagescape/Landscape Interest

The farmstead sits in an isolated location reached via a narrow lane from Lilley Green Road. There are public footpaths leading off to the south-west and north-east, which were probably more substantial tracks in earlier centuries. This is a surviving rare example of an isolated farmstead still in use, which was typical of this part of the District.

Hob Hill Farm (including The Coach	rn)	Agen	ua	lem	IZa	
Seafield Lane	B48 7HL	Beoley		BDC ID I	BEO017	

Agondo Itom 12

#### Description / Summary

Substantial Victorian vernacular farmhouse with projecting gables to east, brick beneath pitched clay tile roofs. Detailing includes courses of blue brick and polychromatic blue headers. Range of farm buildings to north, in brick beneath pitched clay tile roofs. Extant Victorian farmstead with converted buildings in a regular courtyard of L-planform, although the original layout is still legible. Visible on 1840 Tithe Map.

#### Age, Authenticity and Rarity

A C19th farmstead, with a regular L plan courtyard with a farmhouse attached to the south. The farm buildings are relatively intact. However the farm buildings have been converted to residential units and farmhouse significantly modernised.

#### Architectural Interest

This is a good example of an C19th farmstead typical of this part of the District. It is largely intact although the farm buildings have been converted to residential use.

#### Historic Interest

The buildings provide information, which allows an understanding not only of the form and function of historic farm complexes, and their place in our rural social history, but also evidential value for the character and history of the parish, and its isolated hamlets.

# Townscape/Villagescape/Landscape Interest

It forms an attractive group with the neighbouring farmstead, Newlands Farm, located across the lane. This settlement pattern of isolated farmsteads and hamlets of two or three dwellings and farm buildings is typical of the character of the area.

#### Newlands

Seafield Lane

Agenda Item 12a

BDC ID BEO018 B48 7HJ Beoley

# **Description / Summary**

Victorian Arts & Crafts inspired detached farmhouse of 1872, remodelled in 1895, 1920 and the early 2020s. Brick-built with scalloped tile hanging to first floor. Pitched plain clay tile roof with hipped gable to righthand side and projecting first floor supported on decorative timber corbels. Walled garden to rear with cast iron gate piers. Extensive range of C19th brick farm buildings, now converted to residential. Part of farmstead visible on 1840 Tithe Map. Farmhouse visible on 1883 OS Map.

# Age, Authenticity and Rarity

C19th farmstead clearly shown on the 1st Edition 1884 OS Map and partly on the 1840 Tithe Map. There has been some loss of buildings but the farmstead is relatively intact. The farm buildings have been converted to residential. The farmhouse comprises a large C19th house, of an unusual design for the district.

#### Architectural Interest

The late C19th farmhouse is a fine piece of Arts & Crafts influenced architecture, with prominent chimneys, tile hanging and some original joinery. Although the farm buildings have been converted to residential, the farmstead is still largely intact, their original form is still clearly legible.

#### Historic Interest

The farmhouse which is a late C19th building, is quite grand indicating that this was probably a wealthy farm at this time. The farmstead as a whole is a good example of the isolated farmsteads which were found throughout the parish, which has survived relatively intact, and illustrate C19th agricultural working practices.

# Townscape/Villagescape/Landscape Interest

It forms an attractive group with the neighbouring farmstead, Hob Hill, located across the lane. This settlement pattern of isolated farmsteads and hamlets of two or three dwellings and farm buildings is typical of the character of the area.

# Wren's Nest

Wapping Lane	B98 9ER	Beoley	BDC ID	BEO020

Agenda Item 12a

#### Description / Summary

House probably C17th altered and extended late C20th . Timber-framed with brick infill, slate roof. Twobay range with large C20th addition at west end. Modern timber casements. The 1st Edition 1889 OS suggests it was part of a farmstead, with the neighbouring Grade II listed Mount Pleasant being the farmhouse.

# Age, Authenticity and Rarity

C17th cottage clearly shown on the 1st Edition of the OS, as well as the 1840 Tithe Map. It is likely to have been a barn to the adjacent Mount Pleasant, the Grade II C17th timber-framed house to the east.

#### Architectural Interest

Good surviving example of timber-framed building. Some substantial timbers in wall-frame survive although roof structure has probably been replaced. An interesting survival that has some group value with the adjacent listed building.

#### Historic Interest

Taken with Mount Pleasant the farmstead as a whole is a good example of the isolated farmsteads which were found throughout the parish, which has survived relatively intact, and illustrate C17th to C19th working practices agricultural working practices.

# Townscape/Villagescape/Landscape Interest

Occupies a prominent position in the streetscene due to its road side location, and adjacent to the Grade II listed Mount Pleasant farmhouse.

# Dodford with Grafton Agenda Item 12a

Greenfield			
Church Road	B61 9BY	Dodford with Grafton	BDC ID DOD001

# Description / Summary

1848-49 Chartist cottage. Original section three bays on the front elevation. C20th alterations including large side extension of two more bays, replacmenet of windows, and addition of rendering. Trefoil ventilator still present. Building has slated roof of same pitch to original.

#### Age, Authenticity and Rarity

1848-49, one of the more authentic cottages. Despite large side and rear extensions, the original form of the Chartist cottage is still evident. Retention of two out of three original chimneys.

# Architectural Interest

The Chartist buildings were to the design of Fergus O'Connors specification, and built by Henry Cullingham, a "general builder, carpenter, and architect" who supervised the construction at each of the sites.

# Historic Interest

The Chartist cottages represent a significant period of social and political history. The movement enabled people, driven off land by enclosure, to settle into new agricultural communities. Each family was given a plot of land to feed themselves, pay rent, and a make a small profit from selling crops. They also qualified for a vote in county through land ownership.

# Townscape/Villagescape/Landscape Interest

Dodford First School

Fockbury Road

B61 9AW

Dodford with Grafton

BDC ID DOD002

Agenda Item 12a

Description / Summary

Dodford First School dates from 1877, designed by F.J Yates. The building is 1 storey with atic with red brick English Bond and interspersed stone banding. The roof is pitched with red clay tiles with decorative ridge tiles and painted bargeboards. The windows are now modern but within original openings with stone lintels and glazed brick sills. The building was built by Brazier and Weaver using the bricks from their brickworks on site between the Old School House and Dodford Lodge.

# Age, Authenticity and Rarity

The First School opened in 1877 and has since served the community of Dodford. The form of the building, although extended over time, remains true to the original playful architectural language. Notwithstanding the windows, much of the original fabric and design is evident.

# Architectural Interest

The school is in the Minimalist Gothic style by F.J. Yates with banding and saddleback bell turret.

# Historic Interest

The First School opened in 1877 and has since served the community of Dodford. The building is associated with the notable architect F.J Yates and was built following the 1870 Education Act.

# Townscape/Villagescape/Landscape Interest

The First School is a locally important building type and has a strong presence in the street-scene. It contributes strongly to the distinctive character of the area.

#### The Old Post Office

Priory Road	B61 9DA	Dodford with Grafton	BDC ID	DOD003

#### Description / Summary

1848-49 Chartist cottage. The original Chartist cottage on the left hand side when facing the front elevation. C20th additions and alterations including rendered façade, and large side and rear extesions. The windows have been replaced and are in non-original openings.

#### Age, Authenticity and Rarity

1848-49: the authenticy of fabric is not high, but the form of the original Chartist cottage can still be seen. The front gable projects accurately at the same height of the roof.

#### Architectural Interest

The Chartist buildings were to the design of Fergus O'Connors specification, and built by Henry Cullingham, a "general builder, carpenter, and architect" who supervised the construction at each of the sites.

Historic Interest

The Chartist cottages represent a significant period of social and political history. The movement enabled people, driven off land by enclosure, to settle into new agricultural communities. Each family was given a plot of land to feed themselves, pay rent, and a make a small profit from selling crops. They also qualified for a vote in county through land ownership.

# Townscape/Villagescape/Landscape Interest

S	umach	
S	JIIIaCII	

Priory Road

# B61 9DA

Dodford with Grafton

BDC ID DOD004

Agenda Item 12a

# Description / Summary

1848-49 Chartist cottage. Original section three bays on the front elevation. C20th additions to the rear and roof. Alterations to the fabric of the building including white painted brick and replacement windows. No trefoil ventilator present.

# Age, Authenticity and Rarity

1848-49: the original planform of the building can still be read from the front elevation despite a large rear extension and unsympathetic alterations such as raising of the roof, painting the brickwork, replacing the windows, and removing the trefoil ventilator.

# Architectural Interest

The Chartist buildings were to the design of Fergus O'Connors specification, and built by Henry Cullingham, a "general builder, carpenter, and architect" who supervised the construction at each of the sites.

# Historic Interest

The Chartist cottages represent a significant period of social and political history. The movement enabled people, driven off land by enclosure, to settle into new agricultural communities. Each family was given a plot of land to feed themselves, pay rent, and a make a small profit from selling crops. They also qualified for a vote in county through land ownership.

# Townscape/Villagescape/Landscape Interest

Dodford was laid in a grid formed by narrow tracks and four acre plots. The remaining Chartist cottages occupy these plots which are still clearly divided. Their position within each four acre plot contributes to the significance of the Conservation Area. Cumulatively the buildings presence in the landscape and streetscape creates a distinctive character and layout to Dodford Conservation Area.

School House Private Day Nursery			
Priory Road	B61 9DF	Dodford with Grafton	BDC ID DOD005

Description / Summary

The School House was built in 1882 by John Cotton. The ground floor windows have segmental arch openings and the first floor windows have arched brickwork openings. The building is red brickwork in an English bond with cream brick diapering around the stone motif. Tiled gable roof with black bargeboards and central chimeny. Prominent string course between floors. Flat pilasters and hood-mould on gable. C20th single storey extension to the rear.

#### Age, Authenticity and Rarity

Built in 1882, the form of the building is pronounced despite later additions. The original planform can still be read externally. C20th windows but in original openings. Interesting features such as the cream brickwork diaperwork and brick banding still remain.

Architectural Interest

The School House is in the Minimalist Gothic style by John Cotton.

Historic Interest

The building is associated with the notable architect John Cotton who also designed Dodford Lodge.

Townscape/Villagescape/Landscape Interest

The building is prominently placed and is currently a School House serving the community.

# Agenda Item 12a

Dodford Lodge Priory Road

B61 9DF

Dodford with Grafton

BDC ID DOD006

Description / Summary

Dodford Lodge is a gabled brick farmhouse built in 1881 by John Cotton. The building is in a domestic Gothic style with red brick and decorative blue brick diapering on all elevations. The building has four tall chimneys to the centre of the roof.

# Age, Authenticity and Rarity

Built in 1881, the form of the main dwelling has not been altered or extended over time which is particularly rare. Original windows in original openings.

# Architectural Interest

The Lodge is in the Minimal Gothic style by John Cotton. The building still remains complete in its architectural design as it has been minimally altered. The windows illustrate this as they have retained either segmental or two-centred arch openings. Characteristic details such as diaper brickwork, decorative hood moulds and brick keystones show the quality and detail of the architecture.

# Historic Interest

The building is associated with the notable architect John Cotton who also designed School House.

# Townscape/Villagescape/Landscape Interest

The building is a former farmhouse which positively contributes to the distinctive character and building stock of Dodford.

# Little Dodford Farm

Priory Road	B61 9DF	Dodford with Grafton	BDC ID	DOD007

Description / Summary

Little Dodford Farm is an L-shaped farmhouse, showing Hall and cross-wing. As a result, the building is organic in its appearance with several gable ends facing perpendicularly to one another. The exterior of the building is finished in render with exposed brickwork chimneys. The roofs are deep with red clay tiled roofs.

# Age, Authenticity and Rarity

Dating from the C17th the building is rare in its age. Almost entirely rebuilt in brick, but containing two timber-frame gable heads. Originally jettied but now underbuilt probably in the C19th. Considered to retain a large amount of original internal timber. Modern windows.

#### Architectural Interest

A good example of a C17th farmhouse developed overtime. Historic construction methods can still be read. Showing clearly later additions and alterations such as dormers and rendered exterior.

#### Historic Interest

The building, particularly as it is multi-phased, is important in showing how it was used overtime and how it contributed to the landscape as a farm and now residential property. The patchwork of fabric it contains shows a development of changing traditions and needs overtime.

# Townscape/Villagescape/Landscape Interest

Located in a prominent position at the southerly entry point to the settlement.

#### The Tower House

Priory Road

B61 9DF

Dodford with Grafton

BDC ID DOD008

Agenda Item 12a

Description / Summary

The Tower House is constructed in a variety of materials and finishes, spanning from brick to pebbledash render and clay pitched roofs with a parapeted tower. The tower is a significant feature with Arts & Crafts style openings and windows inserted. The building greatly retains what appear to be some original windows in original openings. The pattern of fenestration on the building emphasises the Arts & Crafts style of the property.

# Age, Authenticity and Rarity

Built between 1907 and 1908, the building shows creative and interesting architetcure with many layers and is authentic to its original appearance. Dating from the early 1900s it is contemporary with the adjacent Church of the Holy Trinity and St. Mary, and designed by the same architect.

#### Architectural Interest

The dwelling is in the Arts & Crafts style by Arthur Bartlett. It is distinctive in its organic and rustic appearance with attention to artistic and architectural detail.

# Historic Interest

The building is associated with the notable architect Arthur Bartlett who also designed the Grade II\* Holy Trinity Church. This intrinsic link with the church is important and adds value to the building.

# Townscape/Villagescape/Landscape Interest

Vest Brook and Building to the rear of West Brook								
Victoria Road	B61 9BZ	Dodford with Grafton	BDC ID DOD009					

\_\_\_\_\_

Description / Summary

1848-49 Chartist Cottage with significant C20th alterations. Three bays with sloped C20th front projecting element. To the rear, late C19th stables associated with the workings of the cottage. Replaced windows in non-original openings.

# Age, Authenticity and Rarity

1848-49 Chartist cottage with a lower authenticity of fabric. Form of the original cottage however is still significant. This Chartist cottage in particular shows a rare example of a late C19th stable associated with the growth of strawberries in the settlement and horses which carted them to Birmingham markets.

#### Architectural Interest

The Chartist buildings were to the design of Fergus O'Connors specification, and built by Henry Cullingham, a "general builder, carpenter, and architect" who supervised the construction at each of the sites.

#### Historic Interest

The Chartist cottages represent a significant period of social and political history. The movement enabled people, driven off land by enclosure, to settle into new agricultural communities. Each family was given a plot of land to feed themselves, pay rent, and a make a small profit from selling crops. They also qualified for a vote in county through land ownership.

# Townscape/Villagescape/Landscape Interest

# Chapelgate

Warbage Lane

#### B61 9BE

Dodford with Grafton

BDC ID DOD010

Agenda Item 12a

# Description / Summary

Chapelgate was a Baptist chapel founded in 1865. The chapel is a single storey, brick building of 5 bays with a slate roof. The brick is a local red/orange clay slop-moulded type. The construction of the building was undertaken in two phases. The first in 1865 is the three westerly bays with two number pointed arch windows on each side. The building was extended in the early C20th with two bays to the east and a chimney on the east gable wall. Now converted to residential use.

# Age, Authenticity and Rarity

Built in 1865, the phases of the building are clear. The original and simple plan form is evident. The original brickwork and slates remain well intact. This is a rare example of a Baptist chapel within the Conservation Area.

# Architectural Interest

The architetcural style is simple but attractive in detailing. Original timber pointed arch windows occupy the earlier part of the building.

# Historic Interest

Fergus O'Connor had not wanted churches in the settlement. The development of the chapel took place after the vacant plots were auctioned off.

# Townscape/Villagescape/Landscape Interest

The building, now dwelling, was once a Baptist chapel and therefore was erected with the purpose of serving the surrounding community of Dodford. The building is distinctive as a building of worship within the Conservation Area.

# Orchard Cottage

Whinfield Road

B61 9BG

Dodford with Grafton

BDC ID DOD011

Agenda Item 12a

# Description / Summary

Chartist cottage with C20th alterations and additions along with C19th barn to the rear. Windows have been replaced in non-original openings. Three bays with retained central projecting element and trefoil ventilator. Rendered plinth to base perimeter of the building.

# Age, Authenticity and Rarity

1848-49, The original plan-form of the building is evident. Extensions to the rear are not seen from the front elevation, creating a clearer historic aesthetic to the cottage. Many features have been altered but many such as the ventilator and plinth remain.

# Architectural Interest

The Chartist buildings were to the design of Fergus O'Connors specification, and built by Henry Cullingham, a "general builder, carpenter, and architect" who supervised the construction at each of the sites.

# Historic Interest

Although not strictly a Chartist cottage, it was built shortly after the initial phase and sits on one of the original plots. It provides an insight into the later part of the history of the Chartist development at Dodford. The Chartist cottages represent a significant period of social and political history. The movement enabled people, driven off land by enclosure, to settle into new agricultural communities. Each family was given a plot of land to feed themselves, pay rent, and a make a small profit from selling crops. They also qualified for a vote in county through land ownership.

# Townscape/Villagescape/Landscape Interest

B61 9BG

Whinfield Road

Sundays Hill

Description / Summary

The building sits over two stories, with red brick English Bond coursing. The symmetry of the building is strong with three bays and a banded chimney at each gabled end. The windows are 9/9 sash with square head stone lintels at first floor and segmental arches for ground floor windows with limestone detail and cills. Semi-circular door head with limestone detail. Fanlight with Y-tracery detail and moulded panel door. Large extension to the rear.

Dodford with Grafton

Agenda Item 12a

BDC ID DOD012

# Age, Authenticity and Rarity

1850s. Although extended to the rear, the architectural intention, proportions, and planform, are distinguishable. Original brickwork and details around fenestration remain with windows in original openings.

# Architectural Interest

The building is considered to be in the Regency style, although constructed in the 1850s, shown by the slim and elegant details and simple proportions. Another notable characteristic are the round-headed windows and doors at ground floor level.

# Historic Interest

Constructed on one of the original plots which was sold at auction in the early 1850s.

# Townscape/Villagescape/Landscape Interest

The Dodford Inn							
Whinfield Road	B61 9BG	Dodford with Grafton	BDC ID DOD013				

# Description / Summary

Built between 1851 and 1861. A red brick public house with Flemish bond brickwork with C20th extensions and a large C21st extension to the west. The fenestration is not in a particular pattern with segmental and flat arches in rubbed brick. Lower-roofed range is the former malthouse with an external staircase from yard. Both ranges have slated pitched roofs and the main range has two brick chimneys off-centre to the roof.

#### Age, Authenticity and Rarity

Built between 1851 and 1861, the original planform has changed somewhat over time with the subtraction and addition of built form. However, the orignal backwards "C" shaped plan is very discernible and contributes to the character of the building.

#### Architectural Interest

Historic Interest

The 1866 Directory suggests there was a beer retailer located here, indicating that beer was made in the home and sold from there. The first mention of the Dodford Inn was in 1867.

#### Townscape/Villagescape/Landscape Interest

The public house, now inn/restaurant, has been a locally important building serving the community since it was first erected in the C19th.

Highfields

Woodland Road

B61 9BP

Dodford with Grafton

BDC ID DOD014

Agenda Item 12a

Description / Summary

Chartist cottage with C20th alterations and additions. Extension to the north-west side of the building is sympathetic and continues the catslide form of the original Chartist cottage. Mono-pitched roof extension to the front of the central element. The building is white rendered with slate tiled roof. Extensions to the rear, bay windows added in non-original window openings, as well as Upvc windows and doors. Despite alterations it is still a legible Chartist cottage.

# Age, Authenticity and Rarity

1848-49 Chartist cottage with a lower authenticity of fabric. Despite extensions, the form of the original cottage however is still significant and clearly represents the original Chartist cottage.

# Architectural Interest

The Chartist buildings were to the design of Fergus O'Connors specification, and built by Henry Cullingham, a "general builder, carpenter, and architect" who supervised the construction at each of the sites.

# Historic Interest

The Chartist cottages represent a significant period of social and political history. The movement enabled people, driven off land by enclosure, to settle into new agricultural communities. Each family was given a plot of land to feed themselves, pay rent, and a make a small profit from selling crops. They also qualified for a vote in county through land ownership.

# Townscape/Villagescape/Landscape Interest

Ι.			
		lybank	
	IU	livuarin	

Woodland	Road

B61 9BN

Dodford with Grafton

BDC ID DOD015

Agenda Item 12a

# Description / Summary

1849 with late C20th alterations and additions. Slate gable roof with ridge tiling. The walls are pebbledashed with applied timber-framing. Extensions predominantly to the west and rear. Possible original nailers forge to the rear of the property.

# Age, Authenticity and Rarity

1848-49 Chartist cottage with a lower authenticity of fabric. Despite extensions, the form of the original cottage is still evident and clearly represents the original Chartist cottage.

# Architectural Interest

The Chartist buildings were to the design of Fergus O'Connors specification, and built by Henry Cullingham, a "general builder, carpenter, and architect" who supervised the construction at each of the sites.

# Historic Interest

The Chartist cottages represent a significant period of social and political history. The movement enabled people, driven off land by enclosure, to settle into new agricultural communities. Each family was given a plot of land to feed themselves, pay rent, and a make a small profit from selling crops. They also qualified for a vote in county through land ownership.

# Townscape/Villagescape/Landscape Interest

# Trefoil Croft

Woodland Road

# B61 9BN

Dodford with Grafton

BDC ID DOD016

Agenda Item 12a

# Description / Summary

Chartist cottage with C20th alterations and additions. Large extensions to the rear and a smaller extension to the east of the building. Building now in use as a Girl Guiding faciility. Windows and doors replaced. The building shows exposed modern brickwork to the east elevation and is rendered to the front elevation.

# Age, Authenticity and Rarity

1848-49 Chartist cottage. Large extensions are to the rear and so the original form of the buidling is still evident. The side elevation shows the original roof design. Chimneys and trefoil ventilator still present.

# Architectural Interest

The Chartist buildings were to the design of Fergus O'Connors specification, and built by Henry Cullingham, a "general builder, carpenter, and architect" who supervised the construction at each of the sites.

# Historic Interest

The Chartist cottages represent a significant period of social and political history. The movement enabled people, driven off land by enclosure, to settle into new agricultural communities. Each family was given a plot of land to feed themselves, pay rent, and a make a small profit from selling crops. They also qualified for a vote in county through land ownership.

# Townscape/Villagescape/Landscape Interest

#### The Millstone

Woodland Road

# B61 9BS

Dodford with Grafton

BDC ID DOD017

Agenda Item 12a

# Description / Summary

Chartist cottage with C20th alterations and additions. Large extensions to the rear. Clay tiled roof with rendered walls and rendered grey plinth. Conservatory extension protruding from the central element. Three bays with replaced windows and doors.

# Age, Authenticity and Rarity

The deeds date this Chartist cottage to 1851. The large extensions to the rear mean the original form of the building is still evident. The building retains its three bays, and its stone plinth, now rendered in grey.

# Architectural Interest

The Chartist buildings were to the design of Fergus O'Connors specification, and built by Henry Cullingham, a "general builder, carpenter, and architect" who supervised the construction at each of the sites.

# Historic Interest

The Chartist cottages represent a significant period of social and political history. The movement enabled people, driven off land by enclosure, to settle into new agricultural communities. Each family was given a plot of land to feed themselves, pay rent, and a make a small profit from selling crops. They also qualified for a vote in county through land ownership.

# Townscape/Villagescape/Landscape Interest

The Homest	ead
------------	-----

Woodland Road

B61 9BN

Dodford with Grafton

BDC ID DOD018

Agenda Item 12a

# Description / Summary

Chartist cottage with C20th alterations and additions. Original cottage has three bays, extension to the east creates a fourth two-storey bay. Building is rendered white with modern windows and bay windows in openings. Catslide roof visible to the side elevation. Roof is slate, black painted plinth to the perimeter of the building.

# Age, Authenticity and Rarity

1848-49 Chartist cottage. The two storey extension to the east does not prevent the original Chartist cottage form from being read. The building retains the projecting front gable, plinth, and catslide roof form.

# Architectural Interest

The Chartist buildings were to the design of Fergus O'Connors specification, and built by Henry Cullingham, a "general builder, carpenter, and architect" who supervised the construction at each of the sites.

# Historic Interest

The Chartist cottages represent a significant period of social and political history. The movement enabled people, driven off land by enclosure, to settle into new agricultural communities. Each family was given a plot of land to feed themselves, pay rent, and a make a small profit from selling crops. They also qualified for a vote in county through land ownership.

# Townscape/Villagescape/Landscape Interest

The Latch

Brimstone Lane

B61 9AX

Dodford with Grafton

BDC ID DOD019

Agenda Item 12a

Description / Summary

Late C17th/ early C18th vernacular two story and three bay cottage of sandstone with later early C19th rear extension of rusticated stone with perpendicular gable to make 'T' shaped planform. Windows at ground floor to the principal elevation are non-original with now casement and Victorian rounded bay. Windows at first floor are 4/4 timber sashes. Non-original door and porch. Gabled slate roof with white timber bargeboard and later grey engineered brick chimney to southern and northern gable. There is evidence of a ruttway in the garden to the quarry.

# Age, Authenticity and Rarity

Late C17th/ early C18th, extended to the rear in the 1960s and most recently to the side in C21st. The development of the building can be clearly read, and the original symmetrical form and fabric of the building is evident.

Architectural Interest

Good example of a vernacular stone built cottage in the late C17th/ early C18th.

Historic Interest

The Latch is part of Worms Ash, a good example of an early hamlet, typical of the rural settlement pattern within the parish.

Fockbury House (Inc. brick boundary wall to the north) and Fockbury Farm: The buildings include Acorn
Fockbury House (Inc. brick boundary wall to the north) and Fockbury Farm: The buildings include "Acorn"
House", "Oak Lodge", "1-1a dodford ocurt", "2-4 Dodford Court", and "5 Dodford Court"

Fockbury Road	B61 9AP	Dodford with Grafton	BDC ID	DOD020

Description / Summary

Late C19th two storey red brick house with slate gable roof. Large segmental headed window openings Chimney stacks within the gable walls projecting through roof to front and rear elevations. Brick in English bond with some stone detail. Brick pilasters accentuate windows and brick piers rising from ground level to dormers in central bay. Large casements with segmental heads and some leaded glass. Brick string and banding at first-floor level, verandah to front elevation. The farmstead consists of buildings in mainly red brick and some sandstone. The roofs are pitched with clay tiles and are of varying heights. Large modern farm buildings are to the side of the site and these should not be read as part of this list.

#### Age, Authenticity and Rarity

Built in 1887, the house and farm buildings retain a large amount of their original fabric and form. The form of the house remains intact and clearly illustrates the historic use of the building and wealth of the farmstead. The building has original window openings with later window additions. Farm buildings have had sympathetic conversions to residential use. The size and arrangement of the farmstead is rare and distinctive.

#### Architectural Interest

Farmhouse built in 1887 by John Cotton for Sir John F Rotten. Extensions and dormers also by John Cotton. The farm buildings are a good example of vernacular architecture as part of a "Regular" courtyard plan with multiple yards. The buildings, although converted and altered somewhat over time still show clearly the development of farmyard buildings with the inclusion of brick as styles developed in the C18.

#### Historic Interest

Home of Richard Tapp, Bromsgrove Guild Craftsman, 1896-1914, also one of Dodford school managers. The farmhouse is detached and set away from the yard. The size and arrangement of the farmstead indicates wealth and perhaps historic usage of arable farming.

#### Townscape/Villagescape/Landscape Interest

A large and distinctive farmstead in the landscape indicating its past use as a wealthy farm and farmstead. Due to its prominent position the buildings contribute to the character of the area.

Towar
IUWEI

#### Bromsgrove Road

B61 9JD

Dodford with Grafton

BDC ID DOD021

Agenda Item 12a

#### Description / Summary

The structure comprises a three storey tower, Gothic in appearance, constructed in brick with halftimbered detailing to the upper floors and a brick base. It is topped with a striking pyramidal sprocketed roof.

#### Age, Authenticity and Rarity

The building is an early C20th Tower which retains its original form and much of its original fabric. Although dating from the C20 it historically relates to the earlier Clock House which was constructed in the 1880s. The building type, a tower and clock house, is rare.

#### Architectural Interest

The tower, with its half-timbered detailing, sprocketed roof, and brickwork, illustrates distinctive craftsmanship and design. The building is purposefully designed and has Arts & Crafts detailing.

#### Historic Interest

The Tower comprises all that remains of a considerably larger house: The Clock House, constructed in the 1880s having replaced C17th farmhouse. The building was demolished in 1976 but leaving the clock tower in the grounds, now renovated and extended into a residential property. Home of A.E. Housm, scholar and poet in his youth from 1873-1878.

#### Townscape/Villagescape/Landscape Interest

The building is distinctive in the landscape and due to its height, contribtues strongly to the character of the area.

Top House			
Woodcote Lane	B61 9EF	Dodford with Grafton	BDC ID DOD022

## Description / Summary

Cottage, two storeys and two bays on the south east elevation. The front section is one room deep but there is a rear projecting element forming part of the cottage since at least the first OS map that creates an interesting planform. The building is redbrick with a plain clay tile roof and a chimney flanking each side elevation of the front section of the property. The entrance to the cottage is on the north-east elevation. Windows are not original but are sympathetic replacements in original openings with segmental arches on ground floor.

#### Age, Authenticity and Rarity

The building dates from the early C19th and shows a significant amount of its original form and fabric. The plan form has remained almost identical (apart from a few tweaks to the rear wing) since it was first erected. The authenticity of this building is therefore high and accurately displays the historic use of the building as a cottage and its original architectural intent.

#### Architectural Interest

Good example of a verncaular cottage with symmetrical architectural proportions and flemish stretcher bond.

#### Historic Interest

Townscape/Villagescape/Landscape Interest

Kidderminster Road

B61 9AL

Dodford with Grafton

BDC ID DOD023

Agenda Item 12a

#### Description / Summary

Farmhouse built in the early C19th. Three bays and two storeys with 6/6 sash windows and associated white painted stone lintels and cills. The roof is tiled with chimney stacks against each gable end enhancing the symmetry of the original farmhouse. Beneath the eaves is a detailed dentilled cornice. The building is of red brick laid in a Flemish bond with later extensions to the side and rear. Park Farm barns are a "Regular Z plan" formation with multiple yards. The farmhouse is attached to the barns with the eastern gable end facing the front yard. The farmstead consists of buildings in red brick with clay tiled roofs and are of varying heights. The size and arrangement of the farmstead suggests the farm was built in such a formation to minimise waste of materials and time.

#### Age, Authenticity and Rarity

The farmhouse and associated farm buildings date from the early C19th and contain a considerable amount of their original fabric and form. The formal Georgian proportions are clearly discernible. Addtionally, original detailing such as stone lintels, dentilled eaves, and openings have been retained and maintained well resulting in a very attractive farmhouse.

## Architectural Interest

The farmhouse represents the fashion of building farmhouses in the Georgian style. It has a distinctive architectural style and shows propsperity. The farm buildings are a good example of vernacular architecture as part of a "Regular Z plan" with multiple yards.

Historic Interest

Townscape/Villagescape/Landscape Interest

Parkgate Inn			
Kidderminster Road	B61 9AJ	Dodford with Grafton	BDC ID DOD024

Description / Summary

Parkgate Inn is an early C18 building of painted brickwork with steep pitched clay tile roofs. The plan form of the building has grown organically with later additions including early and late C20. The building varies in height with single, two, and three storey sections. Windows are of varying styles, those on the older range have curved segmental arches with keystone. Additionally, this older section has end quoins and band at attic level. Multiple exposed brick chimneys can be seen across the public house with the two on the west side being particularly prominent.

## Age, Authenticity and Rarity

Dating from the early C18, the building retains a large amount of original form and fabric. The building has positively retained its useage as an Inn since at least the first editon OS map where it appears as "Parkgate Inn" and serves the community.

#### Architectural Interest

The building is multiphased and its architecture is a good example of a public house dating from the C18. Details such as tile hanging and articulated gable ends contribute to the character of the building.

Historic Interest

## Townscape/Villagescape/Landscape Interest

The location of Parkgate Inn just off the busy Kidderminster Road clearly illustrates its historic and present use as an Inn/ Public House.

Kidderminster Road	B61 9AG	Dodford with Grafton	BDC ID DOD025
Description / Summary			
painted brick with plain tile		-	yard. The farmhouse is ed eaves cornice. Three-bav
façade. Windows have segm with gabled porch on mould tiled pitched roofs which ste	d roof and end stacks. ental heads and cham ed timber brackets an ep down in height as t However, it is likely th ng.	Two storeys and attic dentille fered brick sills. Replacement d C20th half-glazed door. The he U-plan turns towards the ro he large residential window or	ed eaves cornice. Three-bay sashes. Central entrance barn range is in brick with bad. The barns have altered

## Historic Interest

of U-plan and farmhouse.

Battlefield Farm is on or near the site of a Civil War battle. It is also within an area that was once parkland forming part of the Grafton Manor Estate.

#### Townscape/Villagescape/Landscape Interest

Battlefield House			
Kidderminster Road	B61 9AD	Dodford with Grafton	BDC ID DOD026

Description / Summary

Battlefield House has a complex planform and complex roof form. Orignally thought to be "T" shaped, the building has organically grown overtime. The building is two storeys with attic, rendered with decorative timber-framing, notably on the south-west gable. The roof consists of mainly pitched clay roofs with detailed ridging and a turreted roof on the south-west side. Grand and detailed chimneys raise high above the roofs creating a very playful appearance to the building.

#### Age, Authenticity and Rarity

Built in 1869, the form, fabric and architecture of the building retains much of its authenticity .There appear to have been minimal alterations over time. A rare example of an Arts & Crafts-style country house.

#### Architectural Interest

The building is a good example of an early Arts & Crafts-style dwelling. Although not attributed to a particular architect, the details on the building are such that they display craftsmanship and a distinctive architectural style.

#### Historic Interest

During World War II a store of Molotov cocktails was stored at Battlefield House for use by No 7 (Dodford) Platoon Home Guard against enemy columns passing through the adjacent road cuttin.

Townscape/Villagescape/Landscape Interest

#### Rodenhurst Farm

Timberhonger Lane

B61 9DP

Dodford with Grafton

BDC ID DOD027

Agenda Item 12a

#### Description / Summary

Square plan building of red brick with clay tile hipped roof and brick quoining to the edges. The windows are 8/2 sashes on the first floor with sash horns and original glazing. A triangular dormer is on the western elevation with tall brick chimneys breaking up the roof with corbelled detail at the top.

#### Age, Authenticity and Rarity

Early C20th farmhouse, the original planform of the farmstead and of the main dwelling is retained clearly reflecting its orignal design intention. The windows are original and create positive character and detail on the building. The fabric is largely intact.

#### Architectural Interest

Architecturally the building shows distinctive design and is well-considered in detailing especially in elements such as the windows, brickwork, and exposed rafter roof design. It's square plan form is quite distinctive.

#### Historic Interest

Historically the house was part of an L-shaped, regular courtyard farmstead and is indicative of a smaller farmstead. The ranges were interlinked to the north and formed one yard to the north east of Rodenhurst. Although detached, the historic shape of the farmstead is evident with larger modern buildings to the north and east directly.

Townscape/Villagescape/Landscape Interest

Grafton Cottage				
Grafton Lane	B61 7HA	Dodford with Grafton	BDC ID	DOD028

#### Description / Summary

Grafton Cottage is a single storey dwelling with attic shown with four small dormer windows and windows in gables with segmental arches. The majority of windows are considerd to be in their original openings. Although perhaps not the original windows, they are timber and are sympathetic in terms of design. The building is red brick with clay tile pitched roof and two tall chimneys on the east and west side of the building.

#### Age, Authenticity and Rarity

The building dates from the early C19th and retains features which illustrate its age, including its high chimneys. The door head cup mould is probably a later addition. The planform and architecture of the building have changed minimally over time.

#### Architectural Interest

#### Historic Interest

The building is in close proximity to Grafton Manor and the Priest's House, although discretely located on a lane off the lane to the Manor. It has group value with these listed buildings. The 1871 map of the Grafton Estate clearly shows that the cottage was part of the Estate.

The building is an example of a modest service building for the Grafton Estate, located in close proximity to the Manor House, and provides an insight into the workings of a large rural estate.

Townscape/Villagescape/Landscape Interest

Foxwalks Farm and Foxwalks farmstead: The buildings include "Foxwalks Farm," Farm Cottage", "The Coach
Foxwalks Farm and Foxwalks farmstead: The buildings include "Foxwalks Farm," Farm Cottage", "The Coach
House", "The Stables", "The Millhouse", and "The Granary".

Grafton Lane	B61 7HB	Dodford with Grafton	BDC ID	DOD029
--------------	---------	----------------------	--------	--------

#### Description / Summary

The Foxwalks farm cottage is a two-storey dwelling with attic space. The façade is comprised of thin red bricks in an irregular bond creating a rustic appearance. The windows are a mixture of crittal and Upvc. On the south side of the dwelling is a two-storey timber-framed bay window with wooden framed casements and lead mullions. There is a prominent chimney on the east side of the building. Historic regular full courtyard farmstead now converted to residential. Buildings remaining include the Farmhouse (The Foxwalks/ Farm Cottage) and some of the Foxwalks farm barns. To the north is the "The Coach House" and "The Stables" in a linear plan formation. To the north of this is "The Millhouse", and "The Granary", in an L-Plan formation. They are the remnants of a much larger farmstead. Large modern farm buildings adjacent to the site should not be read as part of this list.

#### Age, Authenticity and Rarity

Foxwalks Farm dates from the C18th and the building retains a significant and recogniseable amount of its original form and fabric. Some window openings have been altered, as shown by amended brickwork, but the historic quality of the building remains. The building is a rare example of a surviving farmhouse to a large farmstead. Although the farmstead has experienced a loss of farm buildings, it dates from the late C18th to early C19th and buildings that remain illustrate clearly the planform of the historic farmstead. The residential conversions have been sensitive and although windows have been replaced, the historic brickwork and form of the barns survive.

#### Architectural Interest

The architectural attention to detail on Foxwalks Farm, and the material choices with the inclusion of brick illustrates how farm building styles developed in the C18th.

#### Historic Interest

The use of brickwork, clay tile roofs, and the size of the farmhouse, all give an indication as to its wealth and status . The farmstead was once a full regular courtyard plan with buildings on all sides of the yard. Possibly even could be considered to be a plan of multiple yards therefore showing its size, and wealth.

#### Townscape/Villagescape/Landscape Interest

The building is surrounded by open fields and so sits quite prominently in the landscape. It distinctively illustrates the history and character of the area.

## Proposed amendments to the existing delegations for Local Heritage List

Subject	Detail	Delegated by	Delegated to
Local Heritage List	1.To administer the Local Heritage list for Bromsgrove	Council	1. Head of Planning and Leisure Services
	2. To approve draft selection criteria and final lists	-	2. Head of Planning Regeneration and Leisure Services following consultation with the Portfolio Holder for Planning
	3.To publish for consultation draft sections of the Local Heritage List		<ol> <li>Assistant Director for Head of Planning Regeneration and Leisure Services</li> </ol>

This page is intentionally left blank

## **APPENDIX 1**

## LOCAL HERITAGE LIST STRATEGY November 2024

## 1 What is Local Listing?

Local lists identify heritage assets which are valued by local communities and contribute to the character and local distinctiveness of an area. There are a significant number of heritage assets within the District which are important to our local communities and make a valuable contribution to our sense of history and understanding of place.

2 Heritage Assets are defined in the National Planning Policy Framework (NPPF) as 'A building, monument, site, place, area or landscape identified as having a degree of significance meriting consideration in planning decisions, because of its heritage interest. Heritage asset includes designated heritage assets and assets identified by the local planning authority (including local listing)'. These assets can include buildings, structures, landscapes, archaeological sites or places associated with significant local, historical events, important people, trades or industries, craftsmen or locally distinctive buildings in terms of their architecture or materials, to name but a few examples.

3 Overall, they are heritage assets which are valued by local communities and contribute to the character and local distinctiveness of an area.

4 Local lists identify what is valued at a local level as opposed to national level. Nationally important heritage assets are identified as either scheduled Ancient Monuments, or on the Statutory List (occasionally they appear on both) or Register of Parks and Gardens. Other heritage assets do not satisfy the criteria for any of these national designations, and if not located in a conservation area they have no formal recognition and consequently no protection.

5 The process of preparing a local heritage list allows local people to identify the local heritage assets which are important to them as well as enabling local authorities to work in partnership with their local communities. A local list will identify the location of such assets and will define their significance.

## Policy Context NPPF

6 The use of local lists is promoted by the National Planning Policy Framework (NPPF), which advises local planning authorities in Paragraph 196<sup>1</sup>, to 'set out in their local plan a positive strategy for the conservation and enjoyment of the historic environment'. It is emphasised that 'they should recognise that heritage assets are

<sup>&</sup>lt;sup>1</sup> Plans should set out a positive strategy for the conservation and enjoyment of the historic environment, including heritage assets most at risk through neglect, decay or other threats. This strategy should take into account:

<sup>•</sup> the desirability of sustaining and enhancing the significance of heritage assets and putting them to viable uses consistent with their conservation;

<sup>•</sup> the wider social, cultural, economic and environmental benefits that conservation of the historic environment can bring;

<sup>•</sup> the desirability of new development making a positive contribution to local character and distinctiveness; and

<sup>•</sup> opportunities to draw on the contribution made by the historic environment to the character of a place.

an irreplaceable resource and conserve them in a manner appropriate to their significance'.

7 In respect of non-designated Heritage Assets, Paragraph 209 states 'The effect of an application on the significance of a non-designated heritage asset should be taken into account in determining the application. In weighing applications that affect directly or indirectly non designated heritage assets, a balanced judgement will be required having regard to the scale of any harm or loss and the significance of the heritage asset.'

## Local Plan Policies

8 In light of the NPPF the Bromsgrove District Plan (2017) acknowledges the importance of adopting a local list to formerly identify the locally important heritage assets within the district, and includes the following policies;

**BDP20.12** The District Council will update the current draft local heritage list and formally adopt it. It would include all heritage assets recognised as being of local importance, including those which are locally distinctive such as nailers cottages, assets associated with the scythe industry and assets associated with the use of the Worcester and Birmingham canal which runs the length of the District, to name but a few.

10 **BDP20.13** The District Council will support development that:

i. Retains Heritage assets on the local list.

ii. Involves sympathetic alterations and extensions to Heritage assets on the local list.

iii. Does not have a detrimental impact on the setting or context of Heritage assets on the

local list.

**BDP20.14** In considering applications that directly or indirectly affect locally listed buildings, a balanced judgement will be applied having regard to the scale of any harm or loss as a result of proposed development and the significance of the locally listed building.

## **Historic England Guidance**

12 Local lists have been promoted in planning policy since the 1990s. Historic England's Guidance document ''Local Heritage Listing: Identifying and Conserving Local Heritage, Historic England Advice Note 7 (2<sup>nd</sup> edition) 2021 and its predecessors advised local authorities how they should go about preparing and maintain local lists. The guidance document has assisted in the preparation of this document.

## What protection do locally Listed Buildings have?

13 Heritage assets on the local list do not attract additional consent requirements, unlike statutory listed buildings where listed building consent is required for all alterations, over and above those required for planning permission.

14 Heritage assets identified on a local list, are recognised by the local authority as having heritage significance, and therefore due to Paragraph 208 of the NPPF(outlined above), will merit consideration in planning matters. When

considering planning applications which impact on heritage assets on the local list, the LPA is required to take a balanced judgement having regard to the scale of any harm or loss and the significance of the heritage asset, in determining the application.

15 Heritage assets on the Local Heritage List will not have the same protection as those on the statutory list, although the Historic Environment policies in the District Plan support the retention of heritage assets on the list.

16 The level of protection afforded to a heritage asset on a local list will be dependent on how the local list was prepared. The more robust the process for adding a heritage asset to the local list, particularly in terms of the selection criteria, the greater the weight for protecting the asset.

17 Inclusion of a heritage asset on the list will provide clarity to owners, developers and the local planning authority allowing all parties to consider the significance of the asset at an early stage. It should be noted that if a heritage asset is not included on a local list, it does not indicate that it is of no heritage value, only that at this point in time it does not meet the criteria for inclusion on the list. The fact that it is a 'heritage asset' will still be a material consideration in the planning process.

## Consultation

18 The process of compiling the Local Heritage List and the criteria to be used have been arrived at following public consultation.

19 The first step in the process of preparing and adopting the local list was to consult on the draft selection criteria which had been identified and the process for compiling the Local Heritage List. Following Cabinet approval a 6 week consultation was undertaken. The consultation process involved inviting comments from key stakeholders including the parish councils, neighbouring councils, Historic England, the statutory amenity societies, local history groups, other local societies and the general public. A Local Heritage List page was created on the conservation section of the Bromsgrove District Council website, with further information on the process, and details on how to submit comments. Two information evenings were also held at the Council House in Bromsgrove.

20 A number of comments were submitted in respect of the document and the criteria. The document and criteria have been amended in light of these comments

## Compiling the Local Heritage List

Although a draft local list was drawn up in 2006, it was on the basis of nomination only and there were no defining criteria. All the properties on this list will be considered in light of the adopted criteria. As the task is a large one and the local authority wants to work with local communities to draw up the list it is proposed that the list is drawn up on a parish by parish basis where parishes exist, where no parishes exist the areas will be split up in manageable selection areas. 22 Local groups including parish councils, local history groups, local interest societies, to name but a few, as well as individuals will be invited to nominate heritage assets for consideration for inclusion on the Local List. They will need to submit evidence on a nomination form to justify the proposal having considered the selection criteria.

23 The conservation team will consider all nominations and will assess them against the criteria. The team will also survey the area to identify further properties which meet the criteria.

The Conservation Team will then assemble a draft list for the parish/area

They will then commence a consultation process as follows

#### Publish LHL on BDC Website

**Start Consultation Process – 6 Weeks** 

- Contact owners/parish council/any other consultees
- Use Council social media to publicise consultation and consultation event
- Hold consultation event
- Comments to be submitted preferably on a form to be found on the LHL page on the BDC website, hard copies of the form will be available at consultation events.
- Tabulate consultation comments

Consider all comments against the criteria and amend the draft LHL accordingly

Prepare a summary of consultation comments & Conservation responses

A final report, will be prepared for Cabinet with the proposal that the Parish LHL is recommended to Council to be adopted and becomes a material consideration in the planning process.

25 There will be no appeal procedure if an owner believes his/her property should not be included on the list. The statutory listing process similarly has no appeal process although the issue of whether or not a building should be on the national list can be raised during development control procedures.

The process will be repeated until the whole District has been assessed. Following which there will be a similar process for subsequently adding any further heritage assets to the list periodically.

27 If for any reason a HA loses its significance, for example due to unsympathetic alterations, or additions, it could be considered for removal from the list following a similar process to the one outlined above.

## What will the list look like?

28 It is envisaged that it will comprise address details, photograph, description and brief reasons for inclusion, including how it meets the criteria.

## Availability/Accessibility

There will be a link to the list from the conservation pages of the BDC Website, with a hard copy maintained in the office.

## Why do we need Selection Criteria?

30 The local list can incorporate all types of heritage assets, and selection criteria are important for defining the scope of the local heritage list, ensuring that a range of local assets including the locally distinctive are included.

31 More weight can be given to preserving the significance of assets on the local list, if the list has been objectively prepared. Criteria therefore need to be subject to public consultation and there has to be a clearly defined process for compiling the list as well as adding to it in the future.

## Summary of special interest for Bromsgrove District

32 Bromsgrove District is situated in North Worcestershire, and although the town of Bromsgrove is located only 14 miles from the centre of Birmingham, the district is predominately rural, with approximately 91% designated as Green Belt.

33 Away from the built up areas around Bromsgrove the District is characterised by settlements of farmsteads and wayside dwellings with the occasional village. The Historic Environment Assessment of Bromsgrove District indicated that there was generally a moderate to high survival rate of historic character, although many of the historic assets are undesignated.

34 There are 492 listed buildings, 13 Scheduled Ancient Monuments, 839 known sites of archaeological interest, 2 registered parks and gardens and 12 conservation areas. The conservation areas vary greatly in character, however most are centred around village cores such as Belbroughton and Alvechurch, but this also means that that village buildings of interest, of which there are many, not situated in this central core are unprotected.

35 The more unusual conservation areas include a stretch of the Birmingham and Worcester Canal, however not all buildings and structures associated with the waterway are within the boundary of the conservation area, and the Chartist settlement at Dodford.

36 Most of the Dodford settlement is protected by the conservation area designation and the best surviving cottages are listed. Dodford was one of only five Chartist settlements in the country, and is considered to have been one of the key events in agricultural development in Worcestershire.

37 In addition, there are other smaller but equally notable groups of assets which are important in terms of local character and distinctiveness and these include;

- The cottages and workshops relating to the nailing industry, which boomed around Bromsgrove during the 18th and 19th centuries, and they can be found throughout the district.
- The numerous vernacular cottages and farmsteads found throughout the district, although many farmsteads have been converted to residential use.
- The houses designed by prominent Birmingham Arts and Crafts architects at the end of the 19<sup>th</sup> and at the beginning of the 20th century, particularly around Barnt Green.
- Work by the Bromsgrove Guild of Applied Arts, founded at the end of the 19th century which attracted craftsmen to the area from across Europe before it closed in the late 1960s.
- Structures and other evidence relating to the scythe industry in Belbroughton
- The significant number of parks and gardens of regional importance, identified in the Hereford and Worcester Gardens Trust, Survey of Parks and Gardens in Worcestershire<sup>2</sup>.

## **Selection Criteria**

To be considered for the local list each heritage asset should satisfy criteria 1 and one other criteria.

## 1 Age, Authenticity and Rarity

- Any heritage asset proposed to be considered for selection under any of these criteria the asset would need to have retained a significant and recognisable amount of its original form and fabric.
- If there are a number of examples of a particular asset the best examples in terms of their authenticity, should be selected for the Local Heritage List

## 2 Architectural Interest

This would include;

- Assets which can be attributed to nationally and locally important architects, designers, builders, gardeners or craftsmen, and illustrate a high quality of design or innovation. Locally important architects might include John Cotton and A V Rowe, as well as Birmingham Arts & Crafts architects such as Charles Bateman. Locally important craftsmen could include members of the Bromsgrove Guild or Birmingham Guild.
- Assets which illustrate distinctive artistic, craftsmanship, design, construction or landscaping qualities of interest. This might include a distinctive architectural style, or a good example stained glass or other decorative detailing,
- Assets which are a good example of a locally important building type (e.g Nailers Cottages).

<sup>&</sup>lt;sup>2</sup> A Survey of Historic Parks and Gardens in Worcester shire, Richard Lockett, Hereford and Worcester Gardens Trust. 2019

## **3 Historic Interest**

This would include;

- Assets which are associated with a locally important historic person, family or group
- Assets which illustrate a particular phase or period of local, social, religious, political or economic history (e.g nailers cottages or assets associated with the Chartist Movement at Dodford)
- Assets which are associated with a locally important historic event or movement.

## 4 Townscape/Villagescape/Landscape Interest

This would include;

- Assets which are locally important building types such as churches, chapels, schools and other distinctive features in the streetscape.
- Assets which are landmarks or features which make a positive contribution to the distinctive character of the area.

This page is intentionally left blank

## Appendix 1

# Modelling the Supply and Demand of Temporary Accommodation in Bromsgrove 2024/25

1. Summary

The purpose of the evaluation is to identify the contributing factors to the rapid increase in the use of Temporary Accommodation and associated costs in Bromsgrove and put in place a strategy for better meeting the needs of homeless households and reducing the burden on council budgets.

The analysis draws on a number of sources such as HClic returns, Lettings data from the LAHS, Data relating to the delivery of affordable housing.

The supply and demand for temporary accommodation model can be summarised as follows:

- Incoming placements into Temporary Accommodation
- Outgoing placements from Temporary Accommodation
- Anticipated Homelessness Placements for the coming year
- Increases in the supply of accommodation
- Net requirement for temporary accommodation 24/25

Overall, using this model we have worked on:

- 1. the supply level where the number of temporary accommodation units to meet the number of homeless TA was manageable and people were able to move through to permanent accommodation in a reasonable time
- 2. The increase in demand over the last three years and how this has also impacted on our ability to move people through TA.

We have identified that there needs to be a greater number of temporary accommodation units available to avoid excessive use of B&B; and that we need to increase the supply of permanent accommodation. We plan to achieve this by:

- Converting or purchasing 4 additional family units for Static Temporary Accommodation
- Piloting Block booking around 6 units of B&B for a 6 month period.
- Increasing the number of social housing lettings from existing stock to Priority band.
- Ensure all prevention options are considered in partnership with others such as the Basement mediation service, Sanctuary Scheme, Preventing Eviction panel with RP's.
- Increasing the supply affordable housing through our enabling role.

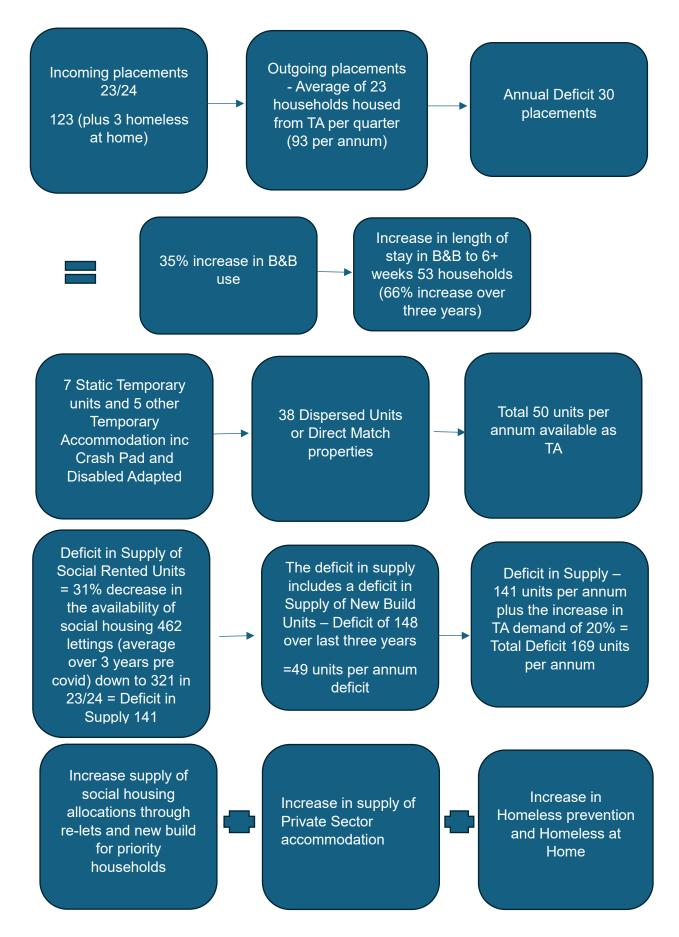
• Provide incentives to private landlords to enable greater access to the private sector.

We have been working with the specialist adviser at MHCLG to learn from good practice as almost 60 other local authorities are experiencing challenges in finding suitable temporary accommodation for the number of families presenting as homeless.

We have developed an action plan with MHCLG to identify additional areas of focus to reduce and manage our use of temporary accommodation and improve our pathway planning into more permanent accommodation, including making greater use of the private rented sector. We have also been advised to use an alternative descriptor to B&B for our shared temporary accommodation with three family rooms and access to their own bathrooms, but sharing a kitchen and lounge area for the purposes of HClic reporting.

The bdht Housing Options Team of 10 officers with decades of experience have held an 'away day' to focus on improving personal housing plans and the temporary accommodation referral form and creating a triage form to ensure that the service is proactive in its approach to homelessness.

## Summary of the Demand and Supply of Temporary Accommodation



The position regarding the limited supply of accommodation and the increasing demand from homeless households resulting in a reliance on temporary accommodation looks set to continue unless some significant interventions are put in place.

In order to avoid the excessive use of B&B the Council needs to increase the number of static temps and could do this by asking bdht to provide 4 additional family units or by the utilisation of homelessness grant for existing stock orcapital income (received due to the ad hoc sale of Low Cost Housing scheme properties) which could provide a contribution to bdht for the purchase of existing satisfactory dwellings (including flipping shared ownership) with a percentage claw back should they be sold. There is a need for these to be aimed at larger families and the capital reciepts could provide at least 6 family properties.

The budget for static temps for 24/25 is  $\pounds$ 53,704 when divided by 7 existing units the cost per unit per annum is  $\pounds$ 7,672. For an additional 4 units would require a revenue budget of  $\pounds$ 30,688 but would provide TA for around 3 households per unit per annum and would save the Council 6 weeks in B&B at a minimum of  $\pounds$ 50 per night ( $\pounds$ 2,100 per household multiplied by 12 households) is  $\pounds$ 25,200 per annum. Without additional static temporary accommodation it is unlikely that we will be able to meet the requirement to not have families in B&B for more than 6 weeks.

Block booking of good quality B&B could also provide a saving of  $\pounds 10 - \pounds 15$  per room per night. At  $\pounds 35$  per room per night for 6 months for 6 rooms this would require  $\pounds 38,220$  budget to enable to work with a provider and secure these units. This would save  $\pounds 16,380$  on the usual cost of  $\pounds 50$  per room for the same period ( $\pounds 54,600$ ). An alternative approach could involve using the some capital receipt and working with an RP or Spadesbourne Homes to invest and re-model an existing dwelling to provide these units at a nightly rate fee for occupation.

Social housing lettings made to those in Priority Band and Gold Plus Homeless accounted for an average of 32% of all lettings over the last three years of which could be increased through local lettings plans and increase properties made available to this cohort.

During 23/24 the Step Up Private Sector officer and bdht were able to place 16 households into the Private Rented Sector. The LHA rates were reviewed and increased by central government in April 2024 and could provide more opportunities to secure accommodation into the private sector for these households.

Year	Budget	Expenditure
2018/19	£12,387	£8,784.95
2019/20	£12,387	£11,837.24
2020/21	£12,387	£24,971.50

## Bed and Breakfast Spend

2021/22	£12,387	£19,311.49
2022/23	£12,387	£59,903.55
2023/24	£12,387	£87,441.26

The expenditure on B&B rose by 210% from 2021/22-2022/23 and then rose again by another 45% the following year.

This is in part due to an increase in placements in B&B, which increased from 34 in 22/23 to 46 in 23/24 which is a 35.29% increase. This is forecast to increase again in 2024/25 to 50 (8.7%). The aggregated difference between 2022/23 and 2025/26 is 47%. In addition, the length of stay is in TA overall is also increasing year on year suggesting that the supply of accommodation is an issue. With the number of households in TA for 6 + weeks being 2021/22 32, 2022/23 48 (50% increase) and 2023/24 53 (10% increase) overall a 66% increase over the whole period.

Whilst B&B costs per room have remained relatively static, there has been an increase of families in B&B, some of whom may require two rooms which also result in additional B&B costs.

The Council's hostel was decommissioned on the 17<sup>th</sup> August 2020 and whilst it was replaced with 7 static temporary accommodation units, the subsequent increase in B&B seems to indicate an adverse impact due to the loss of this accommodation, possibly due to it being less desirable than the static temps, though the extent of this negative impact is difficult to quantify.

Continuing with the status quo in dealing with homeless households is forecast below with and increase in both placements and costs.

#### Table 1

	Timeline	Values	Forecast
D <sup>Q</sup> D Discomente	21/22	35	
B&B Placements (incoming)	22/23	34	
(meening)	23/24	46	
	24/25		50
	25/26		55

#### Table 2

	Date Period	Values	Forecast
All TA Placements	21/22	70	
(incoming)	22/23	88	
	23/24	126	
	24/25		151
	25/26		179

#### Table 3 Cost of B&B

Period	Spend	Forecast
31/03/2019	£8,784.95	
31/03/2020	£11,837.24	
31/03/2021	£24,971.50	
31/03/2022	£19,311.49	
31/03/2023	£59,903.55	
31/03/2024	£87,441.26	
31/03/2025		£99,917.51
31/03/2026		£116,323.84

## Table 4 -Households with Children in TA by Duration

HOUSEHOLDS WITH CHILDREN - TA Placement ended, by duration	2021/22	2022/23	2023/24	3 Yea	ar Average	% increase from 21/22 to 23/24
Up to 7 Days	0	0	4	1	4%	N/A
8 - 21 Days (2 - 3 Weeks)	3	1	3	2	8%	0%
22 - 42 (3 - 6 Weeks)	5	3	7	5	16%	40%
43 - 84 Days (6 - 12 Weeks)	1	6	19	9	28%	1800%
85+ Days (Over 12 Weeks)	9	15	17	14	44%	89%
TOTAL:	18	25	50	31		

## Table 5 - Incoming Placements into TA

	2021/22	2022/23	2023/24	% difference		3 Year Average
Homeless Households owed a duty	216	384	347		61%	316

TA Placements made	70	88	126	80%	95
% Requiring TA	32%	23%	36%	13%	31%
43+ Days (6+weeks)	32	48	53	66%	44

The number of placements in TA has risen year on year since 2021/22. From 70 in 2021/22 to 88 in 22/23 (28.6% increase) and 126 in 23/24 (43.18% increase) and an increase of 80% over the whole period.

Use of B&B increased from 34 in 22/23 to 46 in 23/24 a 35.29%n increase.

The Housing Options Team with bdht have been working to ensure alternatives to temporary accommodation are fully explored, encouraging people where they can find their own temporary solutions. This was a successful approach for 19 households in 23/24. In addition, bdht are utilising Homeless at Home for those where remaining at home is safe and appropriate in the short term, and where they still achieve homeless priority through the housing register.

Where the increase in homeless households exceeds the available TA there is a reliance on B&B to meet needs. If we increase the number of static units and dispersed units by 35% and ensure that there is an increase in the supply of accommodation through social housing lettings, the private rented sector and new supply we may be able to reduce our reliance on B&B.

Table 6 - Households Placed in Temporary Accommodation and those who are
Homeless at Home

	Placed in TA	Homeless at Home	Total
2021/22	70	0	70
2022/23	88	0	88
2023/24	123	3	126

#### **Table 7 Outgoing TA Placements**

2021/22

TA Placement ending in quarter by duration	Q1	Q2	Q3	Q4	TOTAL:	
Up to 7 Days	2	4	1	2	9	13%
8 - 21 Days (2 - 3 Weeks)	2	2	2	5	11	16%
22 - 42 (3 - 6 Weeks)	6	2	4	3	15	22%

43 - 84 Days (6 - 12 Weeks)	1	1	4	6	12	18%
85+ Days (Over 12 Weeks)	5	10	2	3	20	30%
TOTAL:	16	19	13	19	67	
No. of households with more than 1 placement	1	1	0	2	4	6%

## Table 8 – Outgoing TA Placements 2022/23

TA Placement ending in quarter by duration	Q1	Q2	Q3	Q4	TOTAL:	
Up to 7 Days	2	2	2	3	9	12%
8 - 21 Days (2 - 3 Weeks)	3	4	2	0	9	12%
22 - 42 (3 - 6 Weeks)	3	0	2	6	11	14%
43 - 84 Days (6 - 12 Weeks)	2	4	5	8	19	25%
85+ Days (Over 12 Weeks)	7	8	7	7	29	38%
TOTAL:	17	18	18	24	77	
No. of households with more than 1 placement	1	0	0	1	2	3%

## Table 9 Outgoing TA Placements - 2023/24

TA Placement ending in quarter by duration	Q1	Q2	Q3	Q4	TOTAL:	
Up to 7 Days	4	5	1	2	12	13%
8 - 21 Days (2 - 3 Weeks)	5	3	4	2	14	15%
22 - 42 (3 - 6 Weeks)	4	2	6	2	14	15%
43 - 84 Days (6 - 12 Weeks)	7	5	7	3	22	24%
85+ Days (Over 12 Weeks)	4	8	7	12	31	33%
TOTAL:	24	23	25	21	93	
No. of households with more than 1 placement	5	2	5	1	13	14%

The length of stay is increasing year on year suggesting that supply of accommodation is an issue. With the number of households in TA for 6 + weeks being 2021/22 32, 2022/23 48 (50% increase) and 2023/24 53 (10% increase) overall a 66% increase.

	TA Placement ended, by duration	2021/22	2022/23	2023/24	3 Year	Average
	Up to 3 months (91 days)	2	2	3	2	21%
Outgoing TA	3 - 6 months (92 - 183 days)	5	7	4	5	47%
placements (homeless households) FAMILIES	6 - 9 months (184 - 274 days)	0	3	7	3	29%
IN STATIC TEMP	9 - 12 months (275 - 365 days)	0	0	1	0	3%
	12+ Months (366 days)	0	0	0	0	0%
	TOTAL:	7	12	15	11	
	Avg duration in days	112	142	177	144	

## Table 10 - The average length of stay of families in TA

On average 23 households were re-housed from TA per quarter, but there was a need to provide 31.5 households with temporary accommodation during that quarter which is a shortfall of 8.5 units per quarter.

## Table 11: Units of Temporary Accommodation Currently Available

7 Static Temps including 2 safe units of accommodation, 38 DU's, I disabled adapted static temp, 3 units Spring House prioritising domestic abuse)

Address	Client group	No of units	Facilities
Static Temporary accommodation	General needs	7	7 self contained multiple occupancy units (including two safe accommodation units)
New Rd Rubery	Disabled	1	1 bed self- contained Unit (adapted)
Crash Pad St Basils, New Rd, Aston Fields Bromsgrove	Priority for 16/17 year olds but can be used for vulnerable adults up to 23 years	1	1 self-contained unit
Dispersed Units in BDHT stock drawn down as required	General needs and older people	38	Various
Spring House Lickey End, Bromsgrove	Priority for domestic abuse hate crime etc	3	2 x 1 bed units plus 1 bedsit

## Table 12 Temporary Accommodation Rents and Charges

Address	9a, 9b, 9C	2 Ivy House	30 Kempton	171 Austin
	Springhouse		Court	Road
Rent	£104.04	£104.04	£102.20	£91.68
S/C	£7.06	£15.17	£10.70	£2.16
Ineligible Utilities	£27.50	£27.50	£27.50	£27.50
Total	£138.60	£147.75	£140.40	£121.34

Address	171a Austin Road	17 Finstall Road	31 Humphrey Avenue	340 Lyttleton Ave
Rent	£90.47	£129.95	£108.75	£98.24
S/C	£2.16	0	£2.00	£10.65
Ineligible Utilities	£27.50	£27.50	£27.50	£27.50
Total	£120.13	£157.45	£138.25	£136.39

Address	19 Talbot	Guest Room	B&B*	B&B*
	Road		1 Adult	2 Adult
Rent	£98.24	£70.00	£19.52	£20.14
S/C	£4.89			
Ineligible	£27.50	£22.48 Extra	Breakfast	Breakfast
Utilities		Care and	£3.10 Adult	£3.10 Adult
		Lifeline	£2.602 Child	£2.602 Child
Total	£103.63			

\*If more than 1 person and 1 room an additional 0.62p per person.

## Table 13 - Households Placed in Temporary Accommodation and those who areHomeless at Home

	Placed in TA	Homeless at Home	Total
2021/22	70	0	70
2022/23	88	0	88
2023/24	123	3	126

#### Table 14 - Social Housing Lettings 2023/24 (LAHS)

Previous 3 year average	20/21			
17/18-19/20		21/22	22/23	23/24
462	352	304	330	321

Prior to the Covid pandemic the Council would have ordinarily expected to see around 462 lettings per annum. The Covid pandemic meant that less people were able to move, and subsequently there have been less opportunities to move due to supply issues and cost of living issues.

Lettings Data:	2021/22	2022/23	2023/24	3 Year Ave	erage
Total Lettings Accepted	318	313	323	318	
BDHT	273	259	214	249	78%
Other	45	54	109	69	22%
To verified Homeless cases	93	109	104	102	32%
% of lettings allocated to Homeless Cases	29%	35%	32%	32%	32%
Of which:					
Priority	36	50	51	46	45%
Gold Plus	53	58	53	55	54%

# Table 15 - Percentage of lettings to Priority Band and Gold Plus Homeless.(Civica/Abritas Report Sept 2024)

The number of lettings to homeless households (who may or may not be in temporary accommodation) has increased by 12% over the last three years. The lettings to priority homeless who are more likely to have been in temporary accommodation has increased by 42% over the last three years.

## Table 16 - Direct Matches

36 direct matches were made in 23/24. There is no historical data to compare this to previous years and there are currently 6 Dispersed Units in use.

## Table 17 - New Units of Affordable Housing

2021/22	36
2022/23	9
2023/24	83
Grand	128
Total	

The affordable housing need is 92 properties per annum. The council has fallen short on this requirement and over the last 3 years this has resulted in a deficit of 148 affordable housing units from the 276 required in the HEDNA.

Bdht Estimated affordable housing completions within BDC for 2024/25:

Shared Ownership:	22
Social Rent:	64
Total:	86

This means that there will be another deficit of a further 6 properties for 24/25.

## BDHT stock

Bdht owns 4,236 properties (some of which are static temps and leaseholders).

55 maisonettes, 1972 Houses (53 one bed houses, 655 two beds, 1182 three beds, 80 four beds, two five beds. 1733 flats 468 bungalows, 8 bedsits.

## Table 18 - Reasons for Approach in Relief

Blank/Unkown         0.00         0%         0.00         0%           Departure from institution: Custody         0.00         0%         3.00         2%           Departure from institution: Hospital (general)         0.00         0%         0.00         0%           Departure from institution: Hospital (general)         0.00         0%         0.00         0%           Departure from institution: Hospital (general)         1.00         1%         0.00         0%           Domestic abuse - alleged perpetrator excluded         r         r         r         r           from property         2.00         2%         1.00         1%         Domestic abuse - victim         24.00         26%         30.00         23%           End of private rented tenancy - assured         shorthold tenancy         7.00         8%         24.00         19%           End of social rented tenancy         2.00         2%         3.00         2%         Eviction from supported housing         4.00         4%         0.00         0%           Eactin from supported housing         4.00         1%         0.00         0%         Eviction from supported housing         1.00         1%         8.00         6%           Eried for social rented tenancy         3	Reason for Loss of Settled Home (Relief Duty owed)	2021/22	21/22%	2022/23	22/23%	2023
Departure from institution: Hospital (general)         0.00         0%         0.00         0%           Departure from institution: Hospital (psychiatric)         1.00         1%         0.00         0%           Domestic abuse - alleged perpetrator excluded from property         2.00         2%         1.00         1%           Domestic Abuse - victim         24.00         26%         30.00         23%           End of private rented tenancy - assured shorthold tenancy         7.00         8%         24.00         19%           End of private rented tenancy - not assured shorthold tenancy         3.00         3%         0.00         0%           End of social rented tenancy         2.00         2%         3.00         2%           Eviction from supported housing         4.00         4%         0.00         0%           Friends no longer willing or able to accommodate         16.00         17%         30.00         23%           Friends no longer suitable due to disability / ill home no longer suitable due to disability / ill         1.00         1%         8.00         6%           Left HM Forces         0.00         0%         0.00         0%         0.00         0%           Non-racially motivated / other motivated violence or harrassment         2.00         2%         5						
Departure from institution: Hospital (psychiatric)         1.00         1%         0.00         0%           Domestic abuse - alleged perpetrator excluded from property         2.00         2%         1.00         1%           Domestic abuse - victim         24.00         26%         30.00         23%           End of private rented tenancy - assured shorthold tenancy         7.00         8%         24.00         19%           End of private rented tenancy - not assured shorthold tenancy         3.00         3%         0.00         0%           End of social rented tenancy         2.00         2%         3.00         2%           Eviction from supported housing         4.00         4%         0.00         0%           Eviction from supported housing         16.00         17%         30.00         23%           Friends no longer willing or able to accommodate         16.00         17%         30.00         23%           Home no longer suitable due to disability / ill health         1.00         1%         8.00         6%           Left HM Forces         0.00         0%         0.00         0%         0.00         0%           Non-racially motivated / other motivated violence or harrassment         2.00         2%         0.00         0%         0.00	Departure from insitution: Custody	0.00	0%	3.00	2%	
(psychiatric)         1.00         1%         0.00         0%           Domestic abuse - allegad perpetrator excluded         700         2%         1.00         1%           Domestic Abuse - victim         24.00         26%         30.00         23%           End of private rented tenancy - assured         7.00         8%         24.00         19%           End of private rented tenancy - not assured         3.00         3%         0.00         0%           End of social rented tenancy         3.00         3%         0.00         0%           Eviction from supported housing         4.00         4%         0.00         0%           Exiction from supported housing         4.00         4%         0.00         0%           Friends no longer willing or able to         accommodate         16.00         17%         8.00         6%           Left HM Forces         0.00         0%         0.00         0%         0.00         0%           Left Institution with no accommodation         available         2.00         2%         5.00         4%           Non-racially motivated / other motivated         2.00         2%         5.00         4%           Other         15.00         16%         0.00	Departure from institution: Hospital (general)	0.00	0%	0.00	0%	
from property         2.00         2%         1.00         1%           Domestic Abuse - victim         24.00         26%         30.00         23%           End of private rented tenancy - assured         shorthold tenancy         7.00         8%         24.00         19%           End of private rented tenancy - not assured         shorthold tenancy         3.00         3%         0.00         0%           End of social rented tenancy - not assured         3.00         3%         0.00         0%           Exiction from supported housing         4.00         4%         0.00         0%           Earnily no longer willing or able to         accommodate         3.00         3%         10.00         8%           Home no longer suitable due to disability / ill         health         1.00         1%         8.00         6%           Left HM Forces         0.00         0%         0.00         0%         0.00         0%           Left Istitution with no accommodation         2.00         2%         0.00         0%         0.00         0%           Non-racially motivated / other motivated         2.00         2%         5.00         4%         0%         0%         0%         0%         0%         0%         0%		1.00	1%	0.00	0%	
End of private rented tenancy - assured         7.00         8%         24.00         19%           End of private rented tenancy - not assured         shorthold tenancy         3.00         3%         0.00         0%           End of social rented tenancy         2.00         2%         3.00         2%           Eviction from supported housing         4.00         4%         0.00         0%           Family no longer willing or able to         accommodate         16.00         17%         30.00         23%           Friends no longer willing or able to         accommodate         3.00         3%         10.00         8%           Home no longer suitable due to disability / ill         nealth         1.00         1%         8.00         6%           Left HM Forces         0.00         0%         0.00         0%         0.00         0%           Mortgage repossession         0.00         0%         0.00         0%         0.00         0%           Non-racially motivated / other motivated         2.00         2%         5.00         4%           Other         15.00         16%         0.00         0%         1%           Reacially motivated / other motivated violence or harrassment         0.00         0%         1.	<b>e</b>	2.00	2%	1.00	1%	
shorthold tenancy         7.00         8%         24.00         19%           End of private rented tenancy - not assured         3.00         3%         0.00         0%           End of social rented tenancy         2.00         2%         3.00         2%           Eviction from supported housing         4.00         4%         0.00         0%           Family no longer willing or able to         accommodate         16.00         17%         30.00         23%           Friends no longer willing or able to         accommodate         3.00         3%         10.00         8%           Home no longer suitable due to disability / ill         health         1.00         1%         8.00         6%           Left HM Forces         0.00         0%         0.00         0%         1.00         1%           Non-racially motivated / other motivated         2.00         2%         0.00         0%           Non-racially motivated / other motivated         2.00         2%         5.00         4%           Other         15.00         16%         0.00         0%         1.00         1%           Recially motivated / other motivated violence or harrassment         0.00         0%         1.00         1%         0.00         <	Domestic Abuse - victim	24.00	26%	30.00	23%	
shorthold tenancy         3.00         3%         0.00         0%           End of social rented tenancy         2.00         2%         3.00         2%           Eviction from supported housing         4.00         4%         0.00         0%           Family no longer willing or able to         accommodate         16.00         17%         30.00         23%           Friends no longer willing or able to         accommodate         3.00         3%         10.00         8%           Home no longer suitable due to disability / ill health         1.00         1%         8.00         6%           Left HM Forces         0.00         0%         0.00         0%           Left institution with no accommodation available         2.00         2%         0.00         0%           Mortgage repossession         0.00         0%         0.00         0%         0.00         0%           Non-racially motivated / other motivated         violence or harrassment         2.00         2%         5.00         4%           Other         15.00         16%         0.00         0%         1%           Property disrepair         3.00         3%         1.00         1%           Reationship with partner ended (non-violent breakdown) </td <td></td> <td>7.00</td> <td>8%</td> <td>24.00</td> <td>19%</td> <td></td>		7.00	8%	24.00	19%	
Exiction from supported housing         4.00         4%         0.00         0%           Family no longer willing or able to accommodate         16.00         17%         30.00         23%           Friends no longer willing or able to accommodate         3.00         3%         10.00         8%           Home no longer suitable due to disability / ill health         1.00         1%         8.00         6%           Left HM Forces         0.00         0%         0.00         0%           Left Institution with no accommodation available         2.00         2%         0.00         0%           Non-racially motivated / other motivated         2.00         2%         0.00         0%           Non-racially motivated / other motivated         2.00         2%         5.00         4%           Other         15.00         16%         0.00         0%         1%           Recially motivated / other motivated violence or harrassment         0.00         0%         1.00         1%           Relationship with partner ended (non-violent breakdown)         6.00         7%         12.00         9%           Required to leave accommodation provided by Home Office as asylum support         1.00         1%         0.00         0%	•	3.00	3%	0.00	0%	
Family no longer willing or able to         accommodate       16.00       17%       30.00       23%         Friends no longer willing or able to         accommodate       3.00       3%       10.00       8%         Home no longer suitable due to disability / ill             health       1.00       1%       8.00       6%          Left HM Forces       0.00       0%       0.00       0%         Left institution with no accommodation       2.00       2%       0.00       0%         Available       2.00       2%       0.00       0%         Mortgage repossession       0.00       0%       0.00       0%         Non-racially motivated / other motivated       2.00       2%       5.00       4%         Other       15.00       16%       0.00       0%         Property disrepair       3.00       3%       1.00       1%         Recially motivated / other motivated violence or harrassment       0.00       0%       1.00       1%         Relationship with partner ended (non-violent breakdown)       6.00       7%       12.00       9%         Required to leave accommodation provided by Home Office as asylum support	End of social rented tenancy	2.00	2%	3.00	2%	
accommodate         16.00         17%         30.00         23%           Friends no longer willing or able to accommodate         3.00         3%         10.00         8%           Home no longer suitable due to disability / ill health         1.00         1%         8.00         6%           Left HM Forces         0.00         0%         0.00         0%           Left institution with no accommodation available         2.00         2%         0.00         0%           Mortgage repossession         0.00         0%         0.00         0%           Non-racially motivated / other motivated violence or harrassment         2.00         2%         5.00         4%           Other         15.00         16%         0.00         0%         1%           Property disrepair         3.00         3%         1.00         1%           Relationship with partner ended (non-violent breakdown)         6.00         7%         12.00         9%           Required to leave accommodation provided by Home Office as asylum support         1.00         1%         0.00         0%	Eviction from supported housing	4.00	4%	0.00	0%	
accommodate         3.00         3%         10.00         8%           Home no longer suitable due to disability / ill         1.00         1%         8.00         6%           Left HM Forces         0.00         0%         0.00         0%           Left institution with no accommodation         2.00         2%         0.00         0%           Mortgage repossession         0.00         0%         0.00         0%           Non-racially motivated / other motivated         2.00         2%         5.00         4%           Other         15.00         16%         0.00         0%           Property disrepair         3.00         3%         1.00         1%           Reacially motivated / other motivated violence or harrassment         0.00         0%         1.00         1%           Relationship with partner ended (non-violent breakdown)         6.00         7%         12.00         9%           Required to leave accommodation provided by Home Office as asylum support         1.00         1%         0.00         0%	accommodate	16.00	17%	30.00	23%	
health         1.00         1%         8.00         6%           Left HM Forces         0.00         0%         0.00         0%           Left institution with no accommodation available         2.00         2%         0.00         0%           Mortgage repossession         0.00         0%         0.00         0%           Non-racially motivated / other motivated         violence or harrassment         2.00         2%         5.00         4%           Other         15.00         16%         0.00         0%         1%           Property disrepair         3.00         3%         1.00         1%           Racially motivated / other motivated violence or harrassment         0.00         0%         1.00         1%           Relationship with partner ended (non-violent breakdown)         6.00         7%         12.00         9%           Required to leave accommodation provided by Home Office as asylum support         1.00         1%         0.00         0%	accommodate	3.00	3%	10.00	8%	
Left institution with no accommodation available2.002%0.000%Nortgage repossession0.000%0.000%Non-racially motivated / other motivated2.002%5.004%violence or harrassment2.002%5.004%Other15.0016%0.000%Property disrepair3.003%1.001%Racially motivated / other motivated violence or harrassment0.000%1.001%Relationship with partner ended (non-violent breakdown)6.007%12.009%Required to leave accommodation provided by Home Office as asylum support1.001%0.000%		1.00	1%	8.00	6%	
available2.002%0.000%Mortgage repossession0.000%0.000%Non-racially motivated / other motivated2.002%5.004%Other15.0016%0.000%Property disrepair3.003%1.001%Racially motivated / other motivated violence or harrassment0.000%1.001%Relationship with partner ended (non- violent breakdown)6.007%12.009%Required to leave accommodation provided by Home Office as asylum support1.001%0.000%	Left HM Forces	0.00	0%	0.00	0%	
Non-racially motivated / other motivatedviolence or harrassment2.002%5.004%Other15.0016%0.000%Property disrepair3.003%1.001%Racially motivated / other motivated violence or harrassment0.000%1.001%Relationship with partner ended (non- violent breakdown)6.007%12.009%Required to leave accommodation provided by Home Office as asylum support1.001%0.000%		2.00	2%	0.00	0%	
violence or harrassment2.002%5.004%Other15.0016%0.000%Property disrepair3.003%1.001%Racially motivated / other motivated violence or harrassment0.000%1.001%Relationship with partner ended (non- violent breakdown)6.007%12.009%Required to leave accommodation provided by Home Office as asylum support1.001%0.000%	Mortgage repossession	0.00	0%	0.00	0%	
Property disrepair3.003%1.001%Racially motivated / other motivated violence or harrassment0.000%1.001%Relationship with partner ended (non- violent breakdown)6.007%12.009%Required to leave accommodation provided by Home Office as asylum support1.001%0.000%		2.00	2%	5.00	4%	
Racially motivated / other motivated violence or harrassment0.000%1.001%Relationship with partner ended (non- violent breakdown)6.007%12.009%Required to leave accommodation provided by Home Office as asylum support1.001%0.000%	Other	15.00	16%	0.00	0%	
harrassment0.000%1.001%Relationship with partner ended (non- violent breakdown)6.007%12.009%Required to leave accommodation provided by Home Office as asylum support1.001%0.000%	Property disrepair	3.00	3%	1.00	1%	
violent breakdown)6.007%12.009%Required to leave accommodation provided by Home Office as asylum support1.001%0.000%		0.00	0%	1.00	1%	
Home Office as asylum support1.001%0.000%		6.00	7%	12.00	9%	
7 11		1.00	1%	0.00	0%	
		92.00				1

## **Reasons for Approach in Relief**

The highest reasons for approach is from victims/survivors of Domestic Abuse. The Domestic Abuse Act 2021 has provided an improved response to those victims and survivors of domestic abuse requiring accommodation. The investment in a specialist officer and support service has seen the number of domestic abuse cases rise due to better identification of cases with many households accessing from out of area such as Birmingham and Dudley, both of which border the Bromsgrove District Council boundary.

The second highest reason for approach is being asked to leave by family and friends. It would be helpful to explore whether there are more opportunities to support these individuals and families to remain at home for longer. A consultation piece around this could identify the triggers for this and help to direct prevention funding to reduce these numbers.

#### **Other Emerging Pressures**

The Asylum Seeker Dispersal Scheme will require Bromsgrove to provide more housing for asylum seekers and asylum claims are being assessed and eligibility decisions are being made which will put more pressure on services.

#### Access to the Private Rented Sector

Local Housing Allowance Rates were increased in April 2024 which may enable more households who rely on benefits or are on low incomes, to access this tenure.

	Worcs I	North	Birming	ham	Black C	ountry	Solihull	1
	WEEKL Y	MONTHL Y	WEEKL Y	MONTHL Y	WEEKL Y	MONTHL Y	WEEKL Y	MONTHL Y
Share d	75.91	328.94	78.61	340.64	73.64	319.11	94.93	411.36
1 bed	118.52	513.59	159.95	693.12	113.92	493.65	161.10	698.10
2 bed	149.59	648.22	172.60	747.93	143.84	623.31	189.86	822.73
3 bed	172.60	747.93	189.86	822.73	172.60	747.93	230.14	997.27
4 bed	228.99	992.29	253.15	1096.98	212.88	922.48	316.44	1371.24

#### Table 19 - LHA Rates

## Savings on Storage

There are further savings that could be made by not furnishing TA. This could lead to a saving on storage and only by exception providing furniture – eg beds from IKEA and other furniture from NewStarts. Otherwise allowing households to take their own furniture rather than using storage.

Storage budget is £3,500 and in 23/24 £16,320 was spent on storage. The income is included in the rent collection process by bdht and currently cannot be offset against the spend. This system of accounting is being reviewed and improved.

## Link to LGA report

https://inews.co.uk/news/more-council-bankruptcies-fear-temporary-housing-costsbillion-3135919

## Table 20 - UK Housing Crisis Data

### The housing crisis in numbers

	2004	2024
Backlog of households who need homes	950,000	3.7 million
Young adults (age 20 to 35) living with parents	11.7 million (22%)	12.9 million (28%)
Proportion of households (age 25 to 34) owning their own home	58.60%	44.70%
Proportion of all households owning their own home	70.70%	64.80%
Proportion of households privately renting	11%	19%
Ratio of median house prices to median earnings	5.1	8.3
Average price of a home	£192,000	£360,000
Average age of a first-time buyer	31.4	33.5
Households in temporary accommodation (such as hostels)	94,000	113,000
Overcrowded households	486,000 (2.4%)	708,000 (2.9%)

Table: The Times and The Sunday Times • Source: HBF, ONS, MHCLG

## Action Plan

## Bromsgrove Temporary Accommodation Action Plan 2024

	Action	Outcome	Benefits	Ownership	Timescales
1.	Increase Static Temps by 4 units either from existing bdht stock or the purchase of existing satisfactory dwellings form the open market.	4 additional Static Temp Units	Better quality accommodation for families and reduced B&B costs to the Council.	Strategic Housing/bdht	Dec 2025
2.	Increase the supply of accommodation through enabling more new build and flipping shared ownership.	Additional supply of family accommodatio n available to homeless households	Swifter move through TA and into permanent accommodation for households.	Strategic Housing/bdht	Dec 2005
3.	Increase the number of social rented properties let to homeless families by agreement with bdht and the use of Local Lettings Plans.	Increase in accommodatio n available for homeless households.	Swifter move through TA and into permanent accommodation for households	Strategic Housing/bdht	March 2025
4.	Review and improve Personal Housing Plans	To improve these plans for households to understand housing pressures and look at other	Better understanding of housing supply issues and alternative tenures	Bdht Housing Options Team	Sept 2024

Page 104

5.	Review and improve Temporary Accommodation Referral form and process to ensure sign off by Temporary Accommodation Officer for any placements.	housing options. Ensure temporary accommodatio n is used as a last resort where other suitable housing is available.	Reduce number of households requiring Temporary Accommodation	Bdht Housing Options Team	Sept 2024
6.	Provide a triage form for reception to utilise to prioritise approaches and ensure that opportunities to prevent and relieve homelessness are maximised.	Understand presenting needs and proactively supporting households to understand the process and work to find solutions from day one.	Reduce the number of households requiring temporary accommodation and acting quickly to prevent homelessness from occurring wherever possible.	Bdht Housing Options Team	Sept 2024
7.	Consider pilot block booking 6 B&B units for a 6 month period to achieve a better daily rate.	Improved B&B offer and reduced cost to the Council	Better B&B accommodation with cooking facilities for families and reduced costs for the Council.	Strategic Housing/bdht	March 2025

8.	Learn from Homes 4 Ukraine and improve Access	Additional	Swifter move	Strategic	Dec 2024
	to PRS by working more pro-actively with	supply of	through TA and	Housing/bdht	
	landlords.	family	into permanent		
		accommodatio	accommodation		
		n available to	for households		
		homeless			
		households			
9.	Increase Spend to Save budget to support	BDC to	More housing	Strategic Housing	Dec 2024
	households into the private sector including lodging	provide	options		
	to provide deposits and rent in advance.	additional HPG	available.		
10.	Continue to promote Sanctuary Scheme to	Reduction in	Households are	Strategic	Sept 2024
	victims/survivors of domestic abuse, where safe to	Homelessness	able to remain	Housing/bdht	
	do so.	due to	at home and		
		Domestic	retain support		
		Abuse	and social		
			networks.		
			Children are		
			able to remain		
			in school.		
11.	Create Affordable Housing Development Group	Additional	Swifter move	Strategic Housing	Sept 2024
	with Planning. Legal and Finance to create a	supply of	through TA and		
	greater understanding of supply and demand	family	into permanent		
	issues and work jointly towards improving supply.	accommodatio	accommodation		
		n available to	for households		
		homeless			
		households	0.14		<b>D</b> 000 (
12.	Work with RP's to ensure that supply of affordable	Additional	Swifter move	Strategic	Dec 2024
	housing is increased particularly in respect of	supply of	through TA and	Housing/bdht	
	larger family houses.	family	into permanent		
		accommodatio	accommodation		
		n available to	for households		

		homeless households			
13.	Work pro actively with Spadesbourne Homes to access accommodation for those who are working or able to afford private rents.	Additional supply of family accommodatio n available to homeless households	Swifter move through TA and into permanent accommodation for households	Strategic Housing/bdht	Sept 2024
14.	Consider Private Sector Leasing Opportunities that present to the Council	Additional supply of family accommodatio n available to homeless households	Swifter move through TA and into permanent accommodation for households	Strategic Housing	Dec 2024
15.	Continue to support Homelessness Prevention Services.	Homeless is prevented wherever possible.	Fewer households becoming homeless.	Strategic Housing/bdht	Sept 2024
16.	Hold regular RP Homeless Prevention Panel meetings	Work with RP's to prevent eviction and avoid homelessness wherever possible.	Fewer households becoming homeless.	Strategic Housing/bdht	March 2025
17.	Continue to encourage more households to remain homeless at home	Work with households to utilise Homeless at Home whilst	Fewer households becoming homeless.	bdht	Sept 2024

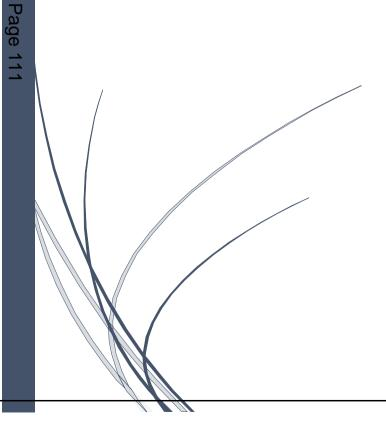
10		retaining their homeless banding on the housing register.	F		D 0004
18.	Utilising YPPW and trained mediators with Basement project for young people to support them to remain in their home where it is safe and appropriate for them to do so.	Work with young people to help them to remain at home where it is safe and appropriate for them to do so.	Fewer households becoming homeless.	Bdht and partners	Dec 2024
19.	Ensure that support is in place for all clients where they need it either through 360 support, Basement or Rooftop specialist support for Domestic Abuse	Help households to sustain accommodatio n where it is appropriate and safe for them to do so. Help to achieve planned moves into alternative accommodatio n where possible.	Fewer households becoming homeless. Using the Housing Allocations Policy to support access to affordable housing wherever possible.	Bdht, Basement Project, Rooftop.	Ongoing
20.	Carry out research into why people are being asked to leave by family and friends and what measures might have prevented or delayed this.	Understand the causes of homelessness	Fewer households	R&I Officer and partners	March 2025

		better from this	becoming		
		cohort.	homeless		
21.	Utilise HClic and Housing Register Data to monitor	Ensure that	A continual	Strategic Housing	Dec 2024
	success	regular	review process		
		monitoring is in	is in place to		
		place to review	keep track of		
		the success of	homelessness		
		this action	and the use of		
		plan.	TA.		

This page is intentionally left blank

Updated November 2024

# Bromsgrove District Council Carbon Reduction Strategy & Action Plan V6.1



### Contents

Background & Introduction
Our Key Successes and Top Five Future Actions
Commitment & Integration
Commitment & Integration
Community Engagement & Communication
Co – benefits
Equality, Diversity & Inclusion
Education skills and training
Governance, Development & Funding
Low Carbon Economy
Measuring and setting emissions targets
Mitigation & Adaptation
Waste & Recycling 16
Action Plan – measures with quantified savings
Action Plan – measures without quantified savings

### Background & Introduction

Globally, governments have committed to keep within a 1.5°C increase in temperature to avoid catastrophic impacts from climate change. UK Government has committed to Net Zero by 2050. Local authorities (LA) are key in taking and influencing action on climate change due to the services they deliver, their regulatory functions, strategic functions, procurement powers and responsibilities as major employers. Evidence supports that Bromsgrove District Council should make carbon reduction key to what it does as a Council to support national, regional & local targets. Currently the carbon emissions associated with Worcestershire are approximately 2.5 million tonnes, the district of Bromsgrove is responsible for 669,200 tonnes of this and the Council, with emissions of 818 tonnes, seeks to play its part in the reduction of these figures.

Bromsgrove District Council declared a climate emergency in 2019. On declaration of a climate emergency, an LA is affirming that it will place the Climate Emergency at the centre of its decision-making process. LAs are then expected to develop carbon reduction targets and action plans to assist in the reduction of carbon emissions, from their own council functions and using their sphere of influence.

Our thanks go to Alex Pearson from Nottingham City Council and the Midlands Net Zero Hub for his support and work authoring this document.



This plan will be refreshed every 3 years and reviewed annually.

Progress against targets will be reviewed twice a year.

50% reduction in carbon dioxide emissions by 2030

Net Zero by 2040

Sue Hanley Chief Executive Councillor Bernard McEldowney Portfolio Holder for Climate Change

genda Item 12¢

### Our Key Successes and Top Five Future Actions

#### Key successes:

Measure	Estimated annual saving in tonnes CO <sub>2</sub>	Service area
Office for Low Emission Vehicles (OLEV) funded electric taxi and public charging infrastructure scheme - Carbon savings for the wider area, beyond council operations.	126	All service areas
Bromsgrove Zero Carbon District Heat Network feasibility study - no emission savings from this stage, these will come when the project is built out.	n/a	Community & Housing Services
Low carbon heating & Solar PV project at the Artrix Centre.	100	Legal, Democratic & Property Services
Purchase of 100% Green Electricity for the Council.	98	Finance and Customer Services
First delivery of HVO low carbon fuel for Council diesel fleet.	50	Environmental Services
Total Estimated annual CO₂ savings (These are already included in the current net zero target)	374	

#### Top five future actions:

**3 |** P a g e

Measure	Estimated annual saving in tonnes CO <sub>2</sub>	Service area	Target Completion Date / Review Date
Assess further low carbon fleet fuel options.	349	Environmental Services	Review Spring 2023, completion of fuel switch 2040
Seek commercial partners to build out the Bromsgrove District Heat Network.	100	Community & Housing Services	Initial meeting to be held with Green Heat Networks Fund by Dec 2022
Support Bromsgrove District Housing Trust to apply for funding to improve efficiency of housing stock.	n/a (however, 50 saving for the District of Bromsgrove)	Community & Housing Services	01/06/2023 for completion of some funded schemes
Set up a rolling programme of works to improve energy efficiency/ renewable generation in the buildings with the highest consumption.	48	Legal, Democratic & Property Services	Ongoing - October 2022 for the next applications to the Salix funding scheme
Implement Recommendations of the 2020 Energy Saving Trust report into decarbonising the Council's transport fleet including staff mileage and travel plans across all service areas.	36	Transformation & Organisational Development Service /All service areas.	2025 to review progress.
Total estimated annual CO <sub>2</sub> savings (these will count towards the net zero target)	533		

### Commitment & Integration

**Background:** The Council is committed to carbon reduction through its declaration of a climate emergency in 2019. Our commitment to reducing our carbon emissions and influencing the reduction of local carbon emissions goes hand in hand with the 'net zero by 2050' target set by the UK Government. As a Council we feel that net zero by 2040 is achievable - a goal that requires us and all sectors to pull together to achieve.

What are we currently doing? We have embarked on a journey of delivering Carbon Literacy Training to our staff and councillors and this will put climate action into the hands of everyone and can deliver between 5-15% real carbon savings per individual. Each of the Council's service areas has contributed to this plan in order to produce 'carbon reduction pathways'. Through this approach carbon reduction will become 'business as usual' and truly embedded throughout the organisation. Each service area in Bromsgrove District Council has been involved in the formulation of this plan and are committed to delivering the actions in the implementation plan.

What further actions are we going to take? This plan will be our route map to 'net zero' for our internal activities. It will also highlight where we are trying to influence the reduction of carbon emissions from other places outside the Council's activities.

The views of residents and partners are reflected in this plan, and they have helped to shape the actions that we are going to take. We are committed to considering the environmental impact of our decisions as a Council at every stage.

Our implementation plan (forming part of this strategy) will deliver real and quantifiable carbon reductions. This strategy will be monitored twice yearly by the Cabinet Advisory Group within the Council with annual progress being sent to the Cabinet. Key to the delivery of this strategy is the integration of plan objectives and targets with every aspect of Council service delivery. To this end a collaborative approach involving all heads of service and their teams has been taken. We will link this strategy to corporate performance indicators and provide a specific 'project based' focus for the Council.

#### **Partnership Working**

**Background:** In order to deliver the action plan, it is vital that we work closely with partners, in order to reduce the carbon emissions of the district as a whole. The Council's own emissions are a small part of the overall figure, and it is important that we use our sphere of influence to encourage others to address their own emissions. Shared learning is a powerful tool to enable carbon reduction and the Council can both learn from and influence a wide range of stakeholders across the district including Parish Council's. The Council can also benefit from partnership working with the county, bordering local authorities, neighbouring District Council's, regional and national organisations by seeking out and engaging the support that may be available.

What are we currently doing? We currently work closely on a district level with partners such as:

- 'Everyone Active' who run our sports and leisure facilities.
- Worcestershire County Council to ensure that homes and businesses can benefit from the advice and grants that are made available through the Sustainability Team.
- Joint Worcestershire and Herefordshire Waste Partnership group working towards waste reduction and better waste management across the county.
- Worcestershire Regulatory Services to promote Electric Taxis through the licensing system.
- Local Enterprise Partnership (LEP) and some of the targets set in this strategy reflect the LEP Energy Strategy of 2019.
- Midlands Net Zero Hub on several carbon reduction projects (some of which form part of the action plan),
- The West Midlands Combined Authority, and Sustainability West Midlands.
- The Energy Saving Trust to look at carbon reduction options across our vehicle fleet.

What further actions are we going to take?

Action	Estimated annual CO <sub>2</sub> saving where applicable	By when
Attend monthly sustainability officers group meetings, organised through the County Council in order to share learning.	n/a	Ongoing
Investigate opportunities for carbon reduction with our suppliers and delivery partners.	n/a	Ongoing
Ensure that our Carbon Reduction Strategy is in line with the other Worcestershire district Councils by reviewing plans annually	n/a	Ongoing - annually
Work with Worcestershire Regulatory Services to investigate how we might develop a Street Trading Policy to encourage low carbon and sustainable trades to operate in the local area.	n/a	2024
We will also continue to explore options with Worcestershire County Council and local businesses to encourage walking and cycling to work.	n/a	Ongoing

vgenda Item

### **Community Engagement & Communication**

**Background:** The residents of Bromsgrove have expressed a wish for their Council to address the climate emergency and lead the way through carbon reduction. A recent survey indicated that 92% of residents are concerned about climate change and the impact it is having and 87% told us that dealing with climate change should be a key priority for the Council.

#### What are we currently doing?

- Carbon reduction has a dedicated webpage on the Council's website and there is consistent messaging around waste and recycling.
- Community engagement events are held regularly on a diverse range of subjects relating to energy, waste and environment.
- The Green Fair and 'fun-day' is a key event to communicate the message of a low carbon future to the wider community and 2022 sees the return of this popular event in Sanders Park.
- Within the Council an electronic internal staff newsletter has regular features relating to carbon saving projects that staff should be aware of.

#### What further actions are we going to take?

Action	Estimated annual CO <sub>2</sub> saving where applicable	By when
All service areas to have email footers promoting carbon saving and resource reduction.	n/a	April 2023
Update our website more regularly with news on carbon reduction in addition to regular e-mail newsletters and a refreshed social media policy.	n/a	Quarterly updates - ongoing
Develop a Communications Plan to promote biodiversity and land management actions within the authority.	n/a	Ongoing
Work with Bromsgrove District Housing Trust (BDHT) to apply for funding to ensure that their housing stock is as efficient as possible – taking carbon saving to the heart of the community.	n/a	Ongoing – continuation of applications to various government funding streams
Include energy efficiency advice in 'tenant packs' for householders in addition to information on waste and recycling.	n/a	Ongoing – development of leaflet for pack
Examine opportunities to make the best use of the Green Fair to communicate the carbon & waste reduction message	n/a	Ongoing

### Co – benefits

**Background:** Co-benefits can be described as an additional outcome linked to a carbon reduction action. An example could be cleaner air in a town centre as a benefit of the adoption of zero emission vehicles, or financial benefits accruing to the Council as a result of energy efficiency measures. Co-benefits can also be related to habitat creation and improved access to existing green spaces, development of the low carbon economy, skills and training or job creation and retention.

What are we currently doing? We are making use of our open spaces to promote health and well-being through 'social prescribing' in order to lift levels of physical activity. We are also part of a 'Cultural Compact' with Heart of England Forest to ensure that woodland activities such as tree planting leverage the maximum benefit. The Council has recently completed a Government funded programme to install chargers for electric taxis, an important co-benefit of this will be cleaner air in the Town Centre as a result of zero emission vehicles.

Action	Estimated annual CO <sub>2</sub> saving where applicable	By when
We will continue to evaluate the most appropriate size and	n/a	Ongoing
location of electric vehicle charge points, in order to enhance air quality in the district.		
The Council will examine the type of fuel used in its fleet vehicles in order to build on work commissioned from the Energy Savings Trust to assess the current fleet and provide	349	Ongoing – long term options to be considered when current trial of vegetable oil based fuel is concluded in 2023
guidance.	n/a	Orașina
The Council will also look to use a standardised method of assessing co-benefits to help inform investment decisions in the future.	nya	Ongoing
Work with the Growth Hub to signpost businesses to available funding in order to stimulate and grow the green economy within the district of Bromsgrove.	n/a	Meeting between economic development team and Growth Hub to be arranged by April 2023
Cross reference Leisure and Culture Strategy with this document to assess scope for further decarbonisation projects.	n/a	Ongoing

#### What further actions are we going to take?

### Equality, Diversity & Inclusion

**Background:** Carbon reduction and social justice have historically gone hand in hand in support of the United Nations sustainable development goals. Green spaces are open to all residents and facilities will continue to be improved. Through joint working with BDHT, it will be ensured that low carbon technologies and energy saving will not be the privilege of a select few.

What are we currently doing? As an employer and deliverer of services, Bromsgrove District Council has stated in its Equality Strategy 2022-2026 that it is committed to eliminate unlawful discrimination, promoting equal opportunities and fostering good relations between people from all communities.

What further actions are we going to take? Bromsgrove District Council will ensure that where funding is available to support green entrepreneurs from all backgrounds, it will be effectively applied.

Action	Estimated annual CO <sub>2</sub> saving where applicable	By when
Align our Equality Strategy with the United	n/a	2026
Nations sustainable development goals when the		
review occurs in 2026.		
We will work with local training providers to	n/a	Ongoing
ensure that opportunities in the green economy		
are available to all.		
Bromsgrove District Council will ensure that	n/a	Ongoing
where funding is available to support green		
entrepreneurs from all backgrounds, it will be		
effectively applied.		

#### **Ecological Emergency**

**Background**: The natural environment is vital to the health and wellbeing of society and provides 'eco system services' to regulate our environment, produce clean air and pollinate our crops. An ecological emergency is when the natural environment has been damaged and the ability to provide 'eco system services is reduced'. The ecological and climate emergencies are linked. Significant carbon dioxide emissions are caused by land use change, which is also a key driver for ecological loss. The interdependencies between the species in the natural world are not all fully understood and it is vital that we act to protect biodiversity on a local, national, and global level. The Council perceive the Climate and Ecological Emergencies are intrinsically linked and therefore in the adoption of this strategy and action plan, the Council is addressing the ecological emergency through the same route maps in this document.

The district of Bromsgrove contains several areas of land ranked moderate to high value for conservation and wildlife for e.g Lickey, Waseley and Clent Hills which are important safeguarded heathlands. Corridors of land linking these areas are also important for the ecology of the area. In areas where the public has access, co-benefits such as improved health and well- being should be considered, and opportunities explored.

What are we currently doing? Bromsgrove District Council works closely with Worcestershire County Council to manage sites for wildlife where possible. Currently we are implementing new management techniques for road verges in certain agreed areas, this allows native species to flourish and set seed, whilst providing a useful wildlife corridor and habitat for pollinators. The Council has been communicating this policy through a dedicated webpage, in order to keep the public informed.

Action	Estimated annual CO <sub>2</sub> saving where applicable	By when
The Council will develop a Communications Plan to promote biodiversity and land management actions within the authority.	n/a	Ongoing
In partnership with Worcestershire County Council, a survey of suitable sites is ongoing to identify sites that are suitable for wildlife. This includes the possible expansion of the wild verges policy and ensure that new developments include biodiversity net gain, including for example pollinators in parks and Council owned open spaces.	n/a	Ongoing
Investigate the use of urban space for living walls and investigate opportunities for local carbon offsetting through tree planting and habitat creation.	n/a	Ongoing
Where landscapes and habitat areas are managed by the Council, we will look to eliminate petrol powered hand tools such as strimmers and chainsaws as soon as is practicable.	n/a	Ongoing

#### What further actions are we going to take?

### Education skills and training

**Background:** High quality jobs in the growing 'clean tech' sector will ensure that the district of Bromsgrove remains an attractive place for people to live and work. It is vital that we support our further education establishments to deliver high quality vocational training to our young people and those who wish to retrain for roles in the 'Low carbon economy'. The Heart of Worcestershire College has a campus in Bromsgrove and there are opportunities for local companies to provide apprenticeship places through national, regional, and county wide schemes.

#### What are we currently doing?

- We are working with the Midlands Net Zero Hub to understand the findings of their 'Low Carbon Goods and Services' study of Worcestershire.
- Potential skills gaps have been identified that our local further education providers could help resolve.
- We work with the colleges through the Bromsgrove Partnership Executive Group, Bromsgrove Towns Deal Board and both the Greater Birmingham & Solihull Local Enterprise Partnership and the Worcestershire Local Enterprise Partnership on the skills agenda.

Action	Estimated annual CO <sub>2</sub> saving where applicable	By when
We will work closely with further education training providers and both Local Enterprise Partnerships to ensure that any new suitable funding streams can be sign posted.	n/a	Ongoing – to be reviewed quarterly
We will also continue to work with the Midlands Net Zero Hub to make use of the findings in the Low Carbon Goods and Services report.		Ongoing – meet monthly with Net Zero Hub Officer
Carbon Literacy short courses will be promoted to Bromsgrove residents wanting to know how to reduce their carbon footprint.		Ongoing.

#### What further actions are we going to take?

### Governance, Development & Funding

**Background:** The climate emergency declaration means that the current governance structure of the Council is used to provide direction and oversee delivery of low and zero carbon initiatives. Carbon reduction projects are currently developed within the Council and resourced through existing service areas. To make the best use of Council resources, other funds are sought in order to maximise carbon savings, Government funding for decarbonising buildings becomes available periodically in funding 'rounds. In addition to these funds from Central Government there are regional, and county administered schemes that the Council can make use of. There are also investment opportunities in areas such as renewable heat and power generation through joint ventures and direct investment.

What are we currently doing? The Council has also been successful in securing funding from the Public Sector Decarbonisation Scheme for the Artrix Centre making a carbon reduction of 126 tonnes saving £16,000 per annum through the installation of heat pumps and solar panels. The Council has also applied for 'Public Sector Energy Efficiency Programme' funding for the Parkside Building. There are over 150 tonnes of carbon savings per year associated with both of these projects.

What further actions are we going to take? The governance required to deliver this plan will be provided by the existing Bromsgrove Cabinet Advisory Group.

Action	Estimated annual CO <sub>2</sub> saving where applicable	By when
Bromsgrove Cabinet Advisory Group to monitor progress against targets and evaluate potential new projects, before submission to the Cabinet.	n/a	Bi annual meetings to commence in 2023
The Council will ensure that it is in a position to take advantage of future funding opportunities by maintaining a pipeline of suitable projects.		Pipeline to be monitored bi-annually.
Where projects are funded directly through Council resources, a measure of best value for carbon reduction will be applied in conjunction with affordability to ensure the most efficient and effective use of Council resources.	n/a	Ongoing

enda Item

### Low Carbon Economy

**Background:** The district of Bromsgrove has 21% of the overall Worcestershire sales figure for the low carbon economy. Bromsgrove also has 16% of the companies engaged in this sector, and 26% of the total number of this sectors employees. The low carbon economy in Bromsgrove grew by 4.6% in 2019/20 and employs 2,946 people across the district. A breakdown of the local low carbon economy is shown below:

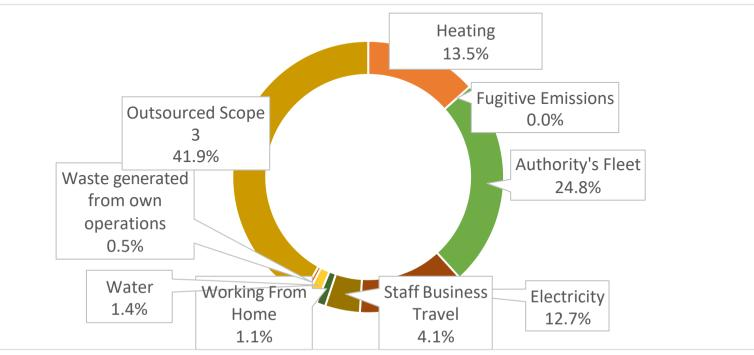


What are we currently doing? The Economic Strategy for Bromsgrove is delivered by North Worcestershire Economic Development and Regeneration (NWeDR). Appropriate grants administered by the County Council and others are signposted to local businesses. Both Worcestershire Local Enterprise Partnership and Greater Birmingham & Solihull Local Enterprise Partnerships have growth hubs that cover the area. We have delivered support for businesses looking to transition to EVs in conjunction with the Energy Savings Trust, delivering a webinar that we are going to host on our website to signpost businesses to for information. We have delivered the taxi EV rapid network to support local taxi businesses in transitioning to EV – they benefit from reduced charging tariff and monthly EV news and updates on benefits of EV and how to guides.

#### What further actions are we going to take?

Action	Estimated annual CO <sub>2</sub> saving where applicable	By when
Include the findings of the Midlands Net Zero Hub 'low Carbon Economy Goods and Services report' in the next iteration of the North Worcestershire Economic Growth Strategy.	n/a	Nest review of North Worcestershire Economic Growth Strategy
Continue to sign post support available to this sector through both County and National Schemes.	n/a	Ongoing

### Measuring and setting emissions targets



A breakdown of the Council's carbon emissions is shown above

**Background:** Official carbon emission figures for the district of Bromsgrove are currently available from the department of Business Energy & Industrial Strategy (BEIS). These figures are for the activities that take place within the district, the totals represent both the direct emissions from the activities of the Council and the emissions that the Council has influence over. All Councils must be 'net zero' by 2050, this means that direct emissions from services must be as low as possible, and the remaining emissions are likely to require 'offsetting'.

What are we currently doing? Bromsgrove District Council are working hard to quantify and understand the emissions associated with our activities. By using the latest data resulting from this exercise we can set meaningful targets that inform our implementation plan and lead to effective carbon reduction projects and measures. Projects such as the Bromsgrove District Heating Network, and the further decarbonisation

**13 |** Page

of Council buildings are key to reducing our emissions and playing our part in achieving the nationwide target of net zero by 2050. Further the Councils fleet will be fuelled by HVO until alternative vehicles are sourced.

What further actions are we going to take? The Council will re commence carbon reporting, and these figures will be used to monitor performance against this plan. Carbon reduction targets in line with the other Worcestershire districts are adopted through this plan in addition to the Local Enterprise targets of 50% by 2030 and net zero by 2040. Currently the carbon emission figure for the district of Bromsgrove is 669,200 tonnes per year (2019). The latest carbon emission figure for Bromsgrove District Council is 818 tonnes (2019). In order to reach an interim target of 50% by 2030 we will need to reduce our emissions by approximately 41 tonnes of carbon dioxide per year. To achieve net zero in the remaining 10 years to 2040 we will need a target of approximately 51 tonnes of savings per year.

Action	Estimated annual CO <sub>2</sub> saving where applicable	By when
Achieve 41 tonnes of savings annually	41	Ongoing from 2022 to 2030

The Action Plan has been designed to deliver these savings and will be reviewed bi-annually by the Cabinet Advisory Group and annually by the Cabinet.

genda Item

### Mitigation & Adaptation

**Background:** The actions that the Council can take to reduce carbon emissions and address the ecological emergency fall into two categories, measures that influence others and direct measures with an associated figure for carbon reduction. The first actions are to address the emissions associated directly with Council activities such as service delivery. Mitigation is where we adapt our services to try and prevent the severity of climate change, adaptation is where we must change what we do as a consequence of the impacts of climate change, we cannot affect. Like selecting water resistant species in parks etc or emptying bins in the cooler part of the day as temperatures increase.

What are we currently doing? All heads of service and managers have provided input to help formulate this plan. Most of the mitigation and adaptation measures have grown from projects and practices that are already in place. Examples of mitigation projects underway include chargers for electric taxis and a heat pump and solar panels at the Artrix Centre. As an organisation we appreciate that we can always do more, whilst recognising the resources that we have available within the Council. Key to this has been the carbon literacy training that managers and Councillors in the Council have recently undertaken.

What further actions are we going to take? The Implementation Plan included in this document details what we are going to do over the coming years and how much carbon we expect to save (for direct measures). The Implementation Plan has been produced from discussions with the heads of service covering all areas of Council operations. We are continually improving the level of data that we have on the energy consumption of our buildings from the offices and buildings that we use for the delivery of our services. In terms of adaptation, we must ensure that these buildings are able to maintain a comfortable internal temperature in winter but also to cope with hotter summers and extreme weather events. We have considered our transport fleet, our sports and leisure facilities (managed by Sport and Leisure Management - Everyone Active), our infrastructure and our natural environment and we are looking for carbon saving opportunities. We are also keen that the messages of carbon reduction, resource efficiency and nature conservation are communicated to our residents concisely through a variety of channels.

### Waste & Recycling

**Background:** The 'Environment Act 2021' is a piece of legislation that affects all local authorities in England. The act will require us to deliver collections consistent with the rest of the UK in terms of material range.

The Act also requires us to operate weekly separate food waste collections, preventing food waste from going to landfill or being incinerated. Waste collection and disposal has significant carbon emissions associated with it. These emissions are from the vehicles that transport the waste, and the processing or disposal of the waste once collected.

What are we currently doing? Bromsgrove District Council is a 'collection authority' and the disposal of the waste collected is the responsibility of Worcestershire County Council. Currently the County Council has a Waste Core Strategy that covers the period to 2027, the Council is signed up to the Worcestershire & Herefordshire Joint Municipal Waste Management Strategy (JMWMS). The JMWMS sets out our targets for the reduction and recovery of household waste and runs until 2034.

Our Council website provides information to help residents find their local recycling centre, in addition to guidance on what can and cannot be recycled. We also provide links to inform residents about waste reduction (The Let's Waste Less programme). Teachers can find learning resources for schools on our web page, and we are keen to encourage children to take the message of waste reduction and recycling home to their parents.

What further actions are we going to take? According to the Department for Environment, Food & Rural Affairs (DEFRA) the recycling rates in the district of Bromsgrove are at 41% (2019 / 2020 figures). There is clearly more that we can do to promote waste reduction and recycling through existing channels, and we will do this as part of a wider net zero communications strategy. New legislation will require changes to our waste collection service including the requirement for us separate and collect food waste in the near future and we will investigate the potential to turn this waste into a resource through conversion to gas for energy (Anaerobic Digestion). We are working with the 5 other district Councils and the County Council through the Worcestershire Waste Partnership on how all the changes required by the Environment Act can be implemented.

### Action Plan – measures with quantified savings.

Measure	Estimated annual saving in tonnes CO <sub>2</sub>	Service area	Target Completion Date / Review Date	Co- benefits	Comment
Assess low carbon fleet fuel options	349	Environmental Services	Review Spring 2023, completion of fuel switch 2040	Contribution to net zero target. Less reliance on imported fuel.	Vegetable oil as a replacement for diesel will be a transitional measure providing a pathway to other fuels such as hydrogen / biomethane or electricity. Use of the EST fleet review data / Midlands Net Zero Hub electrification of council depots guide will assist with this measure. All options assessed will require a report to Cabinet regarding options and costs.
Support Bromsgrove District Housing Trust to apply for funding to improve Efficiency of housing stock	50 n/a as accrues to wider area	Community & Housing Services	Ongoing as new funded schemes come online	Important positive health outcomes for residents, enhanced health and well- being, reduction in fuel poverty	Successful grant applications required to maximise carbon savings for this project. The carbon saving figure is estimated at 0.5 tonnes per property for 100 properties.

Page 128

Agenda Item 12

Measure	Estimated annual saving in tonnes CO <sub>2</sub>	Service area	Target Completion Date / Review Date	Co- benefits	Comment
Set up a rolling programme of works to improve energy efficiency / renewable generation in the buildings with the highest consumption	48	Legal, Democratic & Property Services	Ongoing	Reduction in running costs and contribution to net zero target.	Successful grant applications required to maximise carbon savings. Estimate based on 5 buildings saving a minimum of 20%
Seek commercial partners to build out the Bromsgrove District Heat Network	100	Community & Housing Services	Meetings to be held with prospective investors by Aug 2024	Reduction in running costs and contribution to net zero target - Approximately 80% carbon savings for the buildings connected.	The carbon savings (over 1,000 tonnes) would accrue to the geographical area of Bromsgrove but not to the total for Council operations - Unless Council owned / delivery partner owned buildings are connected hence the low carbon saving figure. Midlands Net Zero Hub to assist with the Green Heat Network Fund meeting.

Measure	Estimated annual saving in tonnes CO <sub>2</sub>	Service area	Target Completion Date / Review Date	Co- benefits	Comment
Apply for funding for Parkside Building energy efficiency / generation measures	15	Legal, Democratic & Property Services	Ongoing	Reduction in running costs and contribution to net zero target	Options could include solar panels and connection to a heat network.
Support 'Everyone Active' to reduce energy consumption at the leisure centre & include in funding bids	15	Legal, Democratic & Property Services	Ongoing	Reduction in running costs and contribution to net zero target helps ensure the continued operation of the facility	The next window for Salix funding opens in September, walk around energy assessment already conducted by Midlands Net Zero Hub
Energy audit of server rooms to enable energy saving practices	2	Legal, Democratic & Property Services	To be completed by Dec 2024	Reduced running costs for the Council in relation to IT	Assistance available through Midlands Net Zero Hub.

Measure	Estimated annual saving in tonnes CO <sub>2</sub>	Service area	Target Completion Date / Review Date	Co- benefits	Comment
Reduce staff travel and make further use of video conferencing.	0.5	All service areas	Ongoing	Reduce payments for staff travel and unproductive travelling time	This measure fits in with the Council's desire to further adopt agile working
Cut the Council's paper waste by offering papers electronically	2.5	All service areas	Review by Spring 2024	Will save more money than it costs. Should be relatively easy to implement.	This is a measure that many other councils have implemented successfully
Implement Recommendations of the 2020 EST report for the 'grey fleet' and include Travel plans across all service areas	36	Transformation & Organisational Development Service /All Service areas.	2025 to review progress.	Improvements in local air quality & savings of £34k quoted in the EST report.	Travel plans are a low cost way of reducing emissions associated with staff travel. This measure will pre-empt the Government's ban on the sale of petrol & diesel vehicles. Ultimately one or more 'electric pool cars' could be the aim for staff
Grid decarb	179	* Grid electricity to be net a	ero by 2035 - elect	ricity use from our service de	elivery partners
total savings from plan	568				
Target	818				
Remainder	71				

**20 |** Page

### Action Plan – measures without quantified savings

Measure	Estimated annual saving in tonnes CO <sub>2</sub>	Service area	Target Completion Date / Review Date	Co- benefits	Comment
Assess the viability of Council Car Parks and other sites for EV chargers & Solar Canopies. Continue to work with Worcestershire County Council on a standardised approach to EV charger facilities.	0	EV Project Working Group	Projects to be aligned with funding deadlines where possible	Air Quality & Health and Well-being benefits accrue to the wider area	It is useful to focus on smaller capacity chargers working on the principle that you can replace the power that was used to travel to a venue during the time of your stay. Savings can be calculated when sizes of chargers and locations are known. Use of solar canopies will depend on a business case being made for each site
Work in partnership with Worcestershire County Council to manage verges and other Council owned parks and open spaces for nature	0	Environmental Services / Planning, Regeneration and Leisure Services	Ongoing	Benefits for nature, insects, and pollinators, can act as wildlife corridors	Pilot scheme in progress. Can be one of a suite of schemes to help address the ecological emergency. Will require a report to Cabinet regarding areas and costs.

Measure	Estimated annual saving in tonnes CO <sub>2</sub>	Service area	Target Completion Date / Review Date	Co- benefits	Comment
Eliminate petrol powered tools (chainsaws, etc)	0	Environmental Services	Reviewed annually	Better working environment, less noise.	Legislation may bring the deadline forwards as petrol and diesel is banned in other areas.
Continue to evaluate green tariffs and local energy purchase agreements	0	Finance and Customer Services / All services	ongoing	Green tariffs can assist when all other measures have been explored	Green tariffs can assist when all other measures have been explored. Normally green tariffs are higher than standard ones to there is a trade-off between capital and revenue costs.

Measure	Estimated annual saving in tonnes CO <sub>2</sub>	Service area	Target Completion Date / Review Date	Co- benefits	Comment
Use of carbon saving metrics as well as cost benefit ratios on a project by project basis, use of treasury green book to calculate co-benefits	0	Finance and Customer Services	ongoing	Helps the Council to put a value on carbon saving, and assists with the monitoring of this implementation plan	Good practice examples from other local authorities to be shared.
Create measures in the performance dashboard for carbon saving as a result of streamlining operations.	0	Transformation and Organisational Development	To be completed by April 2024	Helps the Council to put a value on carbon saving, and assists with the monitoring of this implementation plan	Accurate data assists in the delivery and monitoring of this plan.

Measure	Estimated annual saving in tonnes CO <sub>2</sub>	Service area	Target Completion Date / Review Date	Co- benefits	Comment
Moving more IT capacity to cloud based servers	0	Transformation and Organisational Development Service	Review annually.	Reduced running costs for the Council in relation to IT	It should be ensured that cloud servers are using low carbon power sources in order for the carbon saving to be claimed.
Reduce staff travel by making further use of video conferencing.	0	Transformation and Organisational Development Service	Omgoing	Reduce the need for customers to travel to speak to Council specialists about services.	Ultimately one or more electric 'pool cars' could be the aim for staff use if travel is necessary.

Measure	Estimated annual saving in tonnes CO <sub>2</sub>	Service area	Target Completion Date / Review Date	Co- benefits	Comment
Include questions on Carbon to evaluate tenders for services during the procurement process	0	Legal, Democratic and Property Services	To be completed by Dec 2024.	Helps the Council to better understand emissions that are not directly in its control.	This is the start of the Council's journey to understand 'scope three' emissions (emissions other than those directly from fuel and power).
Mapping exercise to link forthcoming Leisure and Cultural Strategy with this Strategy	0	Planning, Regeneration and Leisure Services	To be confirmed when the Open Spaces Strategy is complete.	Better health and well- being outcomes for residents through improved access to open spaces / opportunities to engage with the natural environment.	This measure will highlight areas where the ecological emergency can be addressed too. Opportunities for funding should be explored with Worcestershire County Council, such as the 'Natural Networks' scheme.
Review Local Plan where there is particular reference to renewables / provision for renewables in the future or heat networks	0	Planning, Regeneration and Leisure Services	To coincide with Local Plan review dates.	Ensures that Local Plan is in line with the other districts to avoid inconsistency in requirements for low and zero carbon technologies.	Good opportunities for learning and sharing best practice with the other districts of Worcestershire and beyond.

Agenda Item 12¢

**Bromsgrove District Council** 





## **Bromsgrove District Council**

## DRAFT Air Quality Action Plan

### In fulfilment of Part IV of the Environment Act 1995

Local Air Quality Management

2025 - 2030

### **Bromsgrove District Council**

Information	Bromsgrove District Council Details	
Local Authority Officer	Christopher Poole	
Department	Technical Pollution Team	
Address	Bromsgrove House Finepoint Way Kidderminster DY11 7WF	
Telephone	01905 822799	
E-mail	enquiries@worcsregservices.gov.uk	
Report Reference Number	Draft BDC AQAP 2025-30	
Date	September 2024	

#### **Bromsgrove District Council**

### **Executive Summary**

This Air Quality Action Plan (AQAP) has been produced as part of our statutory duties required by the Local Air Quality Management (LAQM) framework. It outlines the action we will take to improve air quality in the action the Council will take to improve air quality in the Bromsgrove District between 2025 and 2030.

Under the LAQM framework, an action plan is required to improve Air Quality Management Area(s) within their authority boundary.

Currently, there are three Air Quality Management Areas (AQMAs) declared within the Bromsgrove District, due to exceeding the annual objective for nitrogen dioxide (NO<sub>2</sub>). The AQMAs are:

- Worcester Road, AQMA declared 24<sup>th</sup> October 2011
- Redditch Road, AQMA declared 17<sup>th</sup> February 2010
- Lickey End, AQMA declared 26<sup>th</sup> July 2001

Monitoring of local air pollution carried out across the Bromsgrove District indicate concentrations of nitrogen dioxide have generally decreased over the last 25 years, in common with national trends.

However, current trend analysis has been complicated in recent years due to low bias adjustment factors in 2019, and lockdowns and restrictions affecting travel patterns and behaviours associated with the COVID-19 pandemic in 2020-21.

LAQM Technical Guidance (LAQM.TG22) advises local authorities should only consider revocation of AQMAs following three consecutive years of annual mean NO<sub>2</sub> concentrations being lower than 36µg/m<sup>3</sup> (i.e. within 10% of the annual mean NO<sub>2</sub> objective) due to the inherent uncertainty associated with diffusion tube monitoring.

The last exceedance of NO<sub>2</sub> in Worcester Road AQMA was recorded in 2018 but measured concentrations were within 10% of the annual objective in 3 of the last 5 years (the other 2 years, 2020-21, being impacted by the COVID-19 pandemic).

Within the Redditch Road AQMA the last exceedance of NO<sub>2</sub> was recorded in 2016. The Lickey End AQMA last exceedance of NO<sub>2</sub> at relevant exposure, was recorded in 2014. Due to the number of years they have not exceeded the annual objective Bromsgrove District Council Air Quality **Pagie**n 189 n 2025 - 2030

### **Bromsgrove District Council**

Bromsgrove District Council will undertake the required work to revoke both of these AQMAs following completion of this AQAP.

Following discussions with the Defra LAQM team in May 2024 it was confirmed an AQAP is required for the Worcester Road, Bromsgrove AQMA only.

The AQMA has been declared due to exceedances of the annual mean objective (40  $\mu$ g/m<sup>3</sup>) for nitrogen dioxide (NO<sub>2</sub>), attributable to road traffic, under terms of the Environment Act 1995. Therefore, measures contained within this plan focus on reducing emissions from sources of nitrogen dioxide pollution. However, it is anticipated that actions taken to reduce NO<sub>2</sub> concentrations across Bromsgrove District will likely result in a linked improvement in other pollutants such as particulate matter.

This Action Plan replaces the Bromsgrove District elements of the previous countywide plan: 'Worcestershire Air Quality Action Plan' (2013).

Significant projects delivered through past actions include:

**Real-time Air Quality Monitoring Project** – Following a successful bid to the Defra Air Quality Grant Scheme 2022/2023, 3 'low-cost Air Quality Monitors' have been installed in Bromsgrove district between January and May 2024. The monitors are part of an enhanced real-time air quality monitoring network across Worcestershire comprising 27 monitors in total. The monitors will provide real time information on pollutants including NO<sub>2</sub>, PM<sub>10</sub>, and PM<sub>2.5</sub> for a period of 3 years and is accessible via a public portal.

**Ultra-Low Emission Taxi Infrastructure Scheme -** The ULEV taxi scheme now has seen the installation of 9 live operational chargers and work is currently on going to deliver an additional 4 chargers across the district. The project is for a duration of 10 years.

Bromsgrove District Council and Redditch Borough Council Provision of Electric Vehicle Charging Infrastructure – About 120 new chargers are set to be placed at 33 locations in the area, after Redditch Borough Council teamed up with Bromsgrove District Council to agree a long-term contract with EV infrastructure provider Zest. A rollout plan is now being developed, and the first of the new chargers are expected to be installed by August 2024.

### **Bromsgrove District Council**

**A38 Bromsgrove Route Enhancement Programme (BREP) Major Scheme** - The A38 Bromsgrove Route Enhancement Programme (BREP) aims to provide additional highway capacity and promote walking and cycling as an alternative, through a range of improvements along the whole corridor. Phases 1 and 2 of the scheme have been completed. Phase 3 has moved into the construction stage with a future Phase 4 being planned.

**Bromsgrove Transport Strategy** This scheme is part of the Strategic Transport Assessment (STA) work which will identify infrastructure and services to support planned development growth. This is part of a collaborative process between Worcestershire County Council and Bromsgrove District Council.

Bromsgrove – Strategic Active Travel Network Investment Programme (Including Catshill, Marlbrook and Lickey End) - Improvements delivered during 2022 include a new active travel link from Harvington Road to Charford Road and access to South Bromsgrove High School with a signal-controlled crossing on Charford Road and New Road.

Air pollution is associated with a number of adverse health impacts. It is recognised as a contributing factor in the onset of heart disease and cancer. Additionally, air pollution particularly affects the most vulnerable in society: children and older people, and those with heart and lung conditions. There is also often a strong correlation with equalities issues, because areas with poor air quality are also often the less affluent areas<sup>1,2</sup>.

In 2018, Public Health England (PHE) estimated that the total cost to the NHS and social care due to NO<sub>2</sub> for where there is robust evidence for an association, is estimated to be £60.8 million by 2025, and £230 million by 2035. This increases to

<sup>&</sup>lt;sup>1</sup> Environmental equity, air quality, socioeconomic status and respiratory health, 2010

<sup>&</sup>lt;sup>2</sup> Air quality and social deprivation in the UK: an environmental inequalities analysis, 2006

### **Bromsgrove District Council**

£2.7billion and £9.2billion respectively when diseases with less robust evidence are included<sup>3</sup>.

Vehicles are the largest contributor to NO<sub>2</sub> pollution at local roadsides, contributing 80% of the total (on average). This means higher levels of NO<sub>2</sub> are typically focused in high traffic areas within urban centres (such as Bromsgrove). Targeted local action, in addition to a national strategy, is therefore a key part of the solution to tackling NO<sub>2</sub> levels in the UK<sup>4</sup>.

Bromsgrove District Council is committed to reducing the exposure of people in Bromsgrove to poor air quality in order to improve health.

Bromsgrove District Council, in collaboration with air quality partner(s) Worcestershire County Council (WCC), have developed actions that can be considered under eight broad topics:

- Alternatives to private vehicle use
- Policy guidance and development control
- Promoting low emission transport
- Promoting travel alternatives
- Public information
- Transport planning and infrastructure
- Traffic management
- Vehicle fleet efficiency

Bromsgrove District Council's priorities are:

- Priority 1 Reducing Emissions from Transport
- Priority 2 Public Health and Well-being

<sup>&</sup>lt;sup>3</sup> Estimation of costs to the NHS and social care due to the health impacts of air pollution: summary report, 2018

<sup>&</sup>lt;sup>4</sup> UK plan for tackling roadside nitrogen dioxide concentrations, 2017

### **Bromsgrove District Council**

- Priority 3 Sustainable Travel and Transport
- Priority 4 Planning for Future Development

Proposed actions are:

- Installation of public Electric Vehicle (EV) charging points
- Provision of Local Electric Vehicle Infrastructure (LEVI) for residential offstreet parking
- Developing the Worcestershire EV Charging Strategy to support LEVI
- Improvements to the local bus fleet and services
- Funding of a Behavioural Change Officer post
- Encouraging awareness of air quality via public access to real time monitoring data
- Air quality improvements from New Development
- Developing and implementation of a Local Cycling and Walking Infrastructure Plan (LCWIP)
- Raising awareness of air pollution and positive actions through annual events
- Formation of a countywide Air Quality Strategy Communications Plan
- Encouraging awareness and behavioural change interventions linked to focussed real time monitoring data
- Promotion of sustainable travel choices
- Implementation of the A38 Bromsgrove Route Enhancement Programme (BREP) Phase 3 - active travel and bus infrastructure enhancements
- Encourage and support sustainable modes of transport to schools and ModeSHIFT star accreditation
- Increase availability of Demand Response Travel service
- Upgrade the Local Authority's Refuse Collection Vehicles (RCV) fleet
- Revitalising an ECO Driving Training Scheme for BDC fleet drivers

### **Bromsgrove District Council**

In this AQAP Bromsgrove District Council outline the plan to effectively tackle air quality issues within the council's control. However, it is recognised that there are a large number of air quality policy areas that are outside of the local authority's (LA) influence (such as vehicle emissions standards agreed in Europe), but for which the LA may have useful evidence, and so the council will continue to work with regional and central government on policies and issues beyond Bromsgrove District Council's direct influence.

### **Responsibilities and Commitment**

This AQAP has been prepared by Worcestershire Regulatory Services (WRS) for Bromsgrove District Council. WRS is a shared service formed from the Environmental Health and Licensing departments of the six Worcestershire District Councils.

This AQAP was prepared with the support and agreement of the following officers and departments:

- Judith Willis (Chair), Head of Community & Housing Services, Bromsgrove District Council
- Emily Barker, Head of Planning and Transport Planning, (Directorate of Economy and Infrastructure), Worcestershire County Council
- Adrian Allman, Technical Pollution (Principal Officer), Worcestershire Regulatory Services
- Alison Grimmett, Principal Planning Officer, Bromsgrove District Council
- Benjamin Agbasi, Sustainability and Property Manager, Worcestershire Acute Hospitals NHS Trust
- Heydi Horton, Technical Services (Air Quality Behavioural Change),
   Worcestershire Regulatory Services
- Mark Cox, Technical Services (Manager), Worcestershire Regulatory Services
- Mark Kelly, Principal Transport Planner, Worcestershire County Council
- Matthew Austin, Environmental Services Manager, Bromsgrove District Council

# **Bromsgrove District Council**

- Matthew Eccles, Climate Change Manager, Bromsgrove District Council
- Mike Dunphy, Strategic Planning and Conservation Manager, Bromsgrove District Council
- Molly Hanks, Technical Pollution (Technical Officer), Worcestershire Regulatory Services
- Natasha Friend, Place Planning Team (Principal Planner), Worcestershire County Council
- Rachel Cockayne, Public Health (Practitioner), Worcestershire County Council
- Sam Robins, Planning Officer, Bromsgrove District Council
- Chris Poole, Technical Pollution (Specialist Lead Officer Air Quality),
   Worcestershire Regulatory Services

This AQAP has been approved by:

Bromsgrove District Council Cabinet

This AQAP <has/has not> been signed off by a Director of Public Health.

This AQAP will be subject to an annual review and appraisal of progress. Progress each year will be reported in the Annual Status Reports (ASRs) produced by Bromsgrove District Council, as part of our statutory Local Air Quality Management duties.

If you have any comments on this AQAP please send them to Technical Pollution, Worcestershire Regulatory Services at:

Bromsgrove House Finepoint Way Kidderminster DY11 7WF

T: 01905 822799

E: <u>enquiries@worcsregservices.gov.uk</u>

# **Bromsgrove District Council**

Та	able of C	Contents
E	xecutive	Summaryi
	Respon	sibilities and Commitmentvi
1	Intro	duction1
2	Sum	mary of Current Air Quality in Bromsgrove District
3	Bror	nsgrove District Council's Air Quality Priorities
	3.1 I	Public Health Context
	3.1.1	Health Impacts of nitrogen oxides7
	3.1.1	Economic Impact9
	3.2 I	Planning and Policy Context
	3.3	Source Apportionment10
	3.4 I	Required Reduction in Emissions14
	3.5 I	Key Priorities15
4	Deve	elopment and Implementation of Bromsgrove District Council
Α	QAP	
	4.1 (	Consultation and Stakeholder Engagement17
	4.2	Steering Group18
	4.2.1	Steering Group Activity 19
	4.2.2	2 Timeline of works
	4.2.3	Approach to shortlisting of measures and assessment of impact 21
	4.2.4	Approach to modelling and quantification of measures
	4.2.5	Predicted Emissions Reduction 29
5	AQA	P Measures
	5.1 I	Focus Measures
	5.1.1	Electric Vehicles – general 32
	5.1.2	Public EV Charging Points
	5.1.3	Worcestershire EV Charging Strategy

# **Bromsgrove District Council**

	5.1.4	LEVI Capital Funding	)
	5.1.5	Bus Fleet Improvements	;
	5.1.6	Behavioural Change Officer Post (Countywide Air Quality	
	Strateg	у) 36	;
	5.1.7	Encouraging Awareness via Public Portal of Real Time Monitoring	
	Data (C	Countywide Air Quality Strategy) 38	;
	5.1.8	Air Quality Improvements from New Development	)
	5.1.9	Local bus service improvements 40	)
	5.1.10 (LCWIF	Bromsgrove Local Cycling and Walking Infrastructure Plan P) 41	
	5.1.11	Raising Awareness Events (Countywide Air Quality Strategy) 42	•
	5.1.12	Communications Plan (Countywide Air Quality Strategy) 42	) -
	5.1.13 linked t Strateg	Encouraging awareness and behavioural change interventions o focussed real time monitoring data (Countywide Air Quality y) 43	
	5.1.14	Travel choices 44	Ļ
	5.1.15	ECO Driving Training Scheme 44	Ļ
	5.1.16	A38 Bromsgrove Route Enhancement Programme (BREP)	;
	5.1.17	Sustainable Modes of Travel to School47	,
	5.1.18	Bus stop infrastructure – bus shelter provision	;
	5.1.19	Demand Response Travel 49	)
	5.1.20	Bromsgrove District Council Vehicle Fleet Upgrade - Refuse	
	Collecti	on Vehicles	)
Арр	endix A	: Response to Consultation 56	5
Арр	endix B	: Reasons for Not Pursuing Action Plan Measures	•
Арр	endix C	: Qualitative Assessment of Measures (Shortlisting)61	
Арр	endix D	: Outcomes of Stage 1 Shortlisting Process63	;
Арр	endix E	: Outcomes of Stage 2 Impact Assessment	2
Bron	nsgrove	District Council Air Quality Pagien1 #Ian 2025 - 2030 i>	(

# Bromsgrove District Council

Appendix F: Air Quality Survey Summary
Appendix G: Source Apportionment Assessment
Source Apportionment Approach86
Emissions Factor Toolkit
Traffic and Speed Data 86
Bus Fleet Data 87
Monitoring Data
Background and Local Contributions 89
Source Apportionment Results – Worcester Road, Bromsgrove
Air Quality Improvements Required92
Appendix H: Traffic Data95
Appendix I: Speed Data97
Appendix J: Emissions Factor Toolkit – Source Apportionment
Appendix K: Modelled Measures 102
Measures supporting transition to Electric Vehicle Parc102
Bus Fleet Improvements112
Bus Service Improvement Plan117
Glossary of Terms 122
References

# **Bromsgrove District Council**

# **List of Tables**

Table 2.1 Monitoring locations within the AQMA between 2018 and 20234
Table 3.1 Annual Mean NO2 concentrations by source and percentage         contributions
Table 3.2 Emission reduction required14
Table 4.1 – Consultation Undertaken17
Table 4.2 Timeline of Steering Group work and publication of plan
Table 4.3 Description of cost bandings
Table 4.4 Description of Air Quality Impact bandings    25
Table 4.5Predicted and required emissions reduction of NOx compared with total emissions from source apportionment in the AQMA
Table 5.1 – Air Quality Action Plan Measures    52
Table C.1 Stage 1 Qualitative Assessment of Measures       61
Table D.1 Outcomes of Shortlisting
Table E.1 Outcomes of Impact Assessment
Table G.1 Local Bus Fleet    88
Table G.2 Highest Annual Mean NO2 Monitoring Results in the AQMA in 202388
Table G.3 The local contribution apportioned to each vehicle class calculated for monitoring location WR in accordance with LAQM.TG22 Box 7-589
Table G.4 Box 7-6 Calculation for Worcester Road, Bromsgrove AQMA
Table G.5 Emission reduction required

# **Bromsgrove District Council**

Table I.1	Worcester Road, Bromsgrove - Northbound Summary	.98
Table I.2	Worcester Road, Bromsgrove - Southbound Summary	.98

Table K.1 Summary of Impact - Measures supporting transition to Electric Vehicle
Parc111
Table K.2 Summary of Impact – Bus Fleet Improvements       116
Table K.3 Summary of Impact – BSIP    121

# **List of Figures**

Figure 2.1	Map of Worcester Road, Bromsgrove AQMA and Monitoring Locations3
Figure 3.1	Health effects of air pollution6
Figure 3.2	Air pollution effects through lifetime7
Figure 3.3	Conditions associated with exposure to NO <sub>2</sub> 8
Figure 3.4	Sources and symptoms of nitrogen oxides8
Figure 3.5	Annual Mean NO2 concentrations by source - Worcester Rd,
	Bromsgrove11
Figure 3.6	Percentage source contributions12
Figure 3.7	Local Road NOx proportions by vehicle type in Worcester Road,
	Bromsgrove AQMA13
Figure 3.8	Required reduction in NOx to achieve compliance in the AQMA14
Figure 4.1	Stage 1: Qualitative Assessment of Measures23
Figure 4.2	Stage 2: Impact Assessment24
Figure 4.3	Total emissions, predicted and required reduction of NOx emissions in the
	AQMA

Figure G. 1Summary of vehicle proportions – Worcester Road, Bromsgrove .....87Figure G.2Total NO2 sources in Worcester Road, Bromsgrove AQMA .......91Bromsgrove District Council Air Quality Pagien16Q n 2025 - 2030i

# **Bromsgrove District Council**

Figure G.3Local NO2 sources in Worcester Road, Bromsgrove AQMA	.92
Figure G.4Defra's NOx to NO2 Conversion Spreadsheet v8.1 for LAQM.TG22 Box	7-
6 calculation at representative monitoring location	.93

Figure I.1 Location of Automatic Traffic Counter......97

Figure J.1	EFT Input – Source Apportionment	99
Figure J.2	Bespoke Euro Fleet – Source Apportionment	100
Figure J.3	EFT Output – Source Apportionment	101

Figure K.1 Sun	nmary Forecast Data from NEVIS102
Figure K.2Veh	icle Growth Factors, HGV Fleet Forecast, Local Taxi data103
-	portion of Vehicle Types for EFT (All Vehicles) including fleet growth by 9 – Worcester Road, Bromsgrove104
Figure K.4EFT	Input – Measures supporting transition to Electric Vehicle Parc105
Figure K.5EFT	Output - Measures supporting transition to Electric Vehicle Parc106
Figure K.6Cal	culating Impact - Measures supporting transition to Electric Vehicle
Par	c107
Figure K.8EFT	Input – Bus Fleet Improvements112
Figure K.9Bes	poke Euro Fleet – Bus Fleet Improvements113
Figure K.10	EFT Output – Bus Fleet Improvements114
Figure K.11	Calculating Impact – Bus Fleet Improvements115
Figure K.12	EFT Input - Bus Service Improvement Plan117
Figure K.13	Bespoke Euro Fleet – BSIP
Figure K.14	EFT Output – BSIP119
Figure K.15	Calculating Impact – BSIP

### **Bromsgrove District Council**

# 1 Introduction

This report outlines the actions that Bromsgrove District Council along with air quality partners, Worcestershire County Council, will deliver between 2025 and 2030 to reduce concentrations of air pollutants and exposure to air pollution; thereby positively impacting on the health and quality of life of residents and visitors to the Bromsgrove District.

It has been developed in recognition of the legal requirement on the local authority to work towards Air Quality Strategy (AQS) objectives under Part IV of the Environment Act 1995 and relevant regulations made under that part and to meet the requirements of the Local Air Quality Management (LAQM) statutory process.

This Plan will be reviewed every five years at the latest and progress on measures set out within this Plan will be reported on annually within Bromsgrove District Council's Annual Status Report (ASR) on air quality.

The aims and objectives of the plan are to:

- Introduce measures to reduce measured concentrations of nitrogen dioxide (NO<sub>2</sub>) to achieve compliance with national air quality objectives (AQO) (target <10%AQO in line with guidance and Defra LAQM team advice)</li>
- Introduce measures to address sources of NO<sub>2</sub> emissions identified in source apportionment work.
- Raise awareness of impacts of air pollution and encourage behavioural change to improve the health and well-being of Bromsgrove District residents and the local environment.
- Meet the statutory requirements of the LAQM regime and the Environment Act 1995.

### **Bromsgrove District Council**

# 2 Summary of Current Air Quality in Bromsgrove District

Review and assessment has established air quality over the majority of Bromsgrove District is generally good but there are a number of areas within the district that have elevated levels of nitrogen dioxide (NO<sub>2</sub>) due to road traffic.

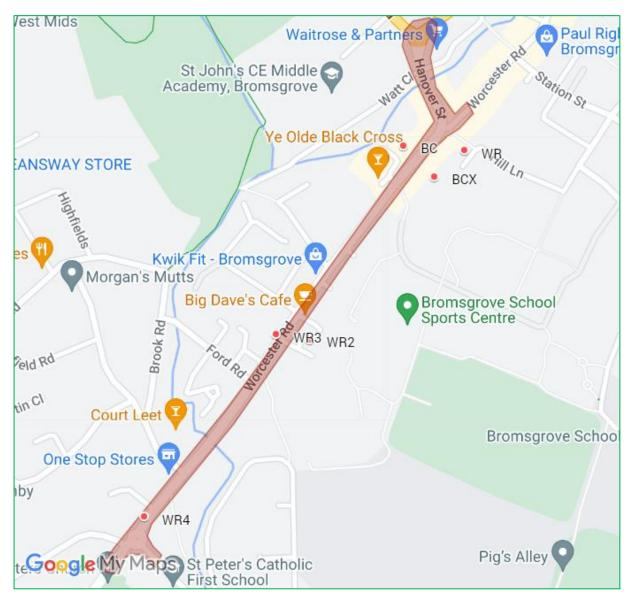
Currently, there are three Air Quality Management Areas (AQMAs) declared within the Bromsgrove District, due to exceeding the annual objective for nitrogen dioxide (NO<sub>2</sub>). The AQMAs are:

- Worcester Road, AQMA declared 24<sup>th</sup> October 2011
- Redditch Road, AQMA declared 17<sup>th</sup> February 2010
- Lickey End, AQMA declared 26th July 2001

Further information on monitoring and assessment of air quality, and Air Quality Management Areas within Bromsgrove District are detailed within the latest <u>Annual</u> <u>Status Report</u>.

#### **Bromsgrove District Council**





Like many parts of the UK, poor air quality in the Bromsgrove District is linked to areas with high volumes of traffic, congestion or 'street canyon' landscapes (where height of the building is greater than width of road) or a combination of these factors.

Prior to 2024, monitoring of nitrogen dioxide (NO<sub>2</sub>) has been undertaken via a network of passive diffusion tubes across the Bromsgrove District area. In 2023 there were a total of 45 monitoring locations across the Bromsgrove District.

In common with national trends, monitoring indicates concentrations of nitrogen dioxide have generally decreased over the last 25 years. However, current trend analysis has been complicated in recent years due to low bias adjustment factors in

#### **Bromsgrove District Council**

2019, and lockdowns and restrictions affecting travel patterns and behaviours associated with the COVID-19 pandemic in 2020-21.

No exceedances of the annual mean objective for nitrogen dioxide have been recorded in the Bromsgrove District between 2020 and 2023 monitoring years.

The last exceedance of NO<sub>2</sub> in Worcester Road AQMA was recorded in 2018 but measured concentrations were within 10% of the annual objective in 3 of the last 5 years (the other 2 years, 2020-21, being impacted by the COVID-19 pandemic).

Data from County Council indicates traffic had returned to 98% of pre-pandemic levels by the beginning of 2022 and as such the annual concentrations of  $NO_2$  in 2022 and 2023 are higher than observed in 2020 and 2021 due to the COVID-19 pandemic.

The highest concentration of NO<sub>2</sub> recorded across the monitoring network in 2023 was  $36.6\mu g/m^3$  at location WR, 14 Hanover Street, Bromsgrove. This concentration is 8.5% below the annual mean objective for NO<sub>2</sub>. Results from monitoring locations within the AQMA are shown in Table 2.1 below.

		20	018 - 2023				
Site No	Location*	2018	2019	2020	2021	2022	2023
WR4	188 Worcester Road	31.2	24.4	19.3	21.4	23.9	23.4
WR2	159 Worcester Road	36.7	31.0	22.4	25.6	27.8	28.4
WR3	138 Worcester Road	30.8	24.6	20.0	21.5	27.4	24.7
BC	Ye Olde Black Cross	44.0	38.0	27.7	31.5	37.4	35.4
BCX	16 Worcester Road	44.0	36.5	26.3	29.6	32.4	31.5
WR	14 Hanover Street	37.9	31.5	29.4	32.3	36.2	36.6
(	Objective	40 μg/m³					

#### Table 2.1 Monitoring locations within the AQMA between 2018 and 2023

Although it has been below the objective for 5 years, the results during the COVID-19 pandemic 2020-2021 are not considered representative of normal trends. Furthermore, LAQM Technical Guidance (LAQM.TG22) advises local authorities should only consider revocation of AQMAs following three consecutive years of annual mean NO<sub>2</sub> concentrations being lower than 36µg/m<sup>3</sup> (i.e. within 10% of the

#### **Bromsgrove District Council**

annual mean NO<sub>2</sub> objective) due to the inherent uncertainty associated with diffusion tube monitoring.

Additionally, it is unclear if some enforced behaviours during the pandemic that led to a decrease in the number of journeys made, such as virtual meetings replacing face to face and an increase in working from home, will continue to have the beneficial impact on reducing concentrations of NO<sub>2</sub> in future years. This is due to insufficient number of years of data post-pandemic available to enable confident trend analysis at this time.

Therefore, the measures outlined in this plan are required to achieve compliance with the LAQM regulatory framework as outlined in the guidance.

As outlined above, the AQMAs have been declared for exceedances of the annual mean AQO for NO<sub>2</sub>, and therefore the measures contained within this plan focus on reducing emissions from sources of nitrogen dioxide pollution.

However, LAQM. Policy Guidance 2022 and the Air Quality Strategy 2023 outline the role local authorities have in delivering reductions in particulate matter and contributing to national targets for PM<sub>2.5</sub>. Local authorities are required to report on any local data and actions to improve, or impacting on, PM<sub>2.5</sub> concentrations within Annual Status Reports. The most recent reports are available to view and download at <u>Annual Status Report</u>.

In February 2023, Defra confirmed that WRS had been successful in a bid to the Air Quality Grant Scheme 2022/23 to establish an enhanced real-time air quality monitoring network across Worcestershire. The scheme involves the installation of approximately 26 'low-cost Air Quality Monitors' across the county which measure NO<sub>2</sub>, PM<sub>10</sub>, and PM<sub>2.5</sub>. Three of the monitors were installed between January and May 2024 and are currently operating within the Bromsgrove District. The first calendar year's annual monitoring results from these monitors will be reported on in the ASR 2025.

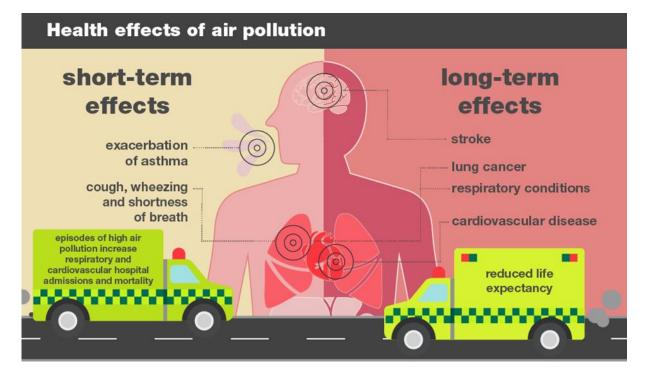
**Bromsgrove District Council** 

# 3 Bromsgrove District Council's Air Quality Priorities

# 3.1 Public Health Context

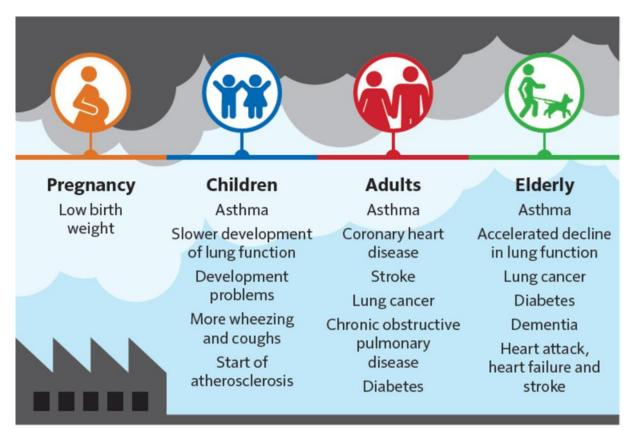
The Chief Medical Officer's (England) Annual report 2022 states 'Air pollution affects people's health throughout their lives, including before birth, in the very young, through to older adults. Exposure to air pollution, indoors and outdoors, over a long period of time, reduces people's life expectancy. There is clear evidence that air pollution contributes to the initiation and development of cardiovascular and respiratory diseases, and can cause lung cancer. The mortality burden of air pollution in England is estimated to be between 26,000 and 38,000 a year, but in addition many people suffer avoidable chronic ill health as a result of it. Improvements in air quality have been associated with improved health outcomes – for example, reductions in air pollution in London have led to reduced childhood asthma hospital admissions.'

#### Figure 3.1 Health effects of air pollution



Source: Public Health England (14 Nov 2018) Health matters: air pollution - GOV.UK (www.gov.uk)

### **Bromsgrove District Council**



### Figure 3.2 Air pollution effects through lifetime

Source: Chief Medical Officers Report 2022

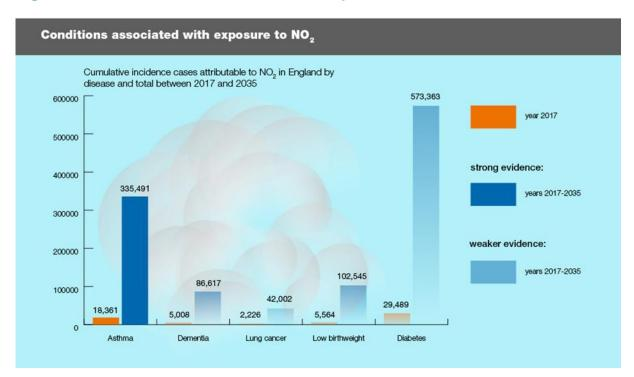
#### 3.1.1 Health Impacts of nitrogen oxides

Nitrogen oxides (NOx) are a group of gases that are predominantly formed during combustion and emitted in the form of nitric oxide (NO). The main sources are power generation, industrial, combustion and road transport. When NO reacts with other gases present in the air, it can form nitrogen dioxide (NO<sub>2</sub>), which is harmful to health.

A notable source of NO<sub>2</sub> is road traffic – which has made it difficult to distinguish the effects seen in epidemiological studies for NO<sub>2</sub> from those of particulate matter. However, the evidence associating NO<sub>2</sub> with health effects continues to grow.<sup>5</sup>

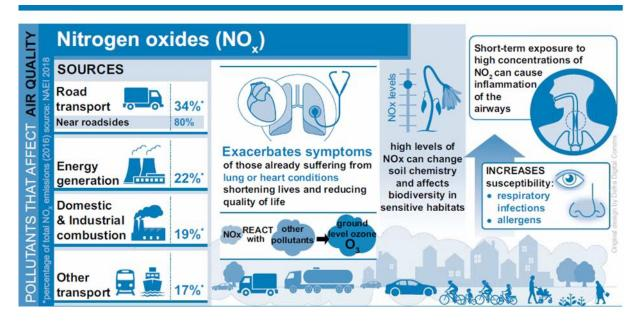
<sup>&</sup>lt;sup>5</sup> Chief Medical Officer's Annual Report: Air Pollution, 2022

#### **Bromsgrove District Council**



#### Figure 3.3 Conditions associated with exposure to NO<sub>2</sub>

Source: Public Health England (14 Nov 2018) Health matters: air pollution - GOV.UK (www.gov.uk)



#### Figure 3.4 Sources and symptoms of nitrogen oxides

Source: Clean Air Strategy 2019

### **Bromsgrove District Council**

#### 3.1.1 Economic Impact

In September 2020, CBI Economics produced 'Breathing Life into the UK Economy, a report that quantifies the economic benefit to the UK of meeting WHO Air Quality guidelines. The report commissioned by the Clean Air Fund states:

'Air pollution impacts human health and the productivity of the UK workforce, which in turn impacts the economy. Analysis conducted by CBI Economics in 2020 estimated that clean air in line with the World Health Organisation's (WHO) guidelines could deliver a £1.6bn boost to the UK economy each year. This would be on top of savings to NHS and social care budgets from treating fewer patients with health conditions associated with pollution.

Evidence shows a key link between NO<sub>2</sub> and health outcomes. Reducing NO<sub>2</sub> therefore, has a key role to play in realising this economic potential. NO<sub>2</sub> exposure leads to both short-term and long-term health impacts, exacerbating respiratory conditions such as asthma, possibly increasing the likelihood of lung cancer, stroke, and cardiovascular disease, and has been linked to adverse birth outcomes. This comes at a cost to the healthcare system.<sup>6</sup>

In 2018, Public Health England (PHE) estimated that the total cost to the NHS and social care due to  $NO_2$  for where there is robust evidence for an association, is estimated to be £60.8 million by 2025, and £230million by 2035. This increases to £2.7billion and £9.2billion respectively when diseases with less robust evidence are included.<sup>3</sup>

# **3.2 Planning and Policy Context**

The following supporting planning and policy documents contribute toward improvements in air quality in the Bromsgrove District:

**Bromsgrove District Local Plan 2011-30:** The <u>Local Plan</u> sets out the Council's long-term vision and strategic context for promoting, distributing and delivering

<sup>&</sup>lt;sup>6</sup> Breathing Life into the UK Economy, 2020

Bromsgrove District Council Air Quality Pagien 16 an 2025 - 2030

### **Bromsgrove District Council**

sustainable development and growth within the district until 2030. Policies BDP1, 16, 19, 22 and 25 are relevant to reducing impact of development on local air quality.

**Bus Service Improvement Plan (2021):** Worcestershire County Council's <u>strategy</u> focusses on road and rail passenger transport services within the county, including Home to School, bus, taxi, Community Transport and other community-based bespoke transport initiatives.

**Joint Health and Well-being Strategy (2022 – 2032):** The <u>strategy</u> outlines Worcestershire Health and Wellbeing Board's commitment to improving mental health and wellbeing, supporting people to live well in good health for as long as possible, particularly those who have poorer health outcomes.

**Local Transport Plan (2018-2030):** Worcestershire County Council has responsibility for strategic transport issues in the county and published the fourth Local Transport Plan (LTP4) in 2017.

**Technical Guidance Note for Planning:** WRS have produced a <u>technical guidance</u> <u>document</u> for Local Planning Authorities, developers and consultants on approach and requirements in respect of environmental protection matters, including air quality, and planning applications.

**Streetscape Design Guide:** Worcestershire County Council's <u>Streetscapes Design</u> <u>Guide</u> sets out guidance for homeowners, developers and consultants, in formulating designs and making applications for planning permission. It includes standards for parking provision, Electric Vehicle Charging Points and secure cycling facilities.

# **3.3 Source Apportionment**

The AQAP measures presented in this report are targeted towards the predominant sources of emissions within Bromsgrove District Council's area.

A source apportionment exercise has been carried out utilising 2023 monitoring data and commissioned traffic surveys in the same year. Appendix G, provided in the accompanying Technical Appendices, details the source apportionment exercise undertaken.

#### **Bromsgrove District Council**

The percentage source contributions and overall concentrations within the AQMA's identified by the assessment are summarised in Table 3.1 and Figure 3.5 and Figure 3.6 below:

# Table 3.1 Annual Mean NO2 concentrations by source and percentage

#### contributions

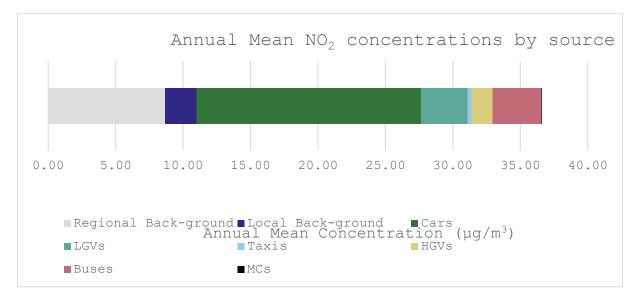
Annual Mean Concentration (μg/m³)										
Site ID	Regional Back- ground <sup>1</sup>	Local Back- ground <sup>2</sup>	Cars	LGVs	Taxis	HGVs	Buses	MCs	Total	
Worcester Road, Bromsgrove (WR)	8.67	2.32	16.64	3.46	0.30	1.55	3.64	0.02	36.6	
			% Co	ontribution	to Total					
Site ID	Regional Back- ground	Local Back- ground	Cars	LGVs	Taxis	HGVs	Buses	MCs	Total	

1 Regional background includes emissions from sources not in LA control e.g. Motorways outside of study area, Industrial sources, Domestic properties, Railways, Rural sources, Others

2 Local background includes emissions from sources LA have some influence over e.g. Primary A roads, Minor Roads and Point sources in and outside of study area

# Figure 3.5 Annual Mean NO<sub>2</sub> concentrations by source - Worcester Rd,

#### Bromsgrove



## **Bromsgrove District Council**

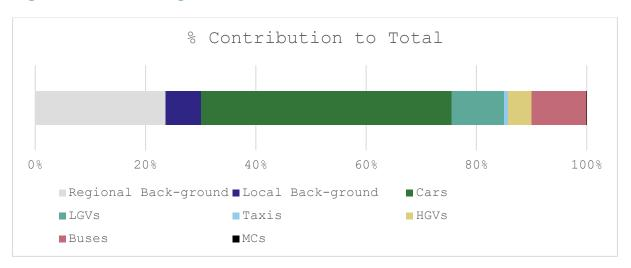


Figure 3.6 Percentage source contributions

The outcome of the source apportionment exercise demonstrates background concentrations contribute a significant proportion of the overall concentration of NO<sub>2</sub> measured within the Worcester Road AQMA, 30.04%. As the local authority is largely unable to influence regional background levels, and local background concentrations are predominately a result of traffic sources on other local roads, it is more useful to consider the source apportionment of the local traffic sources in isolation when developing actions for improving air quality.

Additionally, because of the non-linear relationship between NOx and NO<sub>2</sub> emissions it is more appropriate to consider total NOx (Nitrogen Oxides) emissions of the local traffic contribution for source apportionment, as shown in Figure 3.7 below.

#### **Bromsgrove District Council**

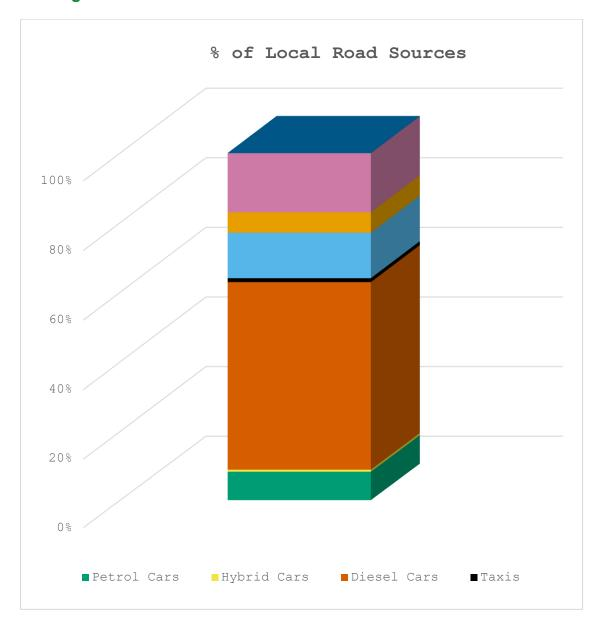


Figure 3.7 Local Road NOx proportions by vehicle type in Worcester Road, Bromsgrove AQMA

Cars are shown to comprise the largest proportion of traffic volume, 86.71% in Worcester Road AQMA contributing to 65% of vehicle source emissions.

Buses comprise just 1.65% of vehicles in Worcester Road AQMA but contribute a much larger proportion,14.21%, of vehicle emissions.

Light Goods Vehicles (LGV) comprise 8.48% of the traffic volumes in Worcester Road AQMA but contribute 13.50% of vehicle emissions.

Heavy Good Vehicles (HGV) make up 1.32% of vehicles in Worcester Road AQMA and contribute 6.07% of vehicle source emissions.

### **Bromsgrove District Council**

# **3.4 Required Reduction in Emissions**

The source apportionment assessment demonstrates a reduction of 3.05% of emissions within Worcester Road, Bromsgrove AQMA would be necessary across all vehicle types to achieve 10% below the annual average of nitrogen dioxide objective within the AQMAs.

The assessment indicates a 5% reduction in emissions from cars or all vehicle types or a 25% targeted reduction in emissions from LGVs or buses would be sufficient to achieve compliance within the AQMA. Table 3.2 below summarises the reductions required.

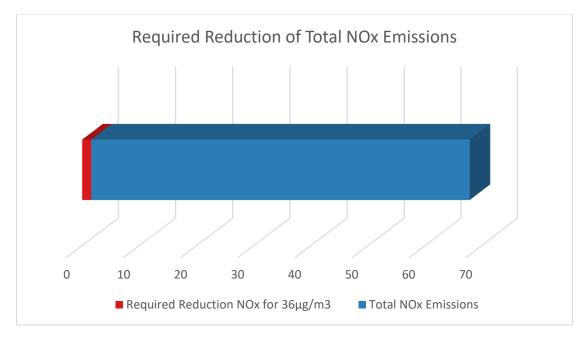
#### Table 3.2 Emission reduction required

Location	Emission Reductions Required to Meet -10% Objective (NO <sub>2</sub> )	All Vehicle Reduction to Meet -10% Objective (NOx)	Highest Roadside Contributor	2nd Roadside Contributor	Single Vehicle Reduction to Achieve Objective
Worcester Road, Bromsgrove	1.58	3.05%	Diesel Cars – 57.08%	LGV – 13.81%	Cars 5% or LGVs/Buses 25%

**Error! Reference source not found.** below shows the required reduction in NOx emissions to achieve compliance and total emissions in the Worcester Road, Bromsgrove AQMA.

## **Bromsgrove District Council**





# 3.5 Key Priorities

Bromsgrove District Council has identified the following priorities for the development and implementation of the air quality action plan:

#### Priority 1 – Reducing Emissions from Transport

Considering the outcomes of the source apportionment assessment a key priority is to implement direct interventions which reduce emissions of NO<sub>2</sub> from vehicles. Measures proposed include improvements to council operated fleets and public transport fleets, and revitalising ECO Driving training for council fleet drivers.

## Priority 2 - Public Health and Wellbeing

Air pollution impacts on human health and, therefore, a priority for Bromsgrove District Council are measures raising awareness, increasing community understanding and encouraging behavioural change to reduce individual's exposure to and impact on air quality.

Measures proposed, in conjunction with Public Health at Worcestershire County Council and WRS, include encouraging awareness through publicly available real time monitoring information, developing a communications plan, publicising via events such as annual Clean Air Day, working with local schools and supporting the behavioural change officer post at WRS.

### **Bromsgrove District Council**

### Priority 3 – Sustainable Travel and Transport

Increased uptake of more sustainable travel and transport options has a significant impact on reducing emissions from the local vehicle fleet and improving air quality. Sustainable measures proposed within the action plan include installation of additional public EV charging points and a strategy for future charging, bus service improvements, travel planning and delivery of the Local Cycle Walking and Infrastructure Plan (LCWIP).

#### Priority 4 - Planning for Future Development

Planning for future development to limit its impact or improve existing air quality and protect the future site occupants through good design or mitigation measures is a key priority. Building on existing local policy and guidance Bromsgrove District Council, in collaboration with local developers, have secured mitigation measures and financial contributions to reduce impacts of significant new developments at Perryfields Road, Whitford Road and the Former Market Hall Site.

Measures include contributions towards junction improvements within the Worcester Road AQMA and connecting network, public transport services and infrastructure, active travel links and the A38 corridor.

**Bromsgrove District Council** 

# 4 Development and Implementation of Bromsgrove District Council AQAP

# 4.1 Consultation and Stakeholder Engagement

This section to be completed for final version following completion of statutory and public consultation.

In developing/updating this AQAP, we have worked with other local authorities, agencies, businesses and the local community to improve local air quality. Schedule 11 of the Environment Act 1995 requires local authorities to consult the bodies listed in Table 4.1. <insert text here, e.g. In addition, we have undertaken the following stakeholder engagement:

- Website
- Articles in local newspaper
- Questionnaires distributed directly to households along major roads
- Etc.>

The response to our consultation stakeholder engagement is given in Appendix A: Response to Consultation.

#### Table 4.1 – Consultation Undertaken

Consultee	Consultation Undertaken		
The Secretary of State	<yes no=""></yes>		
The Environment Agency	<yes no=""></yes>		
The highways authority	<yes no=""></yes>		
All neighbouring local authorities	<yes no=""></yes>		
Other public authorities as appropriate, such as Public Health officials	<yes no=""></yes>		

#### **Bromsgrove District Council**

Consultee	Consultation Undertaken		
Bodies representing local business interests and other organisations as appropriate	<yes no=""></yes>		

# 4.2 Steering Group

A steering group was formed to progress a new AQAP in May 2024.

The group membership comprised officers from Bromsgrove District Council, Worcestershire County Council and WRS from public health, technical pollution (air quality), strategic planning, sustainability, highways and transport disciplines, and also representation from the NHS.

Group members:

- Judith Willis (Chair), Head of Community & Housing Services, Bromsgrove District Council
- Emily Barker, Head of Planning and Transport Planning, (Directorate of Economy and Infrastructure), Worcestershire County Council
- Adrian Allman, Technical Pollution (Principal Officer), Worcestershire Regulatory Services
- Alison Grimmett, Principal Planning Officer, Bromsgrove District Council
- Benjamin Agbasi, Sustainability and Property Manager, Worcestershire Acute Hospitals NHS Trust
- Heydi Horton, Technical Services (Air Quality Behavioural Change),
   Worcestershire Regulatory Services
- Mark Cox, Technical Services (Manager), Worcestershire Regulatory Services
- Mark Kelly, Principal Transport Planner, Worcestershire County Council
- Matthew Austin, Environmental Services Manager, Bromsgrove District Council
- Matthew Eccles, Climate Change Manager, Bromsgrove District Council

## **Bromsgrove District Council**

- Mike Dunphy, Strategic Planning and Conservation Manager, Bromsgrove District Council
- Molly Hanks, Technical Pollution (Technical Officer), Worcestershire Regulatory Services
- Natasha Friend, Place Planning Team (Principal Planner), Worcestershire County Council
- Rachel Cockayne, Public Health (Practitioner), Worcestershire County Council
- Sam Robins, Planning Officer, Bromsgrove District Council
- Chris Poole, Technical Pollution (Specialist Lead Officer Air Quality),
   Worcestershire Regulatory Services

### 4.2.1 Steering Group Activity

The Steering Group has overseen the development of this AQAP following the guidelines set out in Chapter 2 of LAQM.TG22 and with reference to best practice examples provided by Defra online and through events.

The Steering Group has met monthly between 21<sup>st</sup> May to 9<sup>th</sup> September 2024.

Going forward, it is anticipated the Steering Group will continue to meet less frequently and as part of a countywide focussed group to regularly review progress and impact of air quality improving interventions.

A separate Air Quality Public Health working group was established in 2023 to progress interventions and begin work on a strategy for improving air quality and public health across Worcestershire, following the finalisation of this AQAP and required works in other parts of the County at the end of 2024.

At the time of writing, the future focus, contributors, and responsibilities of the working group is under review with air quality partners. It is anticipated this will be resolved in the coming months and the group will be reformed and continue work in early 2025.

#### 4.2.2 Timeline of works

The timeline for the various stages and delivery of a revised countywide AQAP, and establishment of a new countywide Air Quality Strategy, were set out in the ASR

Bromsgrove District Council Air Quality Pagien Pan 2025 - 2030

# **Bromsgrove District Council**

2023. However, following the introduction of new enforcement policy by Defra in June 2023, it has been necessary to amend the planned framework to prioritise production of separate AQAPs for each district in Worcestershire with an AQMA.

Following discussions with Defra LAQM Team in September 2023, Bromsgrove District Council were granted an extension to the timeline for delivery of a draft AQAP to November 2024 in light of committed priorities elsewhere in the county.

Table 4.2 shows the timeline of works undertaken by the Steering Group and timescale for publication of final plan.

Timeline	Phase		
Sept – Oct 2023	Discussions with Defra LAQM team and establishment of revised timeline for Bromsgrove District Council AQAP submission		
May 2024	Steering Group formed, and inaugural workshop held		
June – July 2024	Identification, filtering and shortlisting of potential measures and data gathering to enable modelling (quantifying impact) of measures		
August 2024	Impact Assessment of focus measures (cost benefit analysis). Complete Table 5.1 - Determine funding sources & KPIs (monitoring and evaluation), delivery timelines.		
Sept 2024	Drafting of AQAP report		
Oct - Nov 2024	Submission of Draft AQAP to Corporate Management Team, Bromsgrove District Council Cabinet, Director of Public Health for approval and revisions and Defra		
Dec 2024 – Feb 2025	2 month public and statutory consultation on Draft AQAP		
Feb - Mar 2025	Revisions and submission of Final AQAP for review by Corporate Management Team and approval by Political Committees at Bromsgrove District Council, and DoPH		
April 2025	Publication of Final AQAP and submission to Defra		
Mar - May 2026	First annual review and update for Annual Status Report		

#### Table 4.2 Timeline of Steering Group work and publication of plan

# **Bromsgrove District Council**

#### 4.2.3 Approach to shortlisting of measures and assessment of impact

All potential measures were subjected to an established measure selection process comprising two stages:

- Stage 1 Qualitative Assessment
- Stage 2 Impact Assessment/Cost Benefit Analysis

The process for both stages has been established with reference to LAQM guidance and review of available best practice AQAPs and is summarised in Figure 4.1 and Figure 4.2 below.

For the Stage 1 Qualitative Assessment the Steering Group member's professional expertise and knowledge were applied to potential measures to determine:

- an anticipated timeline for implementation,
- level of social and political support for measure,
- practicality of implementing within the AQMA,
- feasibility of delivery considering the above 3 categories
- potential reduction in NO2 emissions

The assessment also included identification of available sources of data to assist quantifying impact of measures progressed to the next stage or the potential for data becoming available within the lifetime of the AQAP. Further detail on the Stage 1 process is provided in Appendix C: Qualitative Assessment of Measures (Shortlisting).

The group also considered two other factors at this stage:

- sources impacted (e.g., cars, vans, buses, HGVs),
- identify potential funding sources or opportunities.

Measures were ranked based utilising a RAG (Red, Amber, Green) scale, and 4 groups of measures were established:

 Focus Measures - quantifiable or non-quantifiable shortlisted measures progressing to Stage 2 – Impact Assessment and shown in Table 5.1 and detailed in Section 5 AQAP Measures.

# **Bromsgrove District Council**

- 2. **Potential Future options -** measures with potential to be developed or delivered in future not shortlisted at this time due to timeline, lack of support, information or data, or practicality of delivery or combination of those. Further detail is provided in Appendix D.
- Measures not being pursued measures identified as non-deliverable due to social or political opposition, cost, lack of funding, practicality of delivery, or no or little AQ impact anticipated within the AQMA, or combination thereof. These are identified in Appendix B.
- 4. **In place** actions identified as already being delivered and contributing to air quality improvements at the time, not considered further.

The outcome of the Qualitative Assessment is shown in Appendix D: Outcomes of Stage 1 Shortlisting Process.

# Figure 4.1Stage 1: Qualitative Assessment of Measures

RAG	Timeline for implementation	Support for measure	Practical Application	Deliverability	Anticipated Air Pollutant reduction	Data to quantify impact	Progress to Stage 2 Impact Assessment	Potential to progress to Stage 2 in the future
Green	Within 5 years	Likely Social and political support	Feasible	Yes	Significant	Available		Potentially Within lifetime of AQAP
Amber	Potentially within 5 years	Potential social and/or political support	Potentially feasible	Potentially	Low to Medium impact or insufficient info to make a determination	Not available at time of draft plan, anticipated within 5 years	Yes/No (Green/Red)	Post lifetime of this AQAP, consideration for
Red	Greater than 5 years	Unlikely social and political support	Not feasible	No	Negligible or Negative	Not available or forthcoming in next 5 years		Unlikely to be progressed in the future

#### **Bromsgrove District Council**

AQ Improvement Cost		Negligible	small	medium	large	Very large
	1	2	3	4	5	
Neutral	8	8	16	24	32	40
Low	7	7	14	21	28	35
Low - Medium	6	6	12	18	24	30
Medium	5	5	10	15	20	25
Medium - High	4	4	8	12	15	20
High	3	3	6	9	12	15
High – Very High	2	2	4	6	8	10
Very High	1	1	2	3	4	5

#### Figure 4.2 Stage 2: Impact Assessment

For the Stage 2 Impact Assessment, a cost benefit analysis was applied to the identified focus measures.

Costs were scored according to the bandings identified below, adopted from LAQM guidance. The amounts for each measure were determined either from known costs, where a measure is currently being implemented, or application of professional experience and knowledge for measures at an earlier stage of development.

A numerical score identified in Figure 4.2, above, corresponding to the banding below was applied to each measure for the overall cost and the cost to local authority of the action taken, to determine an average cost score.

#### Table 4.3 Description of cost bandings

Cost Bandings	Anticipated overall costs		
Neutral	No additional cost or part of existing spend		
Low	<£10k		
Low - Medium	£10k – £50k		
Medium	£50k - £100k		
Medium - High	£100k - £500k		
High	£500k - £1m		
High – Very High	£1m - £10m		
Very high	> £10m		

### **Bromsgrove District Council**

The impact of measures were scored according to the bandings below. The bandings were determined from the source apportionment work and identified required reduction in NOx concentrations to achieve compliance within the AQMA.

AQ Impact	Proportion of Emissions Reduction	Approx equivalent concentration (NOx)
Negligible	<0.2%	<0.15 µg/m <sup>3</sup>
Small	0.2 – 1.5%	0.15 – 1 μg/m <sup>3</sup>
Medium	1.5 – 6%	1 – 4 µg/m³
Large	6 - 10%	4 - 7 μg/m <sup>3</sup>
Very Large	>10%	>7 µg/m³

## Table 4.4 Description of Air Quality Impact bandings

The impact of each measure was determined via modelling where sufficient and appropriate data was available to enable quantification. However, it is recognised, within guidance (LAQM.PG22), that it is easier to quantify some measures more than others. For example, a reduction in emissions can be calculated from improvements in combustion engines such as replacing a Euro Code (EC) IV fleet with EC VI vehicles. Other measures, such as those designed to encourage a change in travel behaviour, are more difficult to quantify as the likely number of removed vehicle journeys is unpredictable.

The approach taken has been to assume a negligible or small impact at best where it has not been possible to quantify the impact of a measure, and the application of professional experience and knowledge to determine which banding is most applicable. Further information on the approach to modelling is outlined within the next section.

An overall score for each measure was determined my multiplying the Cost score average by the Impact Score:

#### Cost Score Average (Overall cost + Cost to LA) x Impact Score = Overall Score

The measures are then ranked in order of overall score from highest to lowest which is reflected in Table 5.1. A summary of the assessment is provided in Appendix E: Outcomes of Stage 2 Impact Assessment.

#### **Bromsgrove District Council**

#### 4.2.4 Approach to modelling and quantification of measures

For modelling purposes, WRS has used the most recent available <u>Emissions Factor</u> <u>Toolkit</u> (EFT) v12.0.1 to calculate reduction in emissions of NOx (in g/km). This complies with LAQM guidance, and additionally is the approach used within the source apportionment studies.

For each quantifiable measure, WRS has used the EFT to calculate the reduction in emissions of NOx (in g/km) within the AQMA compared with the outcomes of the source apportionment studies. This complies with advice received from LAQM helpdesk operated by Bureau Veritas on behalf of Defra.

The EFT is published by Defra to assist local authorities in carrying out assessments of local air quality as part of LAQM duties under the Environmental Act 1995 as amended by the Environment Act 2021. The EFT allows users to calculate road vehicle pollutant emission rates for NO<sub>x</sub>, and other pollutants, for a specified year, road type, vehicle speed and vehicle fleet composition. It utilises COPERT v5.6 NO<sub>x</sub> and PM speed-based emissions factors as taken from the European Environmental Agency (EEA) emission calculation tool.

Output from the EFT is provided as total emissions of NOx in g/km (grammes per kilometres) broken down by vehicle type over specified link distance (length of AQMA) and period (year).

It should be noted that model outputs are based upon national fleet assumptions embedded within the Emissions Factor Toolkit (EFT). These may not be wholly representative of the local vehicle fleet composition. Therefore, where local data is available, such as bus fleet data, this has been used to update the corresponding assumptions within the EFT to provide outputs more representative of local fleet emissions.

Additionally, the results of the modelling approach should be considered as indicative only, rather than determined concentration reductions. Furthermore, the EFT does not include spatial impacts of street canyon effects, weather impacts or idling at junctions. Assessment of such impacts requires a more complex model, supporting data and resource which were not available during the production of this AQAP.

### **Bromsgrove District Council**

#### **Common Modelling Parameters**

The proportions of each vehicle type determined from the source apportionment studies for each AQMA has been used as a baseline for each modelling scenario.

A number of modelling scenarios using the latest toolkit (EFT 12.0.1) were ran with amendments to proportions of vehicle types from the source apportionment baseline determined from reductions to vehicle parcs projected by specific measure impacts with consideration for appropriate fleet growth factors in 2029-2030. Inputs and outputs of each modelled scenario are shown in Appendix K: Modelled Measures in the accompanying Technical Appendices document.

The' All Vehicle Type' option was selected for modelling impact of transition to EV, and the measures involving buses were run using 'Detailed Option 2' as required less detail for each vehicle type. All modelled scenarios were run providing outputs in emission rates of NOx (g/km) and additional breakdown by vehicle. Details of all model options are outlined within the EfT v12.0.1 User Guide.

A number of input parameters within the 'All Vehicle Type' option required additional detail determined from local fleet data or research of nationally available projections:

- Split between diesel and EV power trains for Rigid and Arctic HGVs from available DfT road traffic statistics and projections for 2023 2029.
- Petrol, Diesel and Low Emission Vehicle (LEV) splits for cars and LGVs were determined from the <u>National EV Insight and Support (NEVIS</u>) and DfT projections.
- Local taxi fleet data from 2023 was used as a baseline to determine proportions of diesel, hybrids and (Battery Electric Vehicles) BEV within fleet.
- Growth factors for 2029 have considered for all vehicle types except buses from NEVIS and DfT projections.

#### Modelled measures and parameters

**Measures supporting Electric Vehicle (EV) uptake**: Public EV Charging Points, EV Charging Strategy, Low Emission Vehicle Infrastructure (LEVI) Funding.

Reductions in emissions have been calculated utilising forecast data from NEVIS on EV uptake for car and LGV fleet in Bromsgrove District and Worcestershire.

## **Bromsgrove District Council**

Calculations have also taken into consideration vehicle growth in these fleets as forecast for 2029 within NEVIS, and from available Department for Transport (DfT) data<sup>7</sup>. The model scenario has been run assuming a Medium uptake of EV from NEVIS within the AQMA.

#### Bus fleet improvements.

Data was provided by WCC Highways of Diamond and First bus fleets as of June 2024, as the predominant service providers within the Bromsgrove District, which was used to determine a baseline source contribution.

The pre-defined Bus Fleet Euro Code Composition within the EFT was amended to reflect the local Eurocode compositions using the 'Bespoke Euro Fleet' option and model scenario run to determine the baseline as of 2023 for the source apportionment assessment.

The pre-defined Bus Fleet Euro Code Composition within the EFT for 2029 forecast was amended to reflect the projected fleet update to Eurocode VI using the 'Bespoke Euro Fleet' option and model run to determine reduced emissions within each AQMA.

The EFT outcomes for each measure and scenario in the AQMA were compared with the source apportionment emissions to forecast reduced emissions for the purposes of the Stage 2 Impact Assessment.

#### Local bus service improvements

A 25% increase in bus patronage on pre-pandemic levels has been determined as 0.9% uptake utilising available National Traffic Survey data (see section 5.1.9 for further information). This has been calculated to equate to a 0.57% reduction in car journeys in the AQMA (assuming the 0.9% uptake replaces journeys spread across a mix of modes of transport) has been assumed for modelling purposes.

<sup>7</sup> National Road Traffic Projections, 2022

#### **Bromsgrove District Council**

#### **4.2.5 Predicted Emissions Reduction**

The forecast emissions reduction in NOx (g/km) in the AQMA for 2029-30 from all the quantifiable measures has been compared to the source apportionment outcomes and required emission reduction to achieve compliance.

# Table 4.5 Predicted and required emissions reduction of NOx compared withtotal emissions from source apportionment in the AQMA.

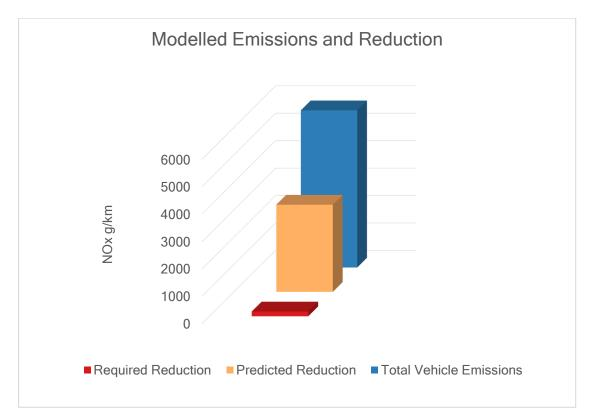
Source Name	All Vehicles Emissions NOx (g/km) <sup>1</sup>	Required Reduction NOx (g/km)²	2025 - 30 Modelled Reduction NOx (g/km) <sup>3</sup>	Reduction Achieved
Worcester Road	5729.597744	174.7527312	3186.244224	Yes

<sup>1</sup>All Vehicles Emission NOx (g/km) = Source Apportionment (2023) outputs <sup>2</sup>Required Reduction NOx (g/km) calculated from Source Apportionment (2023) assessment <sup>3</sup>Modelled Reduction NOx (g/km) calculated total of quantifiable measures (2029-30)

Further explanation on the modelling process, EFT outputs and modelled measures is provided is section 4.2.4 above. Inputs and outputs of each modelled scenario are shown in **Error! Reference source not found.** in the accompanying Technical Appendices document.

**Error! Reference source not found.** below shows the predicted modelled emissions reduction achieved (middle column) compared with total emissions within the AQMA determined from the source apportionment study (back) and the required emissions reduction to achieve target compliance of 36µg/m<sup>3</sup> (-10% AQO) (front).

#### **Bromsgrove District Council**





In accordance with advice from LAQM helpdesk consideration has been given to the date at which compliance is expected to be achieved, both with and without the implementation of the AQAP measures

The impact assessment indicates the proposed measures are sufficient to achieve compliance and the target of less than 10% below the current AQO for annual average NO<sub>2</sub> of  $40\mu$ g/m<sup>3</sup> in Worcester Road, Bromsgrove AQMA within the lifetime of this AQAP (2025-30).

It has not been possible to predict if compliance with the AQO or target of less than 10% below will be achieved without the measures in this AQAP due to the following factors:

- Limited available long term trend data (only 2 full calendar years 2022-23) since traffic levels returned to near pre-pandemic levels;
- Variability in climate weather has significant impact on concentrations of air pollutants in any given period and varies from season to season, year to year;

### **Bromsgrove District Council**

- Unpredictable impact of EV uptake without supporting charging infrastructure and the measures contained within this AQAP;
- Unpredictable bus fleet upgrade without Bus Service Improvement Plan and Enhanced Partnership intervention;
- Unpredictable impacts of behavioural change aspects.

Table 2.1 demonstrates the variability in air pollution concentrations and unpredictable nature of air quality trends. The monitoring data shows nitrogen dioxide concentrations have marginally declined between 2019 – 2023 year on year at most monitoring locations within Worcester Road, Bromsgrove AQMA, when removing the pandemic impacted years of 2020-21 from the trend analysis. The exception being Site location WR which has increased by 16% in that time.

#### **Bromsgrove District Council**

### 5 AQAP Measures

Table 5.1 shows the Bromsgrove District Council AQAP measures. It contains:

- a list of the actions that form part of the plan
- the responsible individual and departments/organisations who will deliver this action
- estimated cost of implementing each action (overall cost and cost to the local authority)
- expected benefit in terms of pollutant emission and/or concentration reduction
- the timescale for implementation
- how progress will be monitored

**NB:** Please see future ASRs for regular annual updates on implementation of these measures.

The following section provides more detail on the focus measures within this AQAP.

### **5.1 Focus Measures**

#### 5.1.1 Electric Vehicles – general

As part of the Net Zero agenda to reduce carbon emissions government propose to introduce a ban on the sale of new petrol and diesel vehicles in 2035.

The transition of the vehicle fleet from conventional internal combustion engine (ICE) powered vehicles to electric vehicles is predicted to deliver significant reductions in NOx emissions, nationally and locally.

In addition to reduced CO<sub>2</sub> and NOx emissions, the transition to a battery electric vehicle (BEV) fleet will contribute towards reduction in PM emissions from tailpipes and noise generated from road transport.

Local EV projections available from NEVIS have been utilised to model the predicted emissions reduction from the local car and van (LGV) fleet over the next 5 years (2024 – 2029). The NEVIS data predicts the local car fleet will comprise between

### **Bromsgrove District Council**

15.70% to 24.52% BEV by 2029. BEVs will also comprise 18.25% to 27.72% of the local LGV vehicle parc.

The results of modelling undertaken indicate the emissions reduction forecast from transition to BEV vehicle parc predictions will result in a 35.15% reduction in NOx emissions in Worcester Road, Bromsgrove AQMA by 2030.

This transition to high proportions of BEV within local vehicle parc requires supporting EV charging infrastructure (EVCI) to meet the growing demand.

A 2022 survey by Zap-Map highlighted that whilst 82% of EV drivers (nationally) have access to charging at home, 93% of EV drivers use public charging networks, most commonly motorway service areas and charge-points at supermarkets for opportunity charging. Workplace, public car parks and business sources such as hotels are also opportunity locations for charging. As the access to and reliability of public EVCI grows, the 26% of households in Bromsgrove without a private driveway for the installation of a chargepoint will be more likely to invest in an EV.

Local authority has a role to play in ensuring adequate levels of EVCI are available to support the transition to EV through the provision of charging in public car parks, on street charging or local hubs for those without ability to charge at home, and setting requirements of new residential and commercial development through planning policy.

Three shortlisted measures have been identified that will contribute towards greater provision of EVI and the emissions reduction forecast in the AQMAs:

- Public EV Charging Points (Bromsgrove District Council)
- EV Charging Strategy (Worcestershire County Council)
- Local Electric Vehicle Infrastructure (LEVI) Capital Funding

### 5.1.2 Public EV Charging Points

Bromsgrove District Council outline their approach and action plan to support EV uptake within the Council's <u>Ultra-Low Emission Vehicles Strategy</u>.

To support the transition of local vehicle parc to BEV, Bromsgrove District Council, in partnership with Redditch Borough Council, are progressing a scheme to create a comprehensive network of EV Chargers across both Local Authority areas. About

Bromsgrove District Council Air Quality Pagien 18 An 2025 - 2030

### **Bromsgrove District Council**

120 new chargers are set to be placed at 33 locations in the area, after the partnership councils agreed a long-term contract with EV infrastructure provider Zest.

Zest is backed by the government-sponsored Charging Infrastructure Investment Fund (CIIF) and will invest about £2.1m to provide the new infrastructure for the next 10 to 15 years after winning the contract. Zest will provide, operate, and maintain the chargers.

A rollout plan is now being developed, and the first of the new chargers are expected to be installed by early 2025 including 5 chargepoints in Bromsgrove Town Centre. In this initial phase the contract will mostly add more chargers to more council-owned car parks, while also bringing chargers to the councils' main workplaces.

- Emissions Reduction: 35% (part contribution)
- Sources impacted: Petrol and diesel cars, LGVs
- Cost: £1 million £10 million
- Funding Sources: Privately funded by contractor and funding partners

### 5.1.3 Worcestershire EV Charging Strategy

The <u>Local Electric Vehicle Infrastructure (LEVI)</u> Fund supports local transport authorities to plan and procure charging infrastructure (EVCI) solutions primarily for residents without dedicated off-street parking.

LEVI Capability funding has assisted the development of the <u>Worcestershire County</u> <u>Council's Electric Vehicle Charging (EVCI) Strategy</u> to support delivery of LEVI. At the time of writing (September 2024) the draft of the strategy is currently being consulted on with WCC due to adopt and publicise it later in the year. The strategy sets out the approach to the delivery of EVCI across the County over the next 5 years which will be delivered through the LEVI funding.

- Emissions Reduction: 35% (part contribution)
- Sources impacted: Petrol and diesel cars, LGVs
- Cost: £50k £100K
- Funding Sources: LEVI capability funding

### **Bromsgrove District Council**

### 5.1.4 LEVI Capital Funding

Following the publication of the Worcestershire EVCI strategy, LEVI capital funding will enable installation of on street charging to assist with transition to EVs for the 26% of Bromsgrove District households without off-street parking<sup>8</sup>.

Capital funding of £3.5m has been allocated to Worcestershire County Council for the delivery of EVCI across the County.

The funding is subject to the successful submission of a three-stage business case and approval from the Office of Zero Emission Vehicles (OZEV).

- Emissions Reduction: 35% (part contribution)
- Sources impacted: Petrol and diesel cars, LGVs
- Cost: £1million £10million
- Funding Sources: LEVI capital funding

#### **5.1.5 Bus Fleet Improvements**

Larger road vehicles, such as buses, contribute disproportionate amounts of NOx emissions compared to their numbers on local roads. Buses comprise 1.65% of vehicles contributing 14.21% of vehicle source emissions in Worcester Road, Bromsgrove AQMA.

Worcestershire County Council will work with bus operators to increase proportion of EC VI (Eurocode six) standard engine vehicles within the local fleet through the <u>Bus</u> <u>Service Improvement Plan</u> (BSIP) and an Enhanced Partnership (EP) agreement which was concluded in November 2023.

As of June 2024, 74% of the bus fleet operating within the AQMA are currently EC VI with EC V equipped with EGR (Exhaust gas recirculation) making up 20% and the remaining 5% consisting of EC IV buses or older.

<sup>&</sup>lt;sup>8</sup> Worcestershire County Council Electric Vehicle Charging Infrastructure (EVCI) Strategy Draft (2024)

### **Bromsgrove District Council**

At present there are currently no plans to convert the fleet serving Bromsgrove to electric. Application to future Zero Emission Bus Regional Areas (ZEBRA) funding rounds maybe considered in the future.

Therefore, it is likely improvements to local fleet will occur via cascading of EC VI buses from other parts of the Midlands.

A projection for the 2030 fleet of 100% EC VI has been assumed for modelling purposes based on the ambition of the Worcestershire County Council BSIP to achieve all EC VI across the County by 2025.

The result of modelling undertaken indicates the emissions reduction in NOx forecast of 8.79% in Worcester Road, Bromsgrove AQMA by 2030.

Additionally, this measure will contribute towards a reduction in PM<sub>2.5</sub> and carbon emissions generated from road transport.

- Emissions Reduction: 8.79%
- Sources impacted: Buses
- Cost: £1million £10million
- Funding Sources: Not yet identified

### 5.1.6 Behavioural Change Officer Post (Countywide Air Quality Strategy)

Actions to encourage behavioural change can deliver future and continuing benefits for air quality, carbon reduction and public health. WRS has funded a Behavioural Change Officer (BCO) post for up to 3 years from March 2024. The post is funded from s106 contributions from new planning developments to provide air quality improvements.

The BCO role will focus on working with schools and other community settings across the county, providing information and advice about local air quality, and encouraging sustainable behaviours, such as switching from short car journeys to active travel modes of transport. The BCO, working in close partnership with WCC Public Health, will utilise monitoring and survey data to inform future work programmes.

As a first step WCC Public Health, in collaboration with WRS, undertook an Air Quality Behaviour Change survey between February and May 2024 to establish Bromsgrove District Council Air Quality **Pagie**n **1 Bi** An 2025 - 2030

### **Bromsgrove District Council**

baseline behavioural patterns and understanding of air quality. A summary of the key findings from the survey are provided in Appendix F: Air Quality Survey Summary. In addition to contributing towards this AQAP for the Bromsgrove District, this work also forms part of the evolving Air Quality Strategy for Worcestershire. The vision for this strategy is to improve the health and wellbeing of the local population and provide air quality improvements across the county. The strategy will contribute towards compliance with national air quality standards and policy but extend beyond the specific focus of district AQAP's. The strategy will be a continuing area of work undertaken by collaboration between the Worcestershire district authorities, WRS and Public Health. At this time the strategy is at an early stage and will be developed further work once priority work, such as this AQAP, have been completed in 2024-2025.

This measure aligns with other Behavioural Change encouraging focus measures, specifically those progressed as part of the developing Air Quality Strategy for Worcestershire, Travel Choices and Sustainable Modes of Travel to School .

It has not been possible to quantify impacts of this measure, at this time, due to the early stage of development and the unpredictable outcomes of behaviour change actions. It is considered the measure has the potential to deliver a small, <1.5%, emissions reduction by 2030.

Additionally, this measure will contribute towards a reduction in PM<sub>2.5</sub> and carbon emissions and noise generated from road transport, reduce congestion, improve residents' health through increased activity and encourage long term sustainable and healthy travel behaviours within early age groups.

- Emissions Reduction: <1.5%
- Sources impacted: Petrol and diesel cars
- Cost: £100k £500k
- Funding Sources: s106 funds

### **Bromsgrove District Council**

### 5.1.7 Encouraging Awareness via Public Portal of Real Time Monitoring Data (Countywide Air Quality Strategy)

In February 2023, WRS were successful in a bid to the Defra Air Quality Grant Scheme 2022/23 to establish an enhanced real-time air quality monitoring network across Worcestershire. The scope of the bid was to establish a real-time air quality monitoring network across the main areas of air quality concern in Worcestershire for purposes of providing enhanced monitoring data on a range of pollutants. Additionally, the proposal included informing the public and vulnerable groups of the status of air pollution in real time to encourage behaviour change.

The scheme involves the installation of 'low-cost Air Quality Monitors' across the county which measure NO<sub>2</sub>, PM<sub>10</sub>, and PM<sub>2.5</sub>. Three of the twenty-six monitors across the county were installed in the Bromsgrove District between January and May 2024 and are funded to operate for 3 years. The sensors, known as 'Zephyrs' are provided, operated and serviced by Earthsense who also provide data access.

Earthsense and WRS have designed a publicly accessible portal to the real time monitoring data which launched in May 2024.

In addition to contributing towards this AQAP for Bromsgrove District Council, this work also forms part of the evolving Air Quality Strategy for Worcestershire – refer above for further information.

This measure aligns with other Behavioural Change encouraging focus measures, specifically those progressed as part of the developing Air Quality Strategy for Worcestershire, Travel Choices and Sustainable Modes of Travel to School .

It has not been possible to quantify impacts of this measure, at this time, due to the early stage of development and the unpredictable outcomes of behaviour change actions. It is considered the measure has the potential to deliver a small, <1.5%, emissions reduction by 2030.

Additionally, this measure will contribute towards a reduction in PM<sub>2.5</sub> and carbon emissions and noise generated from road transport, reduce congestion, improve residents' health through increased activity and encourage long term sustainable and healthy travel behaviours within early age groups.

• Emissions Reduction: <1.5%

#### **Bromsgrove District Council**

- Sources impacted: Petrol and diesel cars
- Cost: £100k £500k
- Funding Sources: Defra Air Quality Grant (90%) and 6 Worcestershire District Authorities match funding (10%)

#### 5.1.8 Air Quality Improvements from New Development

The <u>Bromsgrove District Local Plan (2011 - 2030)</u> sets out the Council's long-term vision and strategic context for promoting, distributing and delivering sustainable development and growth within the district until 2030.

The following strategic developments outlined within the Local Plan are identified as having the potential to impact on the Worcester Road, Bromsgrove AQMA:

- Perryfields Road Comprising 1300 dwellings, 200 unit (up to) extra care facility, up to 5 hectares of local employment land, a local centre with retail and community facilities, a first school, open space, recreational areas and sports pitches
- Whitford Road, Bromsgrove Comprising up to 505 dwellings, and associated community infrastructure, public open space with play facilities and small scale local retail

BDC has secured mitigation measures and financial contributions to reduce impacts of these significant new developments at Perryfields Road and Whitford Road.

Measures include contributions towards junction improvements within the Worcester Road AQMA and connecting network, public transport services and infrastructure, active travel links and the A38 corridor. Contribution requirements are phased periodically throughout the build-out time of these sites and not all contributions may be received or spent within the timeframe of this AQAP.

It has not been possible to quantify impacts of this measure, at this time, due to the early stage of the many varied schemes associated with the developments. It is considered the measure is likely to deliver a small impact, <1.5%, as a maximum within the timeframe of this AQAP.

### **Bromsgrove District Council**

Additionally, this measure will contribute towards a reduction in PM<sub>2.5</sub> and carbon emissions and noise generated from road transport, and improve residents' health through increased activity.

- Emissions Reduction: <1.5%
- Sources impacted: Petrol and diesel cars, LGVs
- Cost: >£10million
- Funding Sources: s106

### **5.1.9 Local Bus Service Improvements**

Worcestershire County Council's <u>Bus Service Improvement Plan</u> (BSIP) sets out the Local Transport Authority's ambition to promote the use of buses across the County. The BSIP outlines WCC's aspirations to improve Worcestershire's bus transport network, address congestion hotspots, increase frequency and reliability of services and review fare structures.

One of the headline targets within the BSIP is to increase bus patronage in Worcestershire by 25% of pre-pandemic levels by 2030.

Utilising National Traffic Survey<sup>9</sup> for data on Modes of Transport across region and in urban centres 2018-19 indicates Bus travel equates for 3.5% of travel on average between those two scenarios. A 0.57% reduction in car journeys in each AQMA has been assumed for modelling purposes as a result of 25% increase in bus patronage.

The result of modelling undertaken indicate the emissions reduction NOx forecast of 0.29% in Worcester Road, Bromsgrove AQMA by 2030.

Additionally, this measure will contribute towards a reduction in PM<sub>2.5</sub> and carbon emissions generated from road transport and noise generated from road transport, reduce congestion and improve residents' health through increased activity.

<sup>&</sup>lt;sup>9</sup> Nts9903 - Average number of trips by main mode, region and rural-urban classification of residence (trips per person per year): England, 2002 onwards

#### **Bromsgrove District Council**

- Emissions Reduction: <0.29%
- Sources impacted: Petrol and diesel cars
- Cost: £1million £10million
- Funding Sources: BSIP funding

#### 5.1.10 Bromsgrove Local Cycling and Walking Infrastructure Plan (LCWIP)

Government has set targets for half of all short urban journeys being walked, wheeled, or cycled by 2030 in their Cycling and Walking Investment Strategy (2017). To help to achieve this Worcestershire County Council are currently developing a <u>Local Cycling and Walking Infrastructure Plan (LCWIP)</u> for Bromsgrove District due for completion by March 2025.

The LCWIP, funded through Active Travel England, will set out cycling and walking improvement plans for the Bromsgrove District over a 10-year period and will form part of the Local Transport Plan (LTP5).,

It has not been possible to quantify impacts of this measure, at this time, due to the early stage of development and the unpredictable outcomes of behaviour change actions. It is considered the development stage of the measure is likely to deliver a negligible impact, <0.2%, emissions reduction by 2030 with the implementation stage predicted to deliver a small impact, <1.5%, as a minimum by completion of the programme.

Additionally, this measure will contribute towards a reduction in PM<sub>2.5</sub> and carbon emissions and noise generated from road transport, reduce congestion, and improve residents' health through increased activity.

- Emissions Reduction: <0.2% (Development Stage, <1.5% (Delivery Stage)
- Sources impacted: Petrol and diesel cars
- Cost: £50k £100k (Development stage), >£10m (Delivery Stage)
- Funding Sources: WCC, Active Travel England

### **Bromsgrove District Council**

#### 5.1.11 Raising Awareness Events (Countywide Air Quality Strategy)

The aim of this measure is to promote behavioural change and raise awareness of air pollution and positive action that can be taken through a programme of annual action days. An Air Quality Public Health working group was established in 2023 to assist with formation of AQAP measures and the group's initial collaborative event to raise awareness was <u>Clean Air Day</u> in June 2023, followed by Clean Air Night in January 2024.

At this time of writing, the future focus, contributors, and responsibilities of the working group is under review. Following resolution with air quality partners it is anticipated a programme of annual events will be scheduled as part of work towards the evolving Air Quality Strategy for Worcestershire in 2025 – refer to section 5.1.6 above for further information.

This measure aligns with other Behavioural Change encouraging focus measures, specifically those progressed as part of the developing Air Quality Strategy for Worcestershire, Travel Choices and Sustainable Modes of Travel to School .

It has not been possible to quantify impacts of this measure, at this time, due to the continuous application and the unpredictable outcomes of behaviour change actions. It is considered the measure is likely to deliver a negligible impact, <0.2%, emissions reduction by 2030.

Additionally, this measure will contribute towards a reduction in PM<sub>2.5</sub> and carbon emissions and noise generated from road transport, reduce congestion and improve residents' health through raised awareness, behavioural change and increased activity.

- Emissions Reduction: <0.2%
- Sources impacted: Petrol and diesel cars, LGVs
- Cost: £10k £50k
- Funding Sources: Not yet identified

#### 5.1.12 Communications Plan (Countywide Air Quality Strategy)

The formation of a countywide (county and district authorities) strategy for communicating messages, details of events and advice is considered a key Bromsgrove District Council Air Quality Pagien 1923 - 2030

### **Bromsgrove District Council**

component of the evolving Air Quality Strategy for Worcestershire - refer to section 5.1.6 above for further information.

At this time this is at an early stage of development, though many of the other measures outlined within this AQAP will be developed and incorporated within the Communication Plan.

It has not been possible to quantify impacts of this measure, at this time, due to the early stage of development and the unpredictable outcomes of behaviour change actions. It is considered the measure is likely to deliver a negligible impact, <0.2%, emissions reduction by 2030.

Additionally, this measure will contribute towards a reduction in PM<sub>2.5</sub> and carbon emissions and noise generated from road transport, reduce congestion, and improve residents' health through raised awareness and behavioural change or increased activity.

- Emissions Reduction: <0.2%
- Sources impacted: Petrol and diesel cars
- Cost: £10k £50k
- Funding Sources: Not yet identified

### 5.1.13 Encouraging awareness and behavioural change interventions linked to focussed real time monitoring data (Countywide Air Quality Strategy)

The aim of this measure is to utilise available real time monitoring in locations within proximity of poor air quality in Bromsgrove to inform actions to protect most vulnerable communities.

WRS in collaboration with WCC Public Health will work with identified local schools, communities and organisations to implement positive interventions and action through raising awareness of air pollution and encouraging behavioural change.

This measure will also utilise the outcomes of the baseline Air Quality Behaviour Change survey which was undertaken in 2024 by WCC Public Health. A summary of the key findings from the survey are provided in Appendix F: Air Quality Survey Summary.

### **Bromsgrove District Council**

In addition to contributing towards this AQAP for Bromsgrove District Council, this work also forms part of the evolving Air Quality Strategy for Worcestershire – refer to section 5.1.6 above for further information.

This measure aligns with other Behavioural Change encouraging focus measures, specifically those progressed as part of the developing Air Quality Strategy for Worcestershire, Travel Choices and Sustainable Modes of Travel to School .

It has not been possible to quantify impacts of this measure, at this time, due to the early stage of development and the unpredictable outcomes of behaviour change actions. It is considered the measure has the potential to deliver a negligible, <0.2%, emissions reduction by 2030.

Additionally, this measure will contribute towards a reduction in PM<sub>2.5</sub> and carbon emissions and noise generated from road transport, reduce congestion, and improve residents' health through raised awareness and behavioural change or increased activity.

- Emissions Reduction: <0.2%
- Sources impacted: Petrol and diesel cars
- Cost: £10k £50k
- Funding Sources: Not yet identified

#### 5.1.14 ECO Driving Training Scheme

Eco-driver training teaches fleet operatives to adopt a safer and more economic approach to driving. Emission reduction of local air pollutants is achieved through fuel management, and efficient vehicle use. It can also assist with meeting carbon reduction targets and reducing fuel (up to 6% estimated by Energy Saving Trust) and vehicle maintenance costs.

Training focuses on anticipating road conditions earlier, driving more smoothly, avoiding high revs and to obey speed limits. The negative impacts of vehicle idling, use of air conditioning and unnecessary drag/weight due to equipment like roof racks or carrying excessive amounts of equipment is also considered. Good vehicle maintenance such as maintaining the correct tyre pressures is also included.

### **Bromsgrove District Council**

Many employers, such as Bromsgrove District Council, use eco-driver training in conjunction with onboard vehicle telematics which continuously monitor driver performance. These systems can be used to reward good drivers and trigger re-training for under-performing drivers. Competition can be encouraged between drivers to achieve the best mpg figures or similar.

Eco-driver training at Bromsgrove District Council is contracted to a specialist third party to deliver the training. The current contract is due to expire shortly and BDC are presently assessing options for a new scheme allied with potential alternative fuel drive trains and depot infrastructure in the future.

It has not been possible to quantify impacts of this measure, at this time, due to the early stage of development. It is considered the measure has the potential to deliver a negligible, <0.2%, emissions reduction by 2030.

Additionally, this measure will contribute towards a reduction in PM<sub>2.5</sub> and carbon emissions and noise generated from road transport.

- Emissions Reduction: <0.2%
- Sources impacted: Council owned Light Duty Vehicles (Vans and cars) and Heavy-Duty Vehicles (maintenance vehicles such as Refuse vehicles RCVs)
- Cost: £10k £50k
- Funding Sources: Not yet identified

#### 5.1.15 Travel choices

Worcestershire County Council propose to refresh measures to promote sustainable travel choices focussed on web and app-based journey planners to provide travel information and promote sustainable modes of transport (Public Transport/Active Travel modes).

Previous schemes have achieved notable changes in travel mode choice across the county between 2004 and 2008. Based on surveys with representative samples of more than 4,000 people before and after travel choice schemes were introduced, there was a relative:

- Reduction of 7 per cent in car-as-driver trips per person per year
- Reduction of 4 per cent in car-as-passenger trips

Bromsgrove District Council Air Quality Pagien 196an 2025 - 2030

### **Bromsgrove District Council**

- Increase of 11 per cent in walking trips
- Increase of 19 per cent in bicycle trips
- Increase of 20 per cent in bus trips
- Estimated saving of around 3,900 tonnes of CO<sup>2</sup> per year from personal car use

This measure aligns with other Behavioural Change encouraging focus measures, particularly those progressed as part of the developing Air Quality Strategy for Worcestershire.

It has not been possible to quantify impacts of this measure, at this time, due to the early stage of development and the unpredictable outcomes of behaviour change actions. It is considered the measure has the potential to deliver a small, <1.5%, emissions reduction by 2030.

Additionally, this measure will contribute towards a reduction in PM<sub>2.5</sub> and carbon emissions and noise generated from road transport, reduce congestion and improve residents' health through increased activity.

- Emissions Reduction: <1.5%
- Sources impacted: Petrol and diesel cars
- Cost: £500k £1m
- Funding Sources: Not yet identified

#### 5.1.16 A38 Bromsgrove Route Enhancement Programme (BREP)

The A38 Bromsgrove Route Enhancement Programme (BREP) aims to provide additional highway capacity and promote walking and cycling as an alternative, through a range of improvements along the whole corridor. Phases 1 and 2 of the programme were completed in 2021. Phase 3 is currently in progress with a future Phase 4 being planned.

The BREP scheme covers improvements along the length of the A38 between Lydiate Ash (M5, Junction 4) to Hanbury Turn (junction with B4091 Hanbury Road), running from the north of Bromsgrove, along the east and to south of the AQMA.

Full details of the scheme can be found on the County Council's website below:

Bromsgrove District Council Air Quality Pagien 1917an 2025 - 2030

### **Bromsgrove District Council**

### A38 Bromsgrove Route Enhancement Programme (BREP) | Worcestershire County Council

It is considered the measure will have indirect benefits on the AQMA through active travel improvements and increased take up.

It has not been possible to quantify impacts of this measure, at this time, due to the unpredictable outcomes of behaviour change actions. It is considered the measure likely has the potential to deliver a negligible, <0.2%, emissions reduction within the AQMA by 2030.

Additionally, this measure will contribute towards a reduction in PM<sub>2.5</sub> and carbon emissions and noise generated from road transport, reduce congestion, and improve residents' health through increased activity.

- Emissions Reduction: <0.2%
- Sources impacted: All vehicle types
- Cost: >£10m
- Funding Sources: Department For Transport

#### 5.1.17 Sustainable Modes of Travel to School

It has been identified more support and resource is required to help schools within Bromsgrove develop Travel Plans and put into action.

Bromsgrove District Council with air quality partner Worcestershire County Council will encourage and support schools to become <u>ModeSHIFT star</u> accredited through the introduction and implementation of travel plans, cycling and create long-term change in travel habits for school aged children and their parents.

This measure aligns with other Behavioural Change encouraging focus measures, particularly those progressed as part of the developing Air Quality Strategy for Worcestershire, outlined above.

There are five schools located within, or in the vicinity, of Worcester Road, Bromsgrove AQMA Coventry Street with an estimated 3786 pupils in attendance as

### **Bromsgrove District Council**

of August 2024. Utilising data from the National Traffic Survey<sup>10</sup> indicates that 33% of pupils travel to school by car or van which equates to 1249 journeys twice a day within the AQMA on weekdays during school term time.

This measure is at an early stage of development and the outcomes of behaviour change actions are unpredictable. However for purposes of modelling impact of this measure a 10% reduction in school travel by car/van in participating schools is considered feasible and it is anticipated the measure will deliver a small impact as a maximum, <1.5%, emissions reduction by 2030.

Additionally, this measure will contribute towards a reduction in PM<sub>2.5</sub> and carbon emissions and noise generated from road transport, reduce congestion, improve residents' health through increased activity and encourage long term sustainable and healthy travel behaviours within early age groups.

- Emissions Reduction: <1.5%
- Sources impacted: Petrol and diesel cars, LGVs
- Cost: £100k £500k
- Funding Sources: Not yet identified

### 5.1.18 Bus stop infrastructure – bus shelter provision

Worcestershire County Council propose to improve and upgrade bus shelters to promote bus use and increase modal shift from cars to public transport. This measure would include display screens to provide up to date information such as service routes. Potentially this measure would be delivered as part of the <u>Bus Service</u> <u>Improvement Plan</u> (BSIP) and Enhanced Partnership (EP).

It is considered the measure is likely to deliver a negligible impact, <0.2%, emissions reduction by 2030.

<sup>&</sup>lt;sup>10</sup> nts0613 National Traffic Survey - school modes of transport

### **Bromsgrove District Council**

Additionally, this measure will contribute towards a reduction in PM<sub>2.5</sub> and carbon emissions and noise generated from road transport, reduce congestion and improve residents' health through increased activity such as walking to bus stops.

- Emissions Reduction: <0.2%
- Sources impacted: Petrol and diesel cars
- Cost: £500k £1m
- Funding Sources: Not yet identified

### 5.1.19 Demand Response Travel

Demand responsive transport (DRT) offers an alternative transport option to fixed route public transport services and to private vehicle use. It helps people make essential local journeys within a defined area, and offers residents and visitors transport within a zoned area and to specific places of interest outside of the zone.

The service can also provide journeys to connecting transport services, such as other local buses or to local train stations.

Passengers can request transport through an app for a specific time or to arrive at their destination at a specific time and this will give a selection of boarding times available. Transport will collect the passenger from a designated pick-up point and will drop off at the required location. Unlike fixed route bus services, the service is flexible depending on the destinations and collection points.

The <u>Worcestershire on Demand (WoD)</u> initiative is currently operating within parts of Bromsgrove District with plans to expand to the eastern areas of the district within the lifetime of this AQAP.

The initial outcomes of the pilot WoD was reported within the <u>Bus Service</u> <u>Improvement Plan</u> (BSIP) in July 2021: 600 journeys per week across Bromsgrove and Malvern, 6 days per week.

It has not been possible to quantify impacts of this measure, at this time, due to the early stage of development. However based upon above data it is considered the measure has the potential to deliver a negligible impact, <0.2%, emissions reduction by 2030.

### **Bromsgrove District Council**

Additionally, this measure will contribute towards a reduction in PM<sub>2.5</sub> and carbon emissions and noise generated from road transport, reduce congestion and improve residents' health through increased activity.

- Emissions Reduction: <0.2%
- Sources impacted: Petrol and diesel cars
- Cost: £500k £1million
- Funding Sources: Not yet identified

### 5.1.20 Bromsgrove District Council Vehicle Fleet Upgrade - Refuse Collection Vehicles

Reducing the emissions from its own vehicle fleet is a priority for Bromsgrove District Council and to this end the council have a rolling programme of vehicle replacement.

The replacement of current Refuse Collection Vehicles (RCV) with newer EC VI (Eurocode 6) vehicles are planned within the lifetime of this AQAP. RCVs contribute to the emissions attributable to HGVs which make up 6.07% of local road source emissions in Worcester Road, Bromsgrove AQMA.

The council are exploring the potential to transition to an electric fleet and depot in the future, but it is at too early stage of development to determine impacts on the AQMA at this time.

Additionally, the council are also exploring the potential to transition to alternative fuel additives such as Hydrotreated Vegetable Oil (HVO) but there are no firm plans at this time.

Given the limited number of daily movements through the AQMA, on average less than 1 a day, it is considered the measure is likely to deliver a negligible impact, <0.2%, emissions reduction by 2030.

Additionally, this measure will contribute towards a reduction in PM<sub>2.5</sub> and carbon emissions generated from road transport.

- Emissions Reduction: <0.2%
- Sources impacted: HGVs
- Cost: £1million £10million

#### Bromsgrove District Council Air Quality Pagien 2011 n 2025 - 2030

50

#### **Bromsgrove District Council**

• Funding Sources: Bromsgrove District Council

Measure No.	Measure	Category	Classification	Estimated Year Measure to be Introduced	Estimated / Actual Completio n Year	Organisations Involved	Funding Source	Defra AQ Grant Funding	Funding Status	Estimated Cost of Measure	Measure Status	Target Reduction in Pollutant / Emission from Measure	Key Performance Indicator	Progress to Date	Comments / Potential Barriers to Implementation
1	EV Charging Strategy	Promoting Low Emission Transport	Procuring alternative Refuelling infrastructure to promote Low Emission Vehicles, EV recharging, Gas fuel recharging	2025	2025	WCC, BDC	LEVI capability funding	N	Fully Funded	£50k - £100k	Implementati on	35%*	Publication of Strategy	Funding secured	public consultation summer 2024, adoption of final strategy late 2024/early 2025
2	Public EV Charging Points	Promoting Low Emission Transport	Procuring alternative Refuelling infrastructure to promote Low Emission Vehicles, EV recharging, Gas fuel recharging	2024	2025	WCC, <b>BDC</b>	Government sponsored Charging Infrastructure Investment Fund	Ν	Funded	£50k-£100k	Implementati on	35%*	Installation of chargepoints. Number of vehicles charging / number of new users	Installation of 5 additional public chargepoints in Bromsgrove Town due by spring 2025	Contract with supplier for 10+ years, potentially further charge points in lifetime of AQAP
3	LEVI Capacity Funding	Promoting Low Emission Transport	Procuring alternative Refuelling infrastructure to promote Low Emission Vehicles, EV recharging, Gas fuel recharging	2025	2029	WCC, BDC	£3.4m local EV Infrastructure Fund	Ν	Fully Funded (subject to business case process)	£1 million - £10 million	Planning	35%*	Number of EV chargers installed	Planning Phase	subject to 3- stage business case process
4	Bus fleet improvem ents (local bus services)	Promoting Low Emission Transport	Public Vehicle Procurement - Prioritising uptake of low emission vehicles	2025	2026	Bus Operators, WCC, WRS	Not Yet Identified	N	To Be Confirme d	£1 million- £10million	Planning	9%	% of bus fleet Euro 6	Planning Phase	Funding availability, Operator Agreement
5	Countywi de AQ Strategy - Behaviour al Change Officer Post	Public Information	Via other mechanisms	2024	2026	WRS	S106	N	Funded	£100k - £500k	Implementati on	<1.5%	Future Stakeholder engagement	post begun 25/02/24	
6	Countywi de AQ Strategy - Encouragi ng awarenes s via Public Portal of real time	Public Information	Via the Internet	2024	2027	WRS, Earthsense, WCC, District Councils	Defra, Districts	Yes	Fully Funded	£100k - £500k	Completed	<1.5%	Number of website hits on public portal	Monitors deployed Jan 2024, Public Portal due April 2024	

Measure No.	Measure	Category	Classification	Estimated Year Measure to be Introduced	Estimated / Actual Completio n Year	Organisations Involved	Funding Source	Defra AQ Grant Funding	Funding Status	Estimated Cost of Measure	Measure Status	Target Reduction in Pollutant / Emission from Measure	Key Performance Indicator	Progress to Date	Comments / Potential Barriers to Implementation
	monitorin g data														
7	Air Quality Improvem ents from New Developm ent	Policy Guidance and Development Control	Air Quality Planning and Policy Guidance	2024	2035	WCC, BDC, Developers	s106 Funding	Ν	Funded	£1 million - £10 million	Planning	<1.5%	s106 agreements completed	2 Phased developments, Phase 1 of each dev being delivered, remaining are in planning stages	Subject to planning applications being approved for later phases. Big impacts delivered in later development phases
8	Local bus service improvem ents funded from Bus Service Improvem ent Plan (BSIP) and Enhanced Partnersh ip (EP)	Transport Planning and Infrastructure	Public transport improvements- interchanges stations and services	2026	2030	WCC, Bus Operators	BSIP funding	Ν	To Be Confirme d	£1 million - £10 million	Planning	<0.3%	Bus patronage (passenger demand)	Planning Phase	
9	Bromsgro ve Local Cycling and Walking Infrastruct ure Plan (Scheme Delivery)	Promoting Travel Alternatives	Intensive active travel campaign & infrastructure	2025	2035	WCC inc. Public Health, BDC, key stakeholders, Active Travel England	Active Travel England, Developer contributions	Ν	To Be Confirme d	>£10million	Planning	<1.5%	Scheme delivery monitoring (e.g. cycle counts)	Planning Phase	Funding Availability
10	Bromsgro ve Local Cycling and Walking Infrastruct ure Plan (Develop ment)	Promoting Travel Alternatives	Intensive active travel campaign & infrastructure	2024	2025	WCC inc. Public Health, BDC, key stakeholders, Active Travel England	WCC, Active Travel England	Ν	Fully funded	£50k-£100k	Planning	<0.2%	LCWIP completed by March 2025	Planning Phase	
11	Countywi de AQ Strategy - Raising awarenes s events	Public Information	Other	2023	Ongoing	WCC Public Health, WRS	Not yet identified	Ν	To be confirmed	£10k-50k	Implementati on	<0.2%	Support minimum of 3 national events. Number of events attended. Number of	Clean Air Day 06/2023, Clean Air Night 01/2024 promotion undertaken. Further events planned for 2024	

Measure No.	Measure	Category	Classification	Estimated Year Measure to be Introduced	Estimated / Actual Completio n Year	Organisations Involved	Funding Source	Defra AQ Grant Funding	Funding Status	Estimated Cost of Measure	Measure Status	Target Reduction in Pollutant / Emission from Measure	Key Performance Indicator	Progress to Date	Comments / Potential Barriers to Implementation
													people engaged		
12	Countywi de AQ Strategy - Communi cations Plan	Policy Guidance and Development Control	Other	2025	Ongoing	WCC Public Health, WRS	Not yet identified	N	To be confirmed	£10k-50k	Planning	<0.2%	Production of communication plan	Planning Phase	
13	Countywi de AQ Strategy - Encouragi ng awarenes s and behaviour al change interventi ons linked to focussed real time monitorin g data	Public Information	Via other mechanisms	2024	2027	WRS, <b>WCC</b> , District Councils	Not Yet Identified	N	To Be Confirme d	£10k-50k	Planning	<1.5%	Number of responses to survey, hits on website, data captured. Changed behaviour identified from repeat survey in future	Baseline AQ Survey completed Feb - May 2024	
14	Eco Driving Training/ Scheme	Vehicle Fleet Efficiency	Driver training and ECO driving aids	2025	Ongoing	BDC	BDC	N	To Be Confirme d	£10k-50k	Planning	<0.2%	Number of operatives completing training	Planning Phase	
15	Travel Choices	Promoting Travel Alternatives	Intensive active travel campaign & infrastructure	2025	2030	WCC inc. Public Health, BDC, key stakeholders - schools, UoW	Not Yet Identified	N	To Be Confirme d	£50k - £100k	Planning	<1.5%	Number of walking, cycling, scooting and number of participating organisations and activities delivered	Planning Phase	Funding availability
16	A38 BREP MRN Scheme - active travel and bus infrastruct ure enhance ments	Traffic Management	Strategic highway improvements, Re-prioritising road space away from cars, including Access management, Selective vehicle priority, bus priority, high vehicle	2024	2026	wcc	DfT	N	Phase 3 Fully Funded	>£10million	Implementati on	<0.2%	Completion of works	In Delivery	

Measure No.	Measure	Category	Classification	Estimated Year Measure to be Introduced	Estimated / Actual Completio n Year	Organisations Involved	Funding Source	Defra AQ Grant Funding	Funding Status	Estimated Cost of Measure	Measure Status	Target Reduction in Pollutant / Emission from Measure	Key Performance Indicator	Progress to Date	Comments / Potential Barriers to Implementation
			occupancy lane												
17	Travel to school	Promoting Travel Alternatives	School Travel Plans	2025	2030	WCC inc. Public Health, BDC, Schools & Colleges	Not Yet Identified	N	To Be Confirme d	£100k-£500k	Planning	<1.5%	Number of walking, cycling, scooting, car, and park & stride trips; Number of participating schools and of activities delivered	Planning Phase	Funding availability
18	Bus stop infrastruct ure – bus shelter provision	Transport Planning and Infrastructure	Public transport improvements- interchanges stations and services	2025	2030	WCC, Bus operators	Not Yet Identified	N	To Be Confirme d	£500k- £1million	Planning	<0.2%	Bus patronage (passenger demand)	Planning Phase	Funding availability
19	Demand Response Travel (DRT)	Alternatives to private vehicle use	Other	2024	2025	WCC, Bus Operators, BDC	WCC	N	To Be Confirme d	£1million- £10m	Implementati on	<0.2%	Bus patronage (passenger demand)	Planning Phase	funding availability
20	BDC Vehicle Fleet Upgrade - Refuse Collection Vehicle and other Heavy and Light Commerc ial Vehicle Upgrades	Promoting Low Emission Transport	Public Vehicle Procurement - Prioritising uptake of low emission vehicles	2024	2029	BDC	BDC	N	Funded	£1 million- £10million	Implementati on	<0.2%	Replacement of vehicles	Rolling replacement programme	

\*Part contribution

### Bromsgrove District Council

### **Appendix A: Response to Consultation**

Table A.1 – Summary of Responses to Consultation and Stakeholder Engagement on the AQAP

Consultee	Category	Response
<insert consultee="" e.g.<br="">Chamber of Commerce&gt;</insert>	<insert category="" e.g.<br="">Business&gt;</insert>	<insert and="" buses="" business="" consider="" cycles;="" disagree="" e.g.="" favour="" harm="" high="" in="" it="" members="" of="" on="" parking="" plan="" remove="" street="" text="" to="" will="" with=""></insert>

### **Appendix B: Reasons for Not Pursuing Action Plan Measures**

Table B.1 – Action Plan Measures Not Pursued and the Reasons for that Decision	

Action category	Action description	Reason action is not being pursued (including Stakeholder views)
Promoting Low Emission Transport	Clean Air Zone or Low Emission Zone	Bromsgrove District Council are not one of the LA mandated or supported by government to implement a Clean Air Zone or undertake a feasibility study to do so supported by Clean Air Funding in 2017. Research indicates significant resource: research, data, studies, costs and time are required in setting up a CAZ. No such resource is currently available. Additionally determined focus measures are anticipated to deliver required reductions without requirement for consideration of a CAZ.
Promoting Low Emission Transport	Procuring alternative refuelling infrastructure other than EV recharging such as Biofuels, Compressed Natural	Not feasible to focus on numerous alternative fuel technology infrastructure within lifetime of this AQAP. Focus on EV which has greatest impetus from national policies, manufacturing industry and

	Action category	Action description	Reason action is not being pursued (including Stakeholder views)
		Gas (CNG) or Liquid Natural Gas	public support at this time. Potential for hydrogen in
		(LNG), Hydrogen	future but in infancy locally at this time.
	Promoting Low Emission Transport	Emission Based Parking or Permit	Unlikely to be a cost-effective measure considering
		Charges	research, data, studies, costs and time required to
			deliver and emissions reduction required to achieve
			compliance within lifetime of AQAP.
,	Promoting Travel Alternatives	Promote use of inland waterways to	Considered unlikely to provide significant impact in
		move freight as a low emissions	reducing NOx in AQMAs.
		alternative	
	Traffic Management	Low Traffic Neighbourhoods (LTNs)	Designed to reduce traffic in residential streets,
			rather than Strategic Road Network. Not feasible
			within characteristic of AQMA or primary bus routes
	Traffic Management	Speed reduction to 20mph zone	Research indicates lack of real time studies
			available focussing on AQ impact. Additionally
			considered unfeasible on Strategic Road Network
			characteristic in the AQMAs.

Action category	Action description	Reason action is not being pursued (including Stakeholder views)
Traffic Management	Road User Charging/Congestion Charging	Similar to CAZ (above) significant resource required to implement. Unlikely to be actioned within lifetime of this AQAP, not supported and determined focus measures are anticipated to deliver compliance with current AQO without need for such a scheme.
Traffic Management	Anti Idling Enforcement (Fixed Penalty Notices issue for stationary idling when parked under The Road Traffic (Vehicle Emissions) (Fixed Penalty) (England) Regulations 2002	Insufficient data on impact of idling in AQMA and no clear evidence on AQ benefits. Additionally, unlikely support for measure and significant cost to operate, maximum FPN £20 only. Anti idling outside schools, or other environments, campaign may be considered separately as part of raising awareness and encouraging behavioural change actions.
Traffic Management	Vehicle priority and High Occupancy Vehicle (HOV) lanes	Not considered feasible or supported due to limited road space in AQMAs
Traffic Management	Testing Vehicle Emissions and issue of FPNs for non-compliance	Not supported at this time or likely to be delivered within lifetime of this AQAP.

Action category	Action description	Reason action is not being pursued (including Stakeholder views)
Traffic Management	Workplace Parking Levy (WPL) - a charge LA can impose on employers and education organisations based on the number of parking spaces provided	Unlikely to be a cost-effective measure considering research, data, studies, costs and time required to deliver and emissions reduction required to achieve compliance within lifetime of AQAP. Not supported at this time or likely to be delivered within lifetime of this AQAP.
ransport Planning and Infrastructure	Removing some bus stops to reduce dwell times and journey times	Concern this would discourage public transport users and is counter intuitive to encouraging behavioural change aspects of this plan and other local strategies.
Vehicle Fleet Efficiency	Vehicle Retrofitting programmes – fitting devices to reduce emissions such as Diesel Particulate Filters (DPF) to buses	Evidence that retrofitting programmes do not deliver required benefits over time. Costly and more efficient in long term to replace vehicle nearing end of life.

### **Appendix C: Qualitative Assessment of Measures (Shortlisting)**

	RAG	Timeline for implementation	Support for measure	Practical Application	Deliverability	Anticipated Air Pollutant reduction	Data to quantify impact	Progress to Stage 2 Impact Assessment	Potential to progress to Stage 2 in the future
	Green	Within 5 years	Likely Social and political support	Feasible	Yes	Significant	Available		Potentially Within lifetime of AQAP
7	Amber	Potentially within 5 years	Potential social and/or political support	Potentially feasible	Potentially	Low to Medium impact or insufficient info to make a determination	Not available at time of draft plan, anticipated within 5 years	Yes/No (Green/Red)	Post lifetime of this AQAP, consideration for
•	Red	Greater than 5 years	Unlikely social and political support	Not feasible	No	Negligible or Negative	Not available or forthcoming in next 5 years		Unlikely to be progressed in the future

#### Table C.1 Stage 1 Qualitative Assessment of Measures

Page 212

Stage 1 – a RAG qualitative stage using officer experience and professional opinion to filter out measures (specific to that AQMA(s)) for progressing to quantified Cost Benefit Analysis Stage 2 or including as a non-quantified focus measure. Filtering process considers timeline for deliverability, political and social support and practical application which combined determine deliverability within this AQAP and consideration as a focus measure. The first three categories are weighted in that if a measure has a red classification, it is not progressed to Stage 2 Impact Assessment at this time. The anticipated pollutant reduction and availability of data is then considered to determine if progress to quantification of the measure is appropriate. Measures are sorted according to deliverability and anticipated NO<sub>2</sub> reduction and shown in Appendix D in the groups outlined in section 4.2.3.

#### Key to categories in Stage 1 qualification of benefit of proposed and potential measures

Timeline for implementation – of measure such that is contributing to reduction in air pollution with consideration for lifetime of this AQAP.

Support for Measure – Political or social support for delivering action.

Page

213

Practical Application - can the action be practically implemented within the AQMA(s).

Deliverability - summary of above 3 categories to determine feasibility for delivering within lifetime of this AQAP

Anticipated Air Pollutant Reduction – in the context of this AQAP this relates specifically to reduction in concentration of nitrogen dioxide within current AQMAs. Measures classified Green are anticipated to deliver a significant measurable reduction in pollutant concentration, red classified measures are anticipated to not deliver any measurable impact or potentially even a detrimental impact within the AQMA. Amber classification is somewhere in between two extremes and includes measures where there is insufficient information at time of AQAP to make a firm determination.

Data to quantify impact – Availability of data to enable quantification of amount of pollutant reduction to assist in Stage 2 analysis of impact.

**Focus Measure** – Top quantifiable and non- quantifiable measures that Bromsgrove District Council and Air Quality Partners have determined will form focus of delivering within AQAP.

**Progress to Stage 2** – Progress to second stage of analysis of measures for formal quantification of impacts on pollutant concentration and cost of measure.

**Potential progress in future** – additional information on actions with potential for further progression as part of future works, policies or strategies for consideration within future updates to the AQAP. As the AQAP is a live document, the focussed actions will be updated with any additional measures with significant and cost benefit analysis during the lifetime of the plan.

### **Appendix D: Outcomes of Stage 1 Shortlisting Process**

### Table D.1 Outcomes of Shortlisting

Measure	Further detail	Timeline for implement- ation	Strategic support	Practical appli- cation	Deliver- ability	Antici- pated NO <sub>2</sub> reduction in AQMA	Data to quantify	Progress to Stage 2 Impact Assessment	Potential to progress to Stage 2 in future	Outcome
EV Charging Strategy	EV strategy developed in 2024	Within 5 years	Supported	Feasible	Yes	Significant	Available	Yes	N/A	Focus Measure
Public EV Charging Points	Installation of public/residential EV charging points/hubs to support transition of local vehicle parc to BEV	Within 5 years	Supported	Feasible	Yes	Significant	Yes	Yes	N/A	Focus Measure
Bus fleet improvements (local bus services)	Work with bus operators to aid their procurement of EuroCode 6 or above. Provide cleaner local bus fleet.	Within 5 years	Likely support	Feasible	Yes	Potentially Significant	Available	Yes	N/A	Focus Measure
Countywide AQ Strategy - Behavioural Change Officer Post	Funded Behavioural Change officer post for period of 2 years to focus on working with schools and communities across the County, utilising monitoring data to inform programmes	Within 5 Years	Likely support	Feasible	Yes	Potential Measurable Benefit in future	Potentially in lifetime of AQAP	Yes	N/A	Focus Measure

	Measure	Further detail	Timeline for implement- ation	Strategic support	Practical appli- cation	Deliver- ability	Antici- pated NO <sub>2</sub> reduction in AQMA	Data to quantify	Progress to Stage 2 Impact Assessment	Potential to progress to Stage 2 in future	Outcome
5	Countywide AQ Strategy - Encouraging awareness and behavioural change interventions linked to focussed real time monitoring data	Use of real time monitoring data in locations near schools and/or areas of deprivation to inform actions and work with local schools/ communities/ organisations to implement interventions through awareness and behaviour change	Within 5 Years	Likely support	Feasible	Yes	Insufficient info at this time	Potentially in lifetime of AQAP	Yes	N/A	Focus Measure
	Travel to School	Encourage and support schools to become ModeSHIFT star accredited through the introduction and implementation of travel plans. Support schools in implementing cycling and walking buses. Create long-term change in travel habits for school aged children and their parents.	Within 5 years	Supported	Feasible	Yes	Potential Measurable Benefit	Potentially within lifetime of AQAP	Yes	N/A	Focus Measure

	Measure	Further detail	Timeline for implement- ation	Strategic support	Practical appli- cation	Deliver- ability	Antici- pated NO <sub>2</sub> reduction in AQMA	Data to quantify	Progress to Stage 2 Impact Assessment	Potential to progress to Stage 2 in future	Outcome
ſ	Countywide AQ Strategy - Encouraging awareness via Public Portal of real time monitoring data	Publicly available real time monitoring data from 26 low-cost sensors (Zephyrs) installed around the County, monitoring range of pollutants and sources. To encourage public awareness and behavioural change.	Within 5 Years	Likely support	Feasible	Yes	Insufficient info at this time	Not available	Yes	N/A	Focus Measure
	Countywide AQ Strategy - Raising awareness events	Promoting behavioural change and awareness through programme of annual action days such as Clean Air Day, Clean Air Night, International Clean Air for Blue Skies Day	ongoing in lifetime of AQAP	Likely support	Feasible	Yes	Negligible	Not available	Yes	N/A	Focus Measure
	Countywide AQ Strategy - Communication Plan	Countywide (County and partners authorities) joined up communication for events/messaging/ website advice	Within 5 Years	Likely support	Feasible	Yes	Negligible	Not available	Yes	N/A	Focus Measure

Bromsgrove District Council Air Quality Action Plan 2025 - 2030

Page 216

	Measure	Further detail	Timeline for implement- ation	Strategic support	Practical appli- cation	Deliver- ability	Antici- pated NO₂ reduction in AQMA	Data to quantify	Progress to Stage 2 Impact Assessment	Potential to progress to Stage 2 in future	Outcome
Q	A38 BREP MRN Scheme - active travel and bus infrastructure enhancements	As well as highway junction improvements, A38 BREP includes a range of improvements to cycling and walking routes alongside and across the A38; A38 BREP to include traffic signal enhancements which will help buses cross the A38 corridor and new bus shelters with RTI systems	Within 5 years	Likely support	Feasible	Yes	Negligible	Not available	Yes	N/A	Focus Measure
212	Bus stop infrastructure – bus shelter provision	Improvements and upgrades to bus shelters that would include display screens to provide update info on routes etc.to promote modal shift to public transport. Potentially as part of Bus Service Improvement Plan / Enhanced Partnership.	Within 5 years	Likely support	Feasible	Yes	Negligible	Not available	Yes	N/A	Focus Measure

	Measure	Further detail	Timeline for implement- ation	Strategic support	Practical appli- cation	Deliver- ability	Antici- pated NO <sub>2</sub> reduction in AQMA	Data to quantify	Progress to Stage 2 Impact Assessment	Potential to progress to Stage 2 in future	Outcome
	Bromsgrove Vehicle Fleet Upgrade - Refuse Collection Vehicle	Fleet upgrades (Euro Code 6)	Within 5 years	Supported	Feasible	Yes	Negligible	Available	Yes	N/A	Focus Measure
J	LEVI Capacity Funding	Implementation of EV charging strategy	Potentially within 5 years but Up to 10 years	Supported	Feasible	Potentially	Significant	Yes	Yes	N/A	Focus Measure
	Local bus service improvements funded from Bus Service Improvement Plan (BSIP) and Enhanced Partnership (EP)	DfT has provided Worcestershire with indicative LTA BSIP funding for 2024/25 to enhance local bus services including the expansion of DRT services	Potentially within 5 years but up to 10 years	Likely support	Feasible	Potentially	Insufficient info at this time	Potentially Available	Yes	N/A	Focus Measure

Measure	Further detail	Timeline for implement- ation	Strategic support	Practical appli- cation	Deliver- ability	Antici- pated NO₂ reduction in AQMA	Data to quantify	Progress to Stage 2 Impact Assessment	Potential to progress to Stage 2 in future	Outcome
Bromsgrove Local Cycling and Walking Infrastructure Plan	Report setting out cycling, walking and wheeling plans over 10 year period. LCWIPs to form part of refreshed Local Transport Plan (LTP5). Sustrans developing Bromsgrove LCWIP on behalf of County during 2024/25	Potentially within 5 years but Up to 10 years	Likely support	Feasible	Potentially	Insufficient info at this time	Potentially within lifetime of AQAP	Yes	N/A	Focus Measure
Travel Choices	To refresh 'soft' measures to promote sustainable travel choice focussed on web and app-based journey planners - to provide travel information and promote sustainable modes (Public Transport/Active Travel)	Within 5 years	Likely support	Feasible	Potentially	Insufficient info at this time	Potentially within lifetime of AQAP	Yes	N/A	Focus Measure
Demand Response Travel (DRT)	Potential expansion of existing DRT (Bromsgrove On Demand) to eastern areas of district.	Within 5 years	Potential social and/or political support	Potentially Feasible	Potentially	Insufficient info at this time	Potentially Available	No	N/A	Focus Measure

Measure	Further detail	Timeline for implement- ation	Strategic support	Practical appli- cation	Deliver- ability	Antici- pated NO <sub>2</sub> reduction in AQMA	Data to quantify	Progress to Stage 2 Impact Assessment	Potential to progress to Stage 2 in future	Outcome
Driver training and ECO driving aids	ECO driving/driver skills development (for LA fleets) - Eco-driver training teaches fleet operatives to adopt a safer and more economic approach to driving. It can help to reduce fuel costs for the employer (estimated at up to 6% in the long term for fleets by the Energy Saving Trust) and reduces emissions of local air pollutants.	Insufficient info at this time to determine	Potential social and/or political support	Potentially Feasible	Insufficient info at this time to determine	Negligible	Potentially Available	No	N/A	Focus Measure
Air Quality Improvements from New Development	s106 Agreements identified for large developments - Perryfields & Whitford Rd	Potentially some impact within 5 years but up to 12 years	Likely support	Feasible	Potentially	Negligible	Not available	Yes	N/A	Focus Measure
Public Health vision for Worcestershire AQ Strategy	Aim and Vision as part of the Countywide Strategy for improving air quality and reducing impacts on health	Within 5 Years	Likely support	Feasible	Yes	Negligible	Not available	No	To be developed further as part of countywide AQ Strategy	Potential Future option

	Measure	Further detail	Timeline for implement- ation	Strategic support	Practical appli- cation	Deliver- ability	Antici- pated NO₂ reduction in AQMA	Data to quantify	Progress to Stage 2 Impact Assessment	Potential to progress to Stage 2 in future	Outcome
	Accelerate transition to EVs - businesses	Plan and install an ultra- rapid charging hub with no height barrier, to encourage the use of EVs by delivery and business vehicles, and taxis	Insufficient info at this time to determine	Insufficient info at this time to determine	Insufficient info at this time to determine	Insufficient info at this time to determine	Potential Measurable Benefit	Potentially available	No	Insufficient info at this time to determine	Potential Future option
כ	Accelerate transition to EVs - businesses	Charging facilities aimed at larger vehicles such as lorries and coaches, to encourage their use locally	Insufficient info at this time to determine	Insufficient info at this time to determine	Insufficient info at this time to determine	Insufficient info at this time to determine	Potential Measurable Benefit	Potentially available	No	Insufficient info at this time to determine	Potential Future option
	Active travel – clean air route finder	Development of a walking / cycling tool such as Clean Air Route Finder (cleanairroutes.london)	Insufficient info at this time to determine	Likely support	Feasible	Potentially	Insufficient info at this time to determine	Not available	No	Insufficient info at this time to determine	Potential Future option
	Accelerate transition to EVs – salary sacrifice	Encourage local businesses to introduce a salary sacrifice scheme for EVs	Insufficient info at this time to determine	Potential social and/or political support	Insufficient info at this time to determine	Insufficient info at this time to determine	Insufficient info at this time to determine	Not available	No	Insufficient info at this time to determine	Potential Future option

Bromsgrove District Council Air Quality Action Plan 2025 - 2030

Agenda Item 12d

Measure	Further detail	Timeline for implement- ation	Strategic support	Practical appli- cation	Deliver- ability	Antici- pated NO <sub>2</sub> reduction in AQMA	Data to quantify	Progress to Stage 2 Impact Assessment	Potential to progress to Stage 2 in future	Outcome
Accelerate transition to EVs - businesses	Campaign including roadshows, information, trial opportunities, partnerships with dealerships etc to encourage businesses to transition to EVs	Insufficient info at this time to determine	Insufficient info at this time to determine	Insufficient info at this time to determine	Insufficient info at this time to determine	Insufficient info at this time to determine	Not available	No	Insufficient info at this time to determine	Potential Future option
Council fleet route optimisation	Route optimisation to avoid AQMAs where possible by council fleet (RCVs in particular)	Insufficient info at this time to determine	Potential social and/or political support	Potentially Feasible	Potentially	Negligible	Potentially available	No	Insufficient info at this time to determine	Potential Future option
Countywide A0 Strategy: Link to workplace health schemes	health impacts. It is	Within 5 years	Likely support	Potentially Feasible	Potentially	Negligible	Not available	No	To be developed further as part of countywide AQ Strategy	Potential Future option
Countywide AC Strategy: Anti- idling schools campaign	Anti-idling initiatives in educational settings - for awareness-raising, campaign work and signage in the vicinity of schools can be an effective mechanism for reducing idling emissions from vehicles during	Within 5 years	Potential social and/or political support	Potentially Feasible	Potentially	Negligible	Not available	No	To be developed further as part of countywide AQ Strategy	Potential Future option

	Measure	Further detail	Timeline for implement- ation	Strategic support	Practical appli- cation	Deliver- ability	Antici- pated NO <sub>2</sub> reduction in AQMA	Data to quantify	Progress to Stage 2 Impact Assessment	Potential to progress to Stage 2 in future	Outcome
		school drop-offs and pick-ups.									
)	Active travel - bikeability	Roll out of adult / family bikeability training on a district wide basis, based from the community centres and other hubs	Insufficient info at this time to determine	Likely support	Feasible	Potentially	Negligible	Not available	No	Insufficient info at this time to determine	Potential Future option
)	Accelerate transition to EVs – salary sacrifice	Introduce a salary sacrifice scheme for Council employees to purchase an EV in a tax efficient manner	Insufficient info at this time to determine	Potential social and/or political support	Feasible	Potentially	Negligible	Not available	No	Unlikely	Potential Future option
	Freight Partnerships for town centre deliveries	Freight Quality Partnerships - Freight Quality Partnerships (FQPs) are groups and/or forums between the freight industry, local authorities, local businesses, the local community, environmental groups and others who may	Greater Than 5 Years	Not supported	Potentially Feasible	No	Potentially Significant	Not available	No	Likely as part of future Freight Strategy	Potential Future option

	Measure	Further detail	Timeline for implement- ation	Strategic support	Practical appli- cation	Deliver- ability	Antici- pated NO <sub>2</sub> reduction in AQMA	Data to quantify	Progress to Stage 2 Impact Assessment	Potential to progress to Stage 2 in future	Outcome
		have an interest in freight.									
Da	LA fleet improvements	LA fleet including gritters and minibuses, move to Euro 6 engines	Greater Than 5 Years	Likely support	Feasible	No	Potential Measurable Benefit from school buses	Potentially Available	No	Likely beyond lifetime of AQAP	Potential Future option
NCC 001	Emission control equipment for small and medium sized stationary combustion sources / replacement	NRMM - Non-Road Mobile Machinery (NRMM) means any mobile machine, transportable equipment or vehicle with or without bodywork or wheels which isn't intended for carrying passengers or goods on the road and which incorporates a combustion engine.	Likely beyond 5 years	Not supported	Feasible	No	Insufficient info at this time	Potentially Available	No	Likely beyond lifetime of AQAP	Potential Future option

	Measure	Further detail	Timeline for implement- ation	Strategic support	Practical appli- cation	Deliver- ability	Antici- pated NO₂ reduction in AQMA	Data to quantify	Progress to Stage 2 Impact Assessment	Potential to progress to Stage 2 in future	Outcome
	Fleet efficiency and recognition schemes (FORS)	Fleet Recognition Schemes Fleet Recognition Schemes are voluntary accreditation schemes which measure fleet performance and aim to drive up standards across areas such as fuel efficiency, vehicle emissions and safety.	Likely beyond 5 years	Not supported	Potentially Feasible	No	Insufficient info at this time	Potentially Available	No	Likely beyond lifetime of AQAP	Potential Future option
0000000	Freight Strategy	Freight Strategy to form part of refresh of LTP - review HGV routing	Likely beyond 5 years	Potential social and/or political support	Potentially Feasible	No	Insufficient info at this time	Likely not available until end of this AQAP	No	Will form part of LTP5	Potential Future option
Л	Mobility hubs	Mobility hubs bring together shared transport with public transport and active travel in spaces designed to improve the public realm for all.	Likely beyond 5 years	Potential social and/or political support	Potentially Feasible	No	Insufficient info at this time	Likely not available until end of this AQAP	No	Will be considered as part of LTP5	Potential Future option

Page 225

Bromsgrove District Council Air Quality Action Plan 2025 - 2030

74

Agenda Item 12d

	Measure	Further detail	Timeline for implement- ation	Strategic support	Practical appli- cation	Deliver- ability	Antici- pated NO₂ reduction in AQMA	Data to quantify	Progress to Stage 2 Impact Assessment	Potential to progress to Stage 2 in future	Outcome
D	LA Fleet Upgrade - Refuse Collection Vehicle and other Heavy and Light Commercial Vehicle Upgrades	Replace HCV and LCV fleet with BEV in future	Likely beyond 5 years	Potential social and/or political support	Potentially Feasible	No	Negligible	Potentially Available	No	Likely beyond lifetime of AQAP	Potential Future option
2000	LA Fleet Upgrade - Refuse Collection Vehicle and other Heavy and Light Commercial Vehicle Upgrades	Convert newly purchased HCV and LCV fleet to Hydrotreated Vehicle Oil (HVO) fuel source in future	Potentially within 5 years	Not supported	Feasible	No	Negligible	Potentially Available	No	Unlikely	Potential Future option

	Measure	Further detail	Timeline for implement- ation	Strategic support	Practical appli- cation	Deliver- ability	Antici- pated NO <sub>2</sub> reduction in AQMA	Data to quantify	Progress to Stage 2 Impact Assessment	Potential to progress to Stage 2 in future	Outcome
	Emissions charging/Clean Air Zones /Low Emission Zones (LEZ)	If your vehicle exceeds emission standards, you may have to pay a charge if you drive in a clean air zone	Greater Than 5 Years	Not supported	Potentially Feasible	No	Significant	Not available	No	Unlikely	Not being pursued
) ) 	HGV delivery access management - Bromsgrove Town centre	Routing/delivery planning - Efficient routing and delivery planning can help to reduce the number of journeys associated with deliveries, working with freight companies and other stakeholders.	Likely beyond 5 years	Not supported	Potentially Feasible	No	Insufficient info at this time	Insufficient info at this time to determine	No	Unlikely	Not being pursued
	Vehicle Retrofitting programmes	Retrofits/upgrades - Retrofitting a full Diesel Particulate Filer (DPF) can reduce particulate emissions by 85-99%. A partial DPF, can reduce particulate emissions by 30-50%.	Greater Than 5 Years	Not supported	Not Feasible	No	Insufficient info at this time	Insufficient info at this time	No	Unlikely	Not being pursued

	Measure	Further detail	Timeline for implement- ation	Strategic support	Practical appli- cation	Deliver- ability	Antici- pated NO₂ reduction in AQMA	Data to quantify	Progress to Stage 2 Impact Assessment	Potential to progress to Stage 2 in future	Outcome
<b>J</b>	Procuring alternative Refuelling infrastructure to promote Low Emission Vehicles other than EV charging	Fuel Additives - chemical treatments for engines that reduce exhaust emissions. Biofuels - Biodiesel is known to reduce emissions of particulate matter and hydrocarbons, but due to having a higher oxygen content it can result in higher NOx emissions. Gas refuelling - Compressed Natural Gas (CNG) or Liquid Natural Gas (LNG) are widely reported to significantly reduce CO2, PM and NOx emissions. Hydrogen vehicles- Hydrogen vehicles use hydrogen as a fuel for motive power.	Greater than 5 years or N/A	Not supported	Not feasible to focus on numerous options	No	Potential Measurable Benefit	Not available	No	Likely beyond lifetime of AQAP	Not being pursued
	Speed Reduction	Speed reduction to 20 mph zones.	Potentially within 5 years but up to 10 years	Not supported	Not Feasible	No	Insufficient info at this time	Not Available	No	Likely beyond lifetime of AQAP	Not being pursued

Measure	Further detail	Timeline for implement- ation	Strategic support	Practical appli- cation	Deliver- ability	Antici- pated NO <sub>2</sub> reduction in AQMA	Data to quantify	Progress to Stage 2 Impact Assessment	Potential to progress to Stage 2 in future	Outcome
Road Us Charging (F Congesti chargin	UC)/ with the primary reason	Greater Than 5 Years	Not supported	Potentially Feasible	No	Potential Measurable Benefit/ Insufficient info at this time	Not available	No	Unlikely	Not being pursued
Anti-idlir enforcem	Leaving engines running when parked (stationary idling) causes unnecessary emissions, wastes fuel and adds to noise levels. The Road Traffic (Vehicle Emissions) (Fixed Penalty) (England) Regulations 2002 and	Greater Than 5 Years	Not supported	Potentially Feasible	No	Potential Measurable Benefit/ Insufficient info at this time	Not available	No	Unlikely	Not being pursued

	Measure	Further detail	Timeline for implement- ation	Strategic support	Practical appli- cation	Deliver- ability	Antici- pated NO <sub>2</sub> reduction in AQMA	Data to quantify	Progress to Stage 2 Impact Assessment	Potential to progress to Stage 2 in future	Outcome
_		(FPNs) to drivers who allow their vehicle engines to run unnecessarily whilst the vehicle is stationary on the public highway.									
	Workplace Parking Levy, Parking Enforcement on highway	Workplace Parking Levy (WPL) - A Workplace Parking Levy (WPL) is a charge local authorities can make to employers and education organisations in their areas based on the number of parking spaces they provide that are regularly used by employees and students	Greater Than 5 Years	Not supported	Not Feasible	No	Insufficient info at this time	Not available	No	Unlikely	Not being pursued

Measure	Further detail	Timeline for implement- ation	Strategic support	Practical appli- cation	Deliver- ability	Antici- pated NO <sub>2</sub> reduction in AQMA	Data to quantify	Progress to Stage 2 Impact Assessment	Potential to progress to Stage 2 in future	Outcome
UTC, Congestion management, traffic reduction	Vehicle priority and High Occupancy Vehicle (HOV) lanes - Re- prioritising road space involves shifting road space away from one type of user to facilitate uptake by a different type of user. In the UK, vehicle priority schemes are usually aimed at providing more space for buses, taxis, bicycles and pedestrians. Urban Traffic Management Control (UTMC) systems allow different components within an area-wide traffic management systems to communicate and share information with each other.	Greater Than 5 Years	Not supported	Not Feasible	No	Negligible	Insufficient info at this time	No	Unlikely	Not being pursued
Testing Vehicle Emissions	If a local authority has designated an Air Quality Management Area., then the council can test vehicles at the roadside and issue fixed penalties to drivers whose vehicles fail.	Greater Than 5 Years	Not supported	Potentially Feasible	No	Negligible	Insufficient info at this time	No	Unlikely	Not being pursued

Measure	Further detail	Timeline for implement- ation	Strategic support	Practical appli- cation	Deliver- ability	Antici- pated NO₂ reduction in AQMA	Data to quantify	Progress to Stage 2 Impact Assessment	Potential to progress to Stage 2 in future	Outcome
Low Traffic Neighbourhood (LTNs)	A Low Traffic Neighbourhood – is a scheme introduced by the Government to try and reduce traffic in residential areas through a series of different measures. The aim is to lower the number of vehicles on the roads, increase the number of people walking or cycling, and reduce crime. Local residents and businesses can still use cars within LTNs, as well as receive visitors and deliveries, but non local traffic cannot drive through the area.	Greater Than 5 Years	Not supported	Not Feasible	No	Negligible	Not Available	No	Unlikely	Not being pursued
Bus stop rationalisation	Removing some bus stops to reduce dwell times and journey times	Greater Than 5 Years	Not supported	Not Feasible	No	Negligible	Not available	No	Unlikely	Not being pursued

## **Appendix E: Outcomes of Stage 2 Impact Assessment**

Table E.1	Outcomes of Impact Assessment
-----------	-------------------------------

Measure	Overall Cost	Cost Score	Funded	Cost to LA	Cost Score	Cost Score avg	Impact	Impact Score	Overall Score	Ranking
EV Charging Strategy	£50k - £100k	5	Y	£0	8	6.5	35%*	5	32.5	1
Public EV Charging Points	£100k- £500k	4	N	£0	8	6	35%*	5	30	1
LEVI Deliverability Funding	£1million- £10million	2	Y	£0	8	5	35%*	5	25	1
Bus fleet improvements (local bus services)	£1 million- £10million	2	N	£50k - £100k	5	3.5	8.80%	5	17.5	2
Countywide AQ Strategy - Behavioural Change Officer Post	£100k - £500k	4	Y	£0	8	6	<1.5%	2	12	3
Countywide AQ Strategy - Encouraging awareness via Public Portal of real time monitoring data	£100k - £500k	4	Y	<£10k	7	5.5	<1.5%	2	11	4
Air Quality Improvements from New Development	£1million- £10million	2	Y	£0	8	5	<1.5%	2	10	5

Measure	Overall Cost	Cost Score	Funded	Cost to LA	Cost Score	Cost Score avg	Impact	Impact Score	Overall Score	Ranking
Local bus service improvements funded from Bus Service Improvement Plan (BSIP) and Enhanced Partnership (EP)	£1 million- £10million	2	Y	£0	8	5	< 0.3%	2	10	5
Bromsgrove Local Cycling and Walking Infrastructure Plan (LCWIP) - Scheme Delivery	>£10 million	1	Y	£0	8	4.5	<1.5%	2	9	6
Bromsgrove Local Cycling and Walking Infrastructure Plan (LCWIP) - Development	£50k- £100k	5	Y	£0	8	6.5	< 0.2%	1	6.5	7
Countywide AQ Strategy - Raising awareness events	£10k-50k	6	N	£10k-50k	6	6	< 0.2%	1	6	8
Countywide AQ Strategy - Communications Plan	£10k-50k	6	N	£10k-50k	6	6	< 0.2%	1	6	8
Countywide AQ Strategy - Encouraging awareness and behavioural change interventions linked to focussed real time monitoring data	£10k-50k	6	N	£10k-50k	6	6	< 0.2%	1	6	8
Eco Driving Training/Scheme	£10k-£50k	6	N	£10k-50k	6	6	< 0.2%	1	6	8

Measure	Overall Cost	Cost Score	Funded	Cost to LA	Cost Score	Cost Score avg	Impact	Impact Score	Overall Score	Ranking
Travel Choices	£50k- £100k	5	N	£50k- £100k	5	5	< 0.2%	1	5	9
A38 BREP MRN Scheme - active travel and bus infrastructure enhancements	>£10 million	1	Y	£0	8	4.5	< 0.2%	1	4.5	10
Travel to school	£100k- £500k	4	N	£100k- £500k	4	4	< 0.2%	1	4	11
Bus stop infrastructure – bus shelter provision	£500k- £1million	3	N	£500k- £1million	3	3	< 0.2%	1	3	12
Demand Response Travel (DRT)	£1 million- £10million	2	N	£1 million- £10million	2	2	< 0.2%	1	2	13
BDC Vehicle Fleet Upgrade - Refuse Collection Vehicle and other Heavy and Light Commercial Vehicle Upgrades	£1 million- £10million	2	Y	£1 million- £10million	2	2	< 0.2%	1	2	13

Bromsgrove District Council Air Quality Action Plan 2025 - 2030

84

**Bromsgrove District Council** 

## **Appendix F: Air Quality Survey Summary**

The survey, conducted over three months (February to May 2024), gathered responses from 1326 participants, primarily adults aged 31 to 60, (50% of the respondents). Key findings include:

**Health Impact Awareness**: 35-43% of respondents expressed concern about air pollution's effects on health, while 56% understood that air pollution affects all ages but especially vulnerable groups like such as children, the elderly, and those with heart and lung conditions. Half of the respondents were aware that inhaled pollutants can reach the bloodstream and organs.

**Sources of Pollution**: 88% of respondents identified road traffic as the main source of outdoor air pollution, followed by home domestic burning (30%), industrial activities (28%), and construction (27%). For indoor air pollution, 60% linked it to outdoor sources, such as vehicle emissions, with cleaning products (42%) and solid fuel burning (39%) also significant. A small percentage cited alternative sources (something else), like such as garden fires and poor ventilation.

**Travel Habits**: Over half of the respondents (54%) travel less than 4 miles to work, and 58% primarily use cars. Short journeys (<2 miles) are also dominated by car use (44%).

**Air Quality Improvement**: Walking more (67%) was the most common suggestion for improving air quality, while 69% of respondents do not use log burners or open fires at home.

**Behavioural Change**: Respondents voiced concerns about public health, the environment, urban planning, and quality of life. These insights will inform strategies to raise awareness, reduce air pollution exposure, and promote air quality information. However, further targeted surveys to obtain more additional input from younger populations (students) is recommended for a comprehensive understanding

### **Bromsgrove District Council**

## Appendix G: Source Apportionment Assessment

This 'Source Apportionment Assessment' fulfils the requirements of the Local Air Quality Management (LAQM) process as set out in the Environment Act (2021), the Air Quality Strategy for England, Scotland, Wales and Northern Ireland 2007 and the relevant Policy and Technical Guidance documents.

Policy guidance (LAQM.PG22) requires a Local Authority to prepare an Air Quality Action Plan (AQAP) to ensure air quality standards or objectives are achieved in Air Quality Management Areas (AQMA). In order to develop an appropriate plan it is necessary to identify the sources contributing to the objective exceedances within the AQMA.

### **Source Apportionment Approach**

### **Emissions Factor Toolkit**

The source apportionment assessment has been undertaken generally following the process outlined in technical guidance. LAQM.TG22 (paragraph 7.111) advises that 'source apportionment may be undertaken using a simple spreadsheet approach. For example, where road traffic emissions are the principal concern, the percentage contribution to total NOx emissions may be calculated using the appropriate emission factors.' This approach has been adopted for the source apportionment assessment utilising Defra's Emissions Factor Toolkit (EFT) v12.0.1.

Copies of the EFT input and outputs are provided below in Appendix J: Emissions Factor Toolkit – Source Apportionment.

### **Traffic and Speed Data**

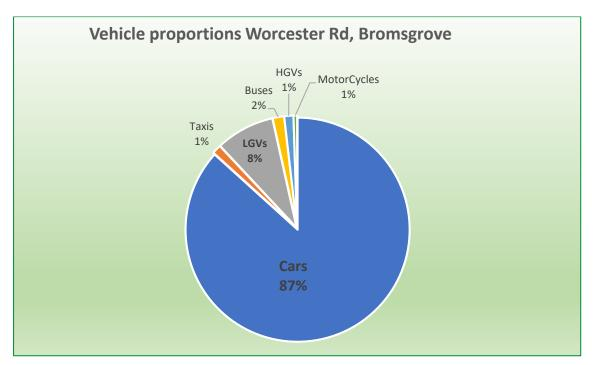
Total Traffic Surveys Ltd (TTS) were commissioned to undertake traffic counts and speed averages within the AQMA for the purposes of this source apportionment assessment.

### **Bromsgrove District Council**

TTS undertook 24-hour road traffic counts at a single location within the AQMA in March 2023. NB PC (peddle cycles) have not been included in the assessment as do not contribute towards emissions of air pollution.

Speed data was also recorded in March 2023 over a weekly period to provide a mean average for Northbound and Southbound traffic within the AQMA. The average speed data on each link (length of AQMA) has been incorporated into Emissions Factor Toolkit v12.0.1 to determine the percentage contribution from vehicles.

Appendix H: Traffic Data and Appendix I: Speed Data shows the traffic data and speed data recorded and utilised within this source apportionment assessment.



### Figure G. 1 Summary of vehicle proportions – Worcester Road, Bromsgrove

### **Bus Fleet Data**

Worcestershire County Council provided WRS with local bus fleet composition for Diamond Bus Group and First Bus Group who are the predominant service providers across the district. Additional research was undertaken to determine composition fleet services in the AQMA. The national Euro code compositions assumed in the EFT were amended accordingly to reflect the local circumstances providing a more

### **Bromsgrove District Council**

accurate EFT output. A copy of current fleet composition within the AQMA is provided below.

### Table G.1 Local Bus Fleet

Eurocode	Numbers in combined fleet in AQMA	Proportion of Fleet
1Pre-Euro I (Euro 1)		0%
2Euro I (Euro1)		0%
3Euro II (Coaches) (Euro 2)		0%
4Euro III (Euro 3)		0%
5Euro IV (Euro 4)		0%
6Euro V_EGR (Euro 5)	15	32%
7Euro V_SCR (Euro 5)		0%
8Euro VI (Euro 6)	32	68%
9Euro II SCRRF (Euro 2)		0%
10Euro III SCRRF (Euro 3)		0%
11Euro IV SCRRF (Euro 4)		0%

### **Monitoring Data**

In 2023, Bromsgrove District Council monitored annual mean nitrogen dioxide concentrations using passive diffusion tubes located across the district. Six diffusion tubes sites are located within the boundary of the Worcester Road, Bromsgrove AQMA. Plans showing the positions of diffusion tube monitoring locations is included in Figure 2.1 of the main report.

Table G.2 below shows the bias adjusted annual averages for nitrogen dioxide at the worst-case scenario monitoring location within the AQMA. This location has been used for the purposes of the source apportionment exercise.

Table G.2 Highest	<b>Annual Mear</b>	NO <sub>2</sub> Monitoring	Results in the	AQMA in 2023
Table ell ingliout	/ united into a			

Site ID	Site Name	X OS Grid Ref	Y OS Grid Ref	Distance to Relevant Exposure (m)	NO₂ Annual Mean Concentration (µg/m³) in 2023
WR	14 Hanover Street	395702	270423	0.0	36.6

### **Bromsgrove District Council**

### **Background and Local Contributions**

Technical guidance advises that determining '...the apportionment for NO<sub>2</sub> is not straightforward due to the non-linear relationship between the emissions of NO<sub>2</sub> and nitrous oxides (NOx). This is additionally complicated by the different proportions of NO<sub>2</sub> in the NOx emission for different sources, for example, petrol cars or diesel cars. The following advice therefore applies to NO<sub>2</sub> source apportionment:

Background contributions: the national maps will give the total background NO<sub>2</sub> concentration. This should be apportioned to regional and local background using the ratio of the background NOx concentrations attributable to these two sources, which are also available in the national maps; and

Local contributions: the local contribution to NO<sub>2</sub> is the difference between the total (measured or modelled) NO<sub>2</sub> and the total background NO<sub>2</sub>. This is then apportioned to the local sources, for example, buses, HGVs, taxis, cars, using the relative contributions of these sources to the local NOx concentration.'

Regional and Total Background contributions of NOx and NO<sub>2</sub> for 2023, available from Defra website, have been used to calculate the contribution of local nitrogen dioxide for each relevant receptor (monitoring location) in the AQMA following the procedure laid out in LAQM.TG22 Box 7-5. The local contribution has then been apportioned to each vehicle class according to the results of the EFT. Calculations are presented below in Table F.3 and Table F.4 and the results summarised in Figure F.3 to Figure F.6 below.

### Source Apportionment Results – Worcester Road, Bromsgrove

# Table G.3 The local contribution apportioned to each vehicle class calculatedfor monitoring location WR in accordance with LAQM.TG22 Box 7-5

Box 7-5 calculation - Location: WR	Local Sources %	NO₂ µg/m³	Total Emissions %
T-NO <sub>2</sub> (Total (Monitored) nitrogen dioxide)		36.6	
<b>TB-NO2</b> (Total Background nitrogen dioxide <sup>1</sup> )		10.99456	
<b>TB-NOx</b> (Total Background nitrous oxides <sup>1</sup> )		14.50689	
<b>RB-NOx</b> (Regional Background nitrous oxides <sup>1</sup> )		11.445104	

Bromsgrove District Council Air Quality Action Plan 2025 -

Page 240

### **Bromsgrove District Council**

Box 7-5 calculation - Location: WR	Local Sources %	NO₂ µg/m³	Total Emissions %
Step 1: <b>LB-NOx</b> <sup>2</sup> = TB-NOx – RB-NOx		3.061786	
Step2: <b>RB-NO<sub>2</sub><sup>3</sup> =</b> TB-NO <sub>2</sub> × (RB-NOx / TB-NOx)		8.67407712	23.70%
Step2: LB-NO <sub>2</sub> <sup>4</sup> = TB-NO <sub>2</sub> × (LB-NOx / TB-NOx)		2.32048288	6.34%
Step3: L-NO <sub>2</sub> <sup>5</sup> = T-NO <sub>2</sub> – TB-NO <sub>2</sub>		25.60544	
Step4: % of vehicles from EFT			
Petrol Cars (%)	8.56%	2.19	
Petrol Hybrid Petrol Cars (%)	0.21%	0.05	
Plug in Hybrid Petrol Cars (%)	0.05%	0.01	
Diesel Cars (%)	55.83%	14.30	
Diesel Hybrid Diesel Cars (%)	<u>0.36%</u>	<u>0.09</u>	
Total cars	65.00%	16.64	45.48%
Petrol Taxis	0.00%	0.00	
Petrol hybrid Taxis	0.02%	0.01	
Diesel Taxis	<u>1.14%</u>	<u>0.29</u>	
Taxis	1.16%	0.30	0.81%
Petrol LGVs (%)	0.05%	0.01	
Diesel LGVs (%)	<u>13.45%</u>	<u>3.44</u>	
Total LGVs	13.50%	3.46	9.44%
Rigid HGVs (%)	5.46%	1.40	
Artic HGVs (%)	<u>0.60%</u>	<u>0.15</u>	
Total HGVs	6.07%	1.55	4.24%
Buses (%)	9.38%	2.40	
Hybrid Buses (%)	0.14%	0.04	
Biogas Buses (%)	0.00%	0.00	
Coaches (%)	4.59%	1.17	
Hybrid Coaches (%)	0.09%	0.02	
Biogas Coaches (%)	<u>0.00%</u>	<u>0.00</u>	
Total Buses	14.21%	3.64	9.94%
Motorcycles (%)	<u>0.06%</u>	<u>0.02</u>	<u>0.04%</u>
	100.00%	25.61	100.00%

1) Data from Defra 2018 Background Maps for model year of 2023 for relevant local coordinates

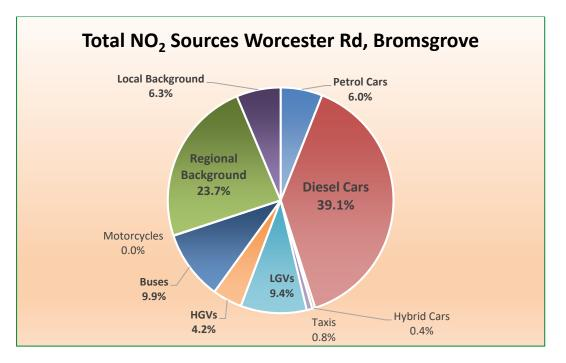
2) Local Background nitrous oxides

3) Regional Background nitrogen dioxide contribution

4) Local Background nitrogen dioxide contribution

5) Local sources nitrogen dioxide contribution

### **Bromsgrove District Council**

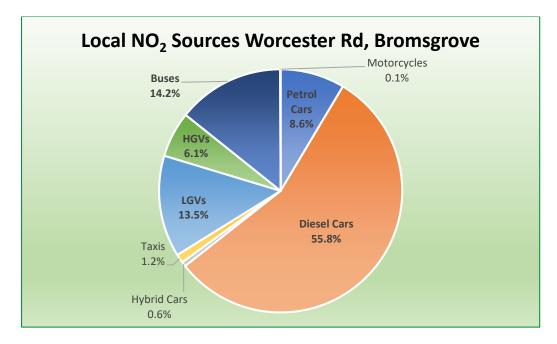


### Figure G.2 Total NO2 sources in Worcester Road, Bromsgrove AQMA

Table G.3 and Figure G.2 above demonstrate that the main contributors of total emissions within the Worcester Road, Bromsgrove AQMA are Cars with 45.48% of emissions followed by Regional and Local Background emissions totalling 30.04%. Buses and LGVS are the next biggest contributors with similar amounts 9.94% and 9.44% respectively.

As the Local Authority is unable to influence Regional Background concentrations and Local Background concentrations are predominately a result of traffic sources on other local roads, it is more useful to consider the source apportionment of the local traffic sources in isolation for future improvement actions. Figure F.4 below demonstrates the local traffic contribution (i.e. minus the Background contributions) broken down further into petrol and diesel classifications in the EFT.

### **Bromsgrove District Council**



### Figure G.3 Local NO2 sources in Worcester Road, Bromsgrove AQMA

Table G.3 and Figure G.3 above demonstrate that the main contributors of emissions from local sources within the Worcester Road, Bromsgrove AQMA are diesel cars with 55.8% of emissions followed by Buses at 14.2% and LGVs with 13.5%. Petrol Cars 8.6% and HGVs 6.1% also make up sizeable contributions.

### Air Quality Improvements Required

The degree of improvement required in order for the annual mean objective for nitrogen dioxide to be achieved is the difference between the highest measured or predicted concentration and the objective level.

LAQM.TG22 advises: 'Where NO<sub>2</sub> monitoring is completed using diffusion tubes, to account for the inherent uncertainty associated with the monitoring method, it is recommended that revocation of an AQMA should be considered following three consecutive years of annual mean NO<sub>2</sub> concentrations being lower than  $36\mu g/m^3$  (i.e. within 10% of the annual mean NO<sub>2</sub> objective).'

Therefore air quality improvements to achieve sustained compliance below current air quality objectives have been calculated to achieve 36µg/m<sup>3</sup> in the AQMA. The highest nitrogen dioxide concentration at a representative location in Worcester Road Bromsgrove, AQMA in 2023 is 36.6µg/m<sup>3</sup> at monitoring location WR, requiring a reduction of 0.6µg/m<sup>3</sup> for -10%AQO to be achieved.

### **Bromsgrove District Council**

However technical guidance advises that in terms of the reduction in emissions required it is more useful to consider nitrogen oxides (NOx). Therefore the road NOx reduction required for compliance with -10%AQO in the AQMA has been calculated in accordance with LAQM.TG22 Box 7-6 utilising Defra's NOx to NO<sub>2</sub> Conversion Spreadsheet v8.1. Calculations are shown below.

# Figure G.4Defra's NOx to NO2 Conversion Spreadsheet v8.1 for LAQM.TG22Box 7-6 calculation at representative monitoring location

Local Au	thority:	В	romsgrove Distri	ict
Site ID	Diffusion tube NO <sub>2</sub> , µg m <sup>-3</sup>	Background	μg m <sup>-3</sup>	Road NO <sub>x</sub> , µg m <sup>-3</sup>
	μg m <sup>-3</sup>	NO <sub>x</sub>	NO <sub>2</sub>	
WR	36.6	14.50689		52.83

Year: Traffic Mix:		2023 All other urban UK traffic
User defined local traffic mix fraction emitted as NO <sub>2</sub> (fNO <sub>2</sub> )	Notes	

### Table G.4 Box 7-6 Calculation for Worcester Road, Bromsgrove AQMA

Box 7.6 Calculation – WG(B)	NOx or NO₂ μg/m³	Reduction required %
Step1 Total NOx	66.33	
<b>Step2 TB-NOx</b> (Total Background nitrous oxides <sup>1</sup> )	14.51	
Step3 Total Road NOx (Local Sources)	51.82	
Step4 NOx equivalent for NO <sub>2</sub> 36µg/m <sup>3</sup>	50.24	
Step5 NOx reduction required for 36µg/m <sup>3</sup>	1.58	3.05%
Local NO <sub>2</sub> reduction required for 36µg/m <sup>3</sup>	0.78	

### **Bromsgrove District Council**

Location	Emission Reductions Required to Meet -10% Objective (NO <sub>2</sub> )	All Vehicle Reduction to Meet -10% Objective (NOx)	Highest Roadside Contributor	2nd Roadside Contributor	Single Vehicle Reduction to Achieve Objective
Worcester Road Bromsgrove	0.78	3.05%	Diesel Cars – 55.80%	Buses – 14.20%	Cars 5% or Buses/LGV 25%

### Table G.5 Emission reduction required

The assessment indicates:

 Reducing total vehicle emissions from all vehicle types by 5% or targeting a 5% reduction in cars or 25% of Buses or LGVs would be potentially effective measures for achieving -10%AQO in Worcester Road, Bromsgrove AQMA.

### **Bromsgrove District Council**

## **Appendix H: Traffic Data**

<b>  <del> </del>   <del> </del>  </b>	SUR	L TRAF VEYS L' Collect	rd—							Job N Surve	b Title: umber: y Date: y Type:				Tu	esday 2	TTS-1 1st Mar	Counts 529-Mar ch 2023 Counts
	Sito		8															
	Site:		8															
	Locatio	n:	A4091 \	Worcest	er Rd, B	romsgro	ve											
				N	orthbour	nd							s	outhbou	d			
Time	PC	мс	Car	Taxi	LGV	OGV1	OGV2	PSV	Total	PC	MC	Car	Taxi	LGV	OGV1	OGV2	PSV	Total
00:00	0	0	3	0	1	0	0	0	4	0	0	5	0	0	0	0	0	5
00:15 00:30	0	0	8	0	0	0	0	0	8 0	0	0	2	0	1	0	0	0	3 0
00:45	0	0	1	0	0	0	0	0	1	0	0	3	0	0	0	0	0	3
H/Tot	0	0	12	0	1	0	0	0	13	0	0	10	0	1	0	0	0	11
01:00 01:15	0	0	2	0	1	0	0	0	3	0	0	1	0	1	0	0	0	2
01:30	0	0	1	0	1	0	0	0	2	0	0	3	0	0	0	0	0	3
01:45	0	0	0	0	0	0	0	0	0	0	0	0	0	0	0	0	0	0
H/Tot 02:00	0	0	5 0	0	2	0	0	0	7	0	0	5 0	0	1	0	0	0	6 0
02:00	0	0	2	0	0	0	0	0	2	0	0	2	0	0	1	0	0	3
02:30	0	0	0	0	1	0	0	0	1	0	0	2	0	0	0	0	0	2
02:45	0	0	1	0	0	0	0	0	1 5	0	0	1 5	0	1	0	0	0	2 7
H/Tot 03:00	0	0	3	0	0	0	0	0	3	0	0	5	0	0	1	0	0	0
03:15	0	0	1	0	0	0	0	0	1	0	0	1	0	0	0	0	0	1
03:30	0	0	1	0	1	0	0	0	2	0	0	0	0	0	0	0	0	0
03:45 H/Tot	0	0	2	0	2	0	0	0	4 10	0	0	1	0	0	0	0	0	1 2
04:00	0	0	1	0	1	0	0	0	2	0	0	4	0	0	0	0	0	4
04:15	0	0	3	0	1	0	0	0	4	0	0	1	0	1	0	0	0	2
04:30 04:45	0	0	6 9	0	0	0	1	0	7 11	0	0	3 9	0	0	0	0	0	3 14
H/Tot	1	0	19	0	3	0	1	0	24	1	0	17	0	3	2	0	0	23
05:00	0	0	10	0	1	0	0	0	11	0	1	6	0	2	0	0	0	9
05:15 05:30	0	0	8 26	0	2 5	0	0	0	10 31	0	0	9 15	0	1	1 1	0	0	11 19
05:45	0	0	19	0	0	0	1	0	20	0	0	27	0	5	1	0	0	33
H/Tot	0	0	63	0	8	0	1	0	72	0	1	57	0	10	3	0	1	72
06:00 06:15	0	0	21 36	0	0	1	0	0	22 47	1 0	0	17 36	0	6 6	0	0	0	24 42
06:30	0	1	42	0	7	2	0	2	54	0	1	52	0	7	2	0	2	64
06:45	1	0	55	1	8	1	0	2	68	1	1	76	0	8	4	1	1	92
H/Tot 07:00	1	1	154 70	1	23 4	5	0	6 1	191 79	2	2	181 60	0	27 10	6 2	1	3	222 77
07:00	0	1	83	1	13	5	0	5	108	0	1	96	2	13	1	0	2	115
07:30	0	1	116	1	12	2	2	2	136	0	1	149	2	12	2	0	5	171
07:45 <b>H/Tot</b>	1 1	0	144 413	0	18 47	3 12	1	5 13	172 495	2	0	195 500	1	16 51	2 7	1	2 11	219 582
08:00	0	2	130	1	12	6	4	2	154	0	0	175	6	13	3	0	8	205
08:15	0	1	143	1	15	0	1	3	164	0	2	217	5	16	6	0	4	250
08:30 08:45	1 0	0	148 200	7	14 17	0	0	3 0	173	2	1 0	162	1	18 14	2 3	0	4 5	190
08:45 H/Tot	1	3	621	1	17 58	8	2	8	220 711	2	3	127 681	2 14	14 61	3 14	0	5 21	151 796
09:00	0	1	130	1	22	2	0	3	159	0	0	113	1	13	3	0	1	131
09:15	2	0	92	3	13	2	0	4	116	0	0	110	0	17	1	1	2	131
09:30 09:45	0	0	81 128	1	17 11	4	0	0	103 144	0	0	112 97	1	21 11	2	0	3	139 113
H/Tot	2	2	431	5	63	9	0	10	522	0	0	432	3	62	7	3	7	514
10:00	0	0	97	0	13	4	1	4	119	0	0	106	0	11	1	0	3	121
10:15 10:30	0	1	98 95	1	10 13	4	0	2	116 114	2	0	91 93	1 4	12 9	1 2	1 0	4	112 113
10:45	1	0	92	2	17	1	2	2	117	0	1	107	4	12	2	0	2	128
H/Tot	2	1	382	4	53	11	3	10	466	2	2	397	9	44	6	1	13	474
11:00 11:15	0	0	109 103	2	13 12	2	0	2	128 124	0	2	104 119	5 2	2 14	2 5	2	2	119 141
11:30	0	0	97	4	12	6	0	3	124	2	1	108	4	14	4	0	3	141
11:45	0	1	122	5	7	3	0	2	140	1	0	116	1	18	4	0	2	142
H/Tot	1	2	431	12	45	11	0	10	512	3	3	447	12	52	15	2	8	542

### **Bromsgrove District Council**

10:00	_		440	i -	40	0		0	400		0	405	<u>^</u>	i .				450
12:00 12:15	0	0	112 93	5 3	10 13	3	0	2	132 113	1	2	135 108	6 3	8 18	1	1	2	156 137
12:15	2	1	93 109	2	9	1	3	2	130	1	2	112	4	10	2 5	0	3	137
12:30	0	0	118	3	- 9 - 11	5	0	3	140	0	2	112	6	14	2	0	5	140
H/Tot	2	2	432	13	43	10	3	10	515	3	7	466	19	59	10	1	14	579
13:00	1	2	122	1	10	2	0	1	139	0	1	106	1	11	2	2	5	128
13:15	1	3	105	3	15	0	0	3	130	1	0	100	3	22	5	1	2	135
13:30	0	1	110	3	22	1	0	2	139	1	1	103	3	15	3	0	4	130
13:45	1	0	100	1	19	3	0	3	127	0	0	108	5	22	4	0	5	144
H/Tot	3	6	437	8	66	6	0	9	535	2	2	418	12	70	14	3	16	537
14:00	1	0	104	0	15	3	2	6	131	0	0	112	1	12	2	1	3	131
14:15	0	0	131	2	9	0	1	3	146	1	0	122	1	16	1	2	2	145
14:30	0	0	120	0	15	1	0	4	140	0	0	126	1	11	2	0	6	146
14:45	0	0	124	2	9	2	0	0	137	1	1	140	2	16	1	0	0	161
H/Tot	1	0	479	4	48	6	3	13	554	2	1	500	5	55	6	3	11	583
15:00	0	0	110	1	12	1	0	3	127	0	0	139	2	11	0	0	0	152
15:15	0	0	137	2	11	0	0	6	156	0	1	119	3	17	0	0	3	143
15:30	1	1	155	4	11	1	0	2	175	1	1	148	4	16	4	0	3	177
15:45	0	1	124	0	15	4	0	1	145	1	3	139	4	12	2	0	2	163
H/Tot	1	2	526	7	49	6	0	12	603	2	5	545	13	56	6	0	8	635
16:00	0	0	148	1	11	3	0	2	165	0	0	139	2	18	0	0	3	162
16:15	0	3	158	4	17	0	0	5	187	1	0	127	1	12	1	0	2	144
16:30	0	0	148	1	18	0	0	1	168	0	0	167	0	18	1	0	1	187
16:45	0	1	138	4	17	0	0	3	163	0	1	176	8	10	0	0	1	196
H/Tot	0	4	592	10	63	3	0	11	683	1	1	609	11	58	2	0	7	689
17:00	0	0	153	5	12	0	0	1	171	0	1	179	2	18	0	0	2	202
17:15	1	0	140	1	8	0	0	2	152	0	0	186	2	11	2	0	4	205
17:30 17:45	0	3	161 150	4	9 10	0	0	7	182 167	0	3	164 142	1	10 10	1	0	9	188
H/Tot	1	4	604	11	39	0	0	13	672	0	7	671	9	49	4	0	16	161 756
18:00	0	0	139	4	11	0	0	1	155	0	2	163	2	6	4 0	0	0	173
18:15	0	1	111	1	9	0	0	2	124	0	3	148	2	6	0	0	1	160
18:30	5	0	97	0	7	0	0	2	111	0	0	123	1	4	0	0	1	129
18:45	1	1	115	0	7	0	0	1	125	0	0	139	0	11	0	0	0	150
H/Tot	6	2	462	5	34	0	0	6	515	0	5	573	5	27	0	0	2	612
19:00	0	1	122	2	2	0	0	0	127	0	1	124	1	3	0	0	0	129
19:15	0	1	128	0	7	0	0	1	137	1	0	125	1	6	0	0	0	133
19:30	1	0	98	0	3	0	0	1	103	1	2	108	0	7	0	0	1	119
19:45	0	1	60	0	6	0	0	0	67	0	0	95	3	4	0	0	0	102
H/Tot	1	3	408	2	18	0	0	2	434	2	3	452	5	20	0	0	1	483
20:00	0	1	87	0	7	0	0	0	95	0	1	70	1	4	0	0	1	77
20:15	1	0	82	1	3	0	0	1	88	0	0	78	0	2	0	0	0	80
20:30	0	1	61	0	2	1	0	0	65	0	0	40	0	6	0	0	1	47
20:45	1	0	34	1	1	0	0	0	37	0	0	51	0	2	0	0	0	53
H/Tot	2	2	264	2	13	1	0	1	285	0	1	239	1	14	0	0	2	257
21:00 21:15	0	0	68 57	0	4	0	0	0	72 63	0	1	48 49	0	0	0	0	0	49 50
21:15	0	0	57 40	0	5 1	0	0	0	41	0	0	49	0	0	0	0	0	49
21:30	0	1	22	0	4	0	0	1	28	0	0	49 53	0	4	0	0	0	49 57
21.45 H/Tot	0	2	187	0	4	0	0	1	204	0	1	199	0	5	0	0	0	205
22:00	0	0	40	0	2	0	0	1	43	0	0	34	0	2	0	0	1	37
22:15	0	0	41	0	0	0	0	0	41	0	1	34	0	0	0	0	0	35
22:30	0	0	21	0	1	0	0	0	22	0	0	26	0	1	0	0	0	27
22:45	0	0	16	0	1	0	0	0	17	0	0	14	0	1	0	0	0	15
H/Tot	0	0	118	0	4	0	0	1	123	0	1	108	0	4	0	0	1	114
23:00	0	0	9	0	0	0	0	0	9	0	0	10	0	0	0	0	0	10
23:15	0	1	10	0	1	0	0	0	12	0	0	10	0	0	0	0	0	10
23:30	0	0	7	0	0	0	0	0	7	0	0	14	0	0	0	0	0	14
23:45	0	1	5	0	1	0	0	0	7	0	0	4	0	0	0	0	0	4
H/Tot	0	2	31	0	2	0	0	0	35	0	0	38	0	0	0	0	0	38
Total	26	40	7081	97	701	88	17	136	8186	24	48	7552	125	730	103	15	142	8739

## **Appendix I: Speed Data**

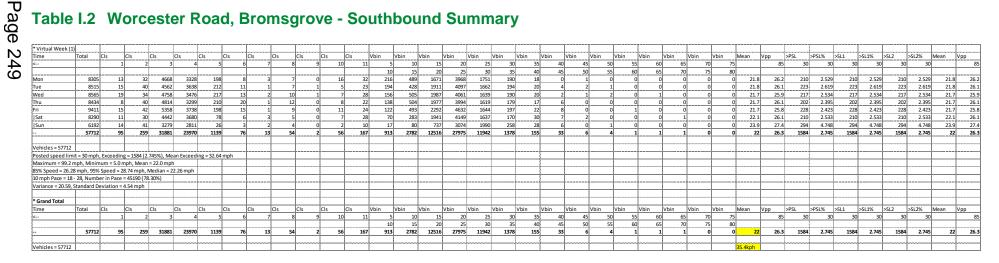
Figure I.1 Location of Automatic Traffic Counter



### Table I.1 Worcester Road, Bromsgrove - Northbound Summary

* Virtual Week (1)		[]	1	1	1	·····			1		1			1		· · · · · · · · ·		1	1		1		[	1	1	T		1	1	1	1	1			1							1	·
Time	Total	Cls	Cls	Cls	Cls	CI	ls	Cls	Cls	Cls	Cls	Cls	Cls	1	/bin	Vbin	Vbin	Vbin	Vbir	n Vt	oin i	Vbin	Vbin	Vbin	Vbi	in V	/bin	Vbin	Vbin	Vbin	Vbin	N	lean	Vpp	>PSL	>PSL%	>SL1	>SL1%	>SL2	>SL25	6 Mea	in V	/pp
<			1	2	3	4	5	E	5	7	8	9	10	11	5	10	) :	15	20	25	30	35	4	0 4	45	50	55	6	0	65	70	75		85	-	30	30	30	30	30	30	1	85
		1	1		1	1			1	1	1	1		1	10	15	5	20	25	30	35	40	4	5	50	55	60	6	5	70	75	80			1		1	1		1		1	
Mon	7633		7	80 46	65	2721	150	4	1	3	23	0	6	24	550	1048	3 17	57 3:	174	979	101	11		2	0	0	C	)	0	0	0	0	19.7	24.9	1	115 1.5	07	15 1.5	07	115 1	.507	19.7	24.9
Tue	7992	1	0 3	34 45	85	3101	190	٤	3	2	31	1	7	23	414	1113	3 21	16 3:	194	1035	102	11		0	0	4	C	)	0	0	0	0	19.9	24.9	1	120 1.5	02	20 1.5	02	120 1	.502	19.9	24.9
Wed	7984		В	32 46	40	3050	187	11	L	3	25	0	10	18	751	1338		05 30	)58	893	119	8		2	1	1	5		2	0	0	0	19.1	24.6		139 1.	41	39 1.7	41	139 1	.741	19.1	24.6
Thu	7859		7 3	28 47	78	2761	196	20	D	3	25	0	7	34	802	1366	5 17	92 28	378	907	98	12		3	0	0	C		1	0	0	0	18.8	24.7			51	14 1.4	51	114 1	.451	18.8	24.7
Fri	8486	1	2	85 53	99	2798	171	5	9	5	28	1	7	21	846	1348	3 21	12 3:	132	942	92	11		2	0	0	1		0	0	0	0	18.8	24.5		106 1.3	49	.06 1.2	49	106 1	.249	18.8	24.5
Sat	7649		2	28 46	27	2860	80	4	1	0	28	0	3	17	487	1051	19	3:	178	905	106	11		1	1	0	C		0	1	0	0	19.7	24.7	1 :	120 1.5	69	20 1.5	69	120 1	.569	19.7	24.7
Sun	6044	1	1	37 35	54	2376	36	E	5	2	11	0	3	8	113	425	10	30	088	1274	122	17		0	0	1	C		0	0	0	0	22	26.1		142 2.3	49	42 2.	49	142 2	.349	22	26.1
	53647	5	7 2	322	48 1	9667	1010	62	2 :	18 1	71	2	43	145	3963	7689	125	2 21	702	6935	740	81	1	0	2	6	6		3	1	0	0	19.6	24.9	8	856 1.5	96	56 1.5	96	856 1	.596	19.6	24.9
			1			1			1		1													1	1				1			1			1								
Vehicles = 53647			1											1														1				1			1		1						1
Posted speed limit =	30 mph, E	xceeding	= 856 (1.5	96%), Mei	an Excee	ding = 3	33.18 mph	h	1			1		T			1	1	1		1			1	1			1	1						1		1	1		1		1	1
Maximum = 99.2 mpl	n, Minimu	m = 5.0 mj	oh, Mean	= 19.6 mp	h				1									1	1						1			1	1						1		1	1					
85% Speed = 24.94 m	ph, 95% Sp	oeed = 27.	40 mph, N	/ledian = 2	0.69 mp	h			1		1														1							1			1								
10 mph Pace = 16 - 26	6, Number	in Pace =	35093 (65	.41%)					1																			1							1								
Variance = 32.65, Sta	ndard Dev	iation = 5.	71 mph																																								1
											1																																1
* Grand Total									1																										1								
Time	Total	Cls	Cls	Cls	Cls	CI	ls	Cls	Cls	Cls	Cls	Cls	Cls	<u> </u>	/bin	Vbin	Vbin	Vbin	Vbir	n Vt	oin '	Vbin	Vbin	Vbin	Vbi	in V	/bin	Vbin	Vbin	Vbin	Vbin	I N	lean	Vpp	>PSL	>PSL%	>SL1	>SL1%	>SL2	>SL25	6 Mea	in V	/pp
<			1	2	3	4	5	E	5	7	8	9	10	11	5	10	) :	15	20	25	30	35	4	0 4	45	50	55	6	0	65	70	75		85		30	30	30	30	30	30		85
			1						1						10	15	5	20	25	30	35	40	4	5	50	55	60	6	5	70	75	80			1								
-	53647	5	7 2	322	48 1	9667	1010	62	2	18 1	71	2	43	145	3963	7689	125	2 21	702	6935	740	81	1	0	2	6	6	5	3	1	0	0	19.6	24.9	8	856 1.5	96	56 1.5	96	856 1	.596	19.6	24.9
		L																																	ļ								/
Vehicles = 53647		1	1						1		1						1							1				1	1			3	1.5kph		1								

### Table I.2 Worcester Road, Bromsgrove - Southbound Summary



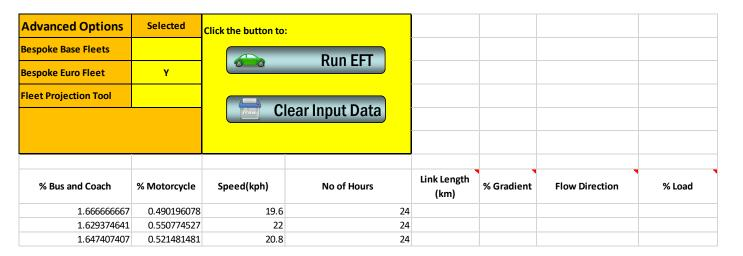
Agenda Item 12d

## **Appendix J: Emissions Factor Toolkit – Source Apportionment**

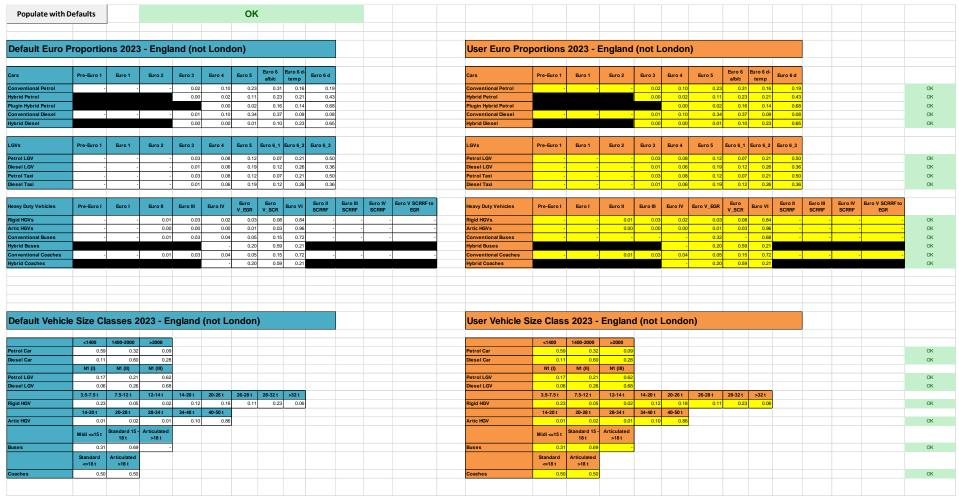
Primary Inputs		Pollutants	Selected	Standard Outputs	Selected	Additonal Outputs	Selected
Area	England (not London)	NO <sub>x</sub>	Y	Air Quality Modelling (g/km/s)		Breakdown by Vehicle	Y
Year	2023	PM <sub>10</sub>		Emissions Rates (g/km)	Y	Source Apportionment	Y
Traffic Format	Detailed Option 2	PM <sub>2.5</sub>		Annual Link Emissions		PM by Source	
		CO2				Primary NO <sub>2</sub> Fraction	
All must	t be selected					Export Outputs	
SourceID	Road Type	Traffic Flow	% Car	% Taxi (black cab)	% LGV	% Rigid HGV	% Artic HGV
Worcester Road Nor	Urban (not London)	8160	86.77696078	1.18872549	8.590686275	1.078431373	0.208333333
Worcester Road Sou	Urban (not London)	8715	86.6551922	1.434308663	8.376362593	1.181870338	0.17211704
Worcester Rd Comb	Urban (not London)	16875	86.71407407	1.315555556	8.48	1.131851852	0.18962963

### Figure J.1 EFT Input – Source Apportionment

Page 250



### Figure J.2 Bespoke Euro Fleet – Source Apportionment



### Figure J.3 EFT Output – Source Apportionment

	ant	All Vehicles	All LDVs	All HDVs	Petrol Cars	Petrol Hybrid	Petrol Plugin	Diesel Cars	Diesel Hybrid	Electric Cars	Petrol Taxis
Source Name	Name	(g/km)	(g/km)	(g/km)	(g/km)	Cars (g/km)	Hybrid Cars (g/km)	(g/km)	Cars (g/km)	(g/km)	(g/km)
Worcester Road Northbound	NOx	2,847.07143	2,255.64796	591.42347	240.53625	5.79293	1.33586	1,581.94116	10.17032	-	0.00739
Worcester Road Southbound	NOx	2,883.29063	2,311.98092	571.30970	250.04226	6.01808	1.38670	1,616.42638	10.39526	-	0.00917
Worcester Rd Combined	NOx	5,729.59774	4,567.80834	1,161.78940	490.62290	11.81167	2.72269	3,198.72758	20.56716	-	0.01659

Petrol Hybrid	Diesel Taxis	Electric Taxi	Petrol LGVs	Petrol Hybrid	Petrol Plugin	Diesel LGVs	Electric LGVs	Rigid HGVs	<b>Rigid Electric</b>	Artic HGVs	Artic Electric
Taxis (g/km)	(g/km)	(g/km)	(g/km)	LGVs (g/km)	Hybrid LGVs (g/km)	(g/km)	(g/km)	(g/km)	HGVs (g/km)	(g/km)	HGVs (g/km)
0.58583	28.89710	-	1.40110	-	-	383.40570	-	151.62060	-	19.39754	-
0.72480	36.16465	-	1.43831	-	-	387.56987	-	161.08693	-	15.39706	-
1.31333	65.13524	-	2.83912	-	-	770.65765	-	313.06953	-	34.58385	-

τ. I			Electric Buses				Electric Coaches	-0	TfL Conventional		TfL Electric	TfL Biogas	Motorcycles
5	Buses (g/km)	(g/km)	(g/km)	(g/km)	Coaches (g/km)	(g/km)	(g/km)	(g/km)	Buses (g/km)	Buses (g/km)	Buses (g/km)	Buses (g/km)	(g/km)
Ď	277.83020	4.13534	-	0.11472	135.58660	2.69385	-	0.04461	-	-	-	-	1.57433
ა	260.46698	3.93265	-	0.11978	127.73548	2.52424	-	0.04658	-	-	-	-	1.80543
ภุ	537.70934	8.05721	-	0.23450	262.83636	5.20743	-	0.09119	-	-	-	-	3.39440

## **Appendix K: Modelled Measures**

### **Measures supporting transition to Electric Vehicle Parc**

#### Figure K.1 Summary Forecast Data from NEVIS

	Petrol Cars (g/km)	Diesel Cars (g/km)	Taxis (g/km)	Petrol LGVs (g/km)	Diesel LGVs (g/km)	Rigid HGVs (g/km)	Artic HGVs ) (g/km		Coaches	Motorcycles (g/km)	Full Hybrid Petrol Cars (g/km)	Plug-In Hybrid P Cars (g/H	
2023 Q1 Bromsgrove	<b>e</b> 58.57%	33.10%	0.00%	3.12%	95.52%	6 0.00	% 0.00	%	0.00%	0.00%	0.00%	-	1.58%
2023 Q1 County	57.88%	34.97%	0.00%	3.66%	95.09%	6 0.00	% 0.00	%	0.00%	0.00%	0.00%	-	1.31%
2023 Avg	58.22%	34.03%	0.00%	3.39%	95.30%	6 0.00	% 0.00	%	0.00%	0.00%	0.00%	1	1.44%
2029 Low	48.96%	28.63%	0.00%	2.99%	75.06%	6.00	% 0.00	%	0.00%	0.00%	0.00%	Ĩ	2.36%
2029 Medium	43.70%	25.50%	0.00%	2.77%	69.39%	<mark>% 0.00</mark>	<mark>% 0.00</mark>	%	0.00%	0.00%	0.00%	3	3.01%
2029 High	39.49%	23.08%	0.00%	2.57%	64.32%	6.00	% 0.00	%	0.00%	0.00%	0.00%	8	8.15%
Full Hybrid Diesel	Battery EV Cars	FCEV Cars	EQE DI	pethanol C		LPG Cars	Full Hybrid Petrol LGVs	Plug-In Hybrid Petrol LGVs	Battery EV LGVs	FCEV LGVs	E85 Bioethanol LGVs	LPG LGVs	
Cars (g/km)	(g/km)	(g/km)	(g/km)		dIS	(g/km)	(g/km)	(g/km)	(g/km)	(g/km)	(g/km)	(g/km)	
0.00%	2.53%	0.00%			0.00%	4.23%	0.00%	0.07%	1.18%		0.00%	0.12%	
0.00%	2.18%	0.00%			0.00%	3.66%	0.00%	0.06%	1.05%		0.00%	0.14%	
0.00%	2.35%	0.00%			0.00%	3.95%	0.00%	0.06%	1.11%		0.00%	0.13%	
0.00%	17.42%	0.00%			0.00%	2.64%	0.00%	3.33%	18.24%		0.00%	0.38%	
0.00%	25.44%	0.00%			0.00%	2.35%	0.00%	0.00%	27.49%		0.00%	0.35%	
0.00%	27.15%	0.00%			0.00%	2.13%	0.00%	5.06%	27.74%		0.00%	0.32%	

						Low	Medium	High	DfT avg increase in miles
Vehicle Growth	2023	2029_L	2029_M	2029_H		Δ2023-2029	Δ2023-2029	Δ2023-2029	Δ2023-2029
<b>Cars Bromsgrove</b>	61,990	60,360	60,460	60,270		-2.63%	-2.47%	-2.77%	4.03%
LGVs Bromsgrove	9,014	10,164	10,162	10,165		12.76%	12.74%	12.77%	21.46%
Cars County	365,708	369,090	369,910	369,160		0.92%	1.15%	0.94%	Avg DfT vs Med Nevis
LGVs County	54,975	57,459	57,388	57,339		4.52%	4.39%	4.30%	
					Avg Cars	-1.70%	-1.32%	-1.83%	1.36%
					Avg LGVs	8.64%	8.56%	8.53%	15.01%

#### Figure K.2 Vehicle Growth Factors, HGV Fleet Forecast, Local Taxi data

			Taxis 202	3 - Bromsgrove	Totals	%			Totals	%	Combined	
D	HGV EV 12/2023%	0.95%	HCVEH	DIESEL	66	82.5%	PHVEH	DIESEL	9	75.0%	75	81.5%
5	HGV Diesel 12/2023%	99.05%	HCVEH	ELECTR	3	3.8%	PHVEH	ELECTR	1	8.3%	4	4.3%
D	HGV EV 2029%	4.11%	HCVEH	HYBRID	10	12.5%	PHVEH	HYBRID	1	8.3%	11	12.0%
<u>ک</u> تر	HGV Diesel 2029%	95.89%	HCVEH	LPG	1	1.3%					1	1.1%
			HCVEH	PETROL	0	0.0%	PHVEH	PETROL	1	8.3%	1	1.1%
					80				12		92	

# Figure K.3 Proportion of Vehicle Types for EFT (All Vehicles) including fleet growth by 2029 – Worcester Road, Bromsgrove

Source Apportionmer	nt Volumes	Growth sc	enario 1	Growth sc	enario 2				For EFT All Vehi	cles		
		Δ2023	-2029	Δ2023-202	9 DfT avg	Avg DfT vs					Total vehicle types	1
Area	Worcs Road	Medium	n NEVIS	increase	in miles	Med Nevis			Nevis Med	DfT	NEVIS	DFT
AADT	16875	AADT	16804.5	AADT	17780.75	AADT	17291.1605	% Petrol Car	6310.210113	6652.263983		
Year	2023							% Petrol Hybrid Car	0			
No. vehicles		No. vehicle	es	No. vehicl	es	No. vehicles		% Petrol Plugin Hybrid Car	434.313331	457.8558998	6744.523444	7110.12
Cars	14633	Cars	14439.97	Cars	15222.71	Cars	14831.3404	% Diesel Car	3682.579028	3882.198436		
Taxis	222	Taxis	222	Taxis	230.9466	Taxis	225.009059	% Diesel Hybrid Car	0	0		
LGVs	1431	LGVs	1553.529	LGVs	1738.093	LGVs	1645.81103	% Electric Car	3673.407142	3872.529375		
HGVs - Rigids (OGV1)	191	HGVs	191	HGVs	191	HGVs	191	% Petrol Taxi (black cab)	2.413043478	2.51028913		
HGVs - Artics (OGV2)	32	Arctic	32	Arctic	32	Arctic	32	% Petrol Hybrid Taxi (black	26.54347826	27.61318043		
Buses	278	Buses	278	Buses	278	Buses	278	% Diesel Taxi (black cab)	180.9782609	188.2716848		
Motorcylces	88	Motorcylc	88	Motorcylc	88	Motorcylces	88	% Electric Taxi (black cab)	9.652173913	10.04115652	219.5869565	228.4363
% vehicles		% vehicles	;	% vehicles	;	% vehicles		% Petrol LGV	43.06070808	48.17642656		
Cars	0.867140741	Cars	0.859292	Cars	0.856134	Cars	0.85774118	% Petrol Hybrid LGV	0	0		
Taxis	0.013155556	Taxis	0.013211	Taxis	0.012989	Taxis	0.01301295	% Petrol Plugin Hybrid LGV	0	0		
LGVs	0.0848	LGVs	0.092447	LGVs	0.097751	LGVs	0.09518222	% Diesel LGV	1077.945184	1206.007734		
HGVs - Rigids (OGV1)	0.011318519	HGVs - Rig	0.011366	HGVs - Rig	0.010742	HGVs - Rigid	0.01104611	% Electric LGV	427.1205048	477.8634758	1548.126397	1732.048
HGVs - Artics (OGV2)	0.001896296	HGVs - Art	0.001904	HGVs - Art	0.0018	HGVs - Artic	0.00185066	% Rigid HGV (Diesel)	183.1548183	183.1548183		
Buses	0.016474074	Buses	0.016543	Buses	0.015635	Buses	0.01607758	% Rigid HGV Electric	7.845181675	7.845181675	191	191
Motorcylces	0.005214815	Motorcylc	0.005237	Motorcylc	0.004949	Motorcylces	0.00508931	% Artic HGV (Diesel)	30.68562401	30.68562401		
								% Artic HGV Electric	1.314375987	1.314375987	32	2 32
								% Conventional Bus	278	278		
								% Motorcycle	88	88		
								% LPG Car	341.8742732	360.3724952		
								% LPG LGV	5.403065971	6.044963554		

Primary Inputs		Pollutants	Selected	Standard Outputs	Selected	Additonal Outputs	Selected	Advanced Options	Selected
Area	England (not London)	NO <sub>x</sub>	Ŷ	Air Quality Modelling (g/km/s)		Breakdown by Vehicle	Ŷ	Bespoke Base Fleets	
Year	2029	PM <sub>10</sub>		Emissions Rates (g/km)	Y	Source Apportionment	Y	Bespoke Euro Fleet	N
Traffic Format	All Vehicle Types	PM <sub>2.5</sub>		Annual Link Emissions	Y	PM by Source		Fleet Projection Tool	
	the enderstand	CO2				Primary NO <sub>2</sub> Fraction	Y		
All must	t be selected					Export Outputs			
SourceID	Road Type	Traffic Flow	% Petrol Car	% Petrol Hybrid Car	% Petrol Plugin Hybrid Car	% Diesel Car	% Diesel Hybrid Car	% Electric Car	% Petrol Taxi (black cab)
Worcs Rd NEVIS Me	Urban (not London)	16804.50031	37.55071557	0		21.91424298	0	21.85966304	0.014359507
Worcs Rd DfT	Urban (not London)	17780.7491	37.41273186	0	2.575009058	21.83371698	0	21.77933761	0.014118017

#### Figure K.4 EFT Input – Measures supporting transition to Electric Vehicle Parc

J														
	Click the button to:		% Electric Taxi (black cab)	% Petrol LGV	% Petrol Hy	/brid LGV	% Petrol Plugir Hybrid LGV	% Diesel LGV	% Electric LG	/ % Rigid HG (Diesel)	HGV	% Artic HGV	(Diesel)	% Artic HGV Electric
í		Run EFT	0.05743803	0.2562451		0		0 6.41462206	2.541703	098 1.08991	529 0.0466	85 0.1	182603609	0.007821571
5			0.056472067	0.27094711		0		0 6.782659872	2.687532	.865 1.03007	369 0.044121	77 0.1	172577791	0.007392129
	CI	lear Input Data	% Convention Bus 1.654318 1.563488	% <b>Hy</b>	/brid Bus 0 0	% Electric Bus		% Conventional Coach 0 0	% Hybrid Coach 0 0 0 0	% Electric Coach 0 0	% Biogas Coach 0 0	% Motorcycle 0.523669246 0.494917281		
	% Petrol Hybrid Taxi (black cab)	% Diesel Taxi (black cab)												
	0.157954582	1.076963061												
	0.155298184	1.058851254												

% Biomethane Car	% LPG Car	% Biomethane LGV	% LPG LGV	% Biodiesel Rigid HGV	% Biodiesel Artic HGV	% Biodiesel Bus	% Biomethane Bus	% Biodiesel Coach	Speed(kph)	No of Hours	Link Length (km)	% Gradient	Flow Direction	% Load
0	2.03442094	0	0.032152494	0	0	0	0	0	20.8	24	0.77			
0	2.02675654	0	0.033997238	0	0	0	0	0	20.8	24	0.77			

#### **Bromsgrove District Council**

#### Figure K.5 EFT Output - Measures supporting transition to Electric Vehicle Parc

	Pollut					Petrol	Petrol Plugin		Diesel	Electric	Petrol	Petrol	Diesel	Electric	
	ant	All Vehicles	All LDVs	All HDVs	Petrol Cars	Hybrid Cars	Hybrid Cars	Diesel Cars	Hybrid Cars	Cars	Taxis	Hybrid Taxis	Taxis	Тахі	Petrol LGVs
Source Name	Name	(g/km)	(g/km)	(g/km)	(g/km)	(g/km)	(g/km)	(g/km)	(g/km)	(g/km)	(g/km)	(g/km)	(g/km)	(g/km)	(g/km)
Worcs Rd NEVIS Med	NOx	2,360.26382	1,962.20648	398.05735	368.70035	-	2.50844	1,274.80285	-	-	0.06082	0.33376	42.39934	-	2.20505
Worcs Rd DfT	NOx	2,482.76334	2,084.70600	398.05735	388.68627	-	2.64441	1,343.90534	-	-	0.06327	0.34721	44.10803	-	2.46701

	Petrol Plugin												Hybrid
Petrol Hybrid	Hybrid LGVs	Diesel LGVs	Electric LGVs	<b>Rigid HGVs</b>	<b>Rigid Electric</b>	Artic HGVs	Artic Electric	Conventional	Hybrid Buses	Electric Buses	<b>Biogas Buses</b>	Conventional	Coaches
LGVs (g/km)	(g/km)	(g/km)	(g/km)	(g/km)	HGVs (g/km)	(g/km)	HGVs (g/km)	Buses (g/km)	(g/km)	(g/km)	(g/km)	Coaches (g/km)	(g/km)
-	-	258.40841	-	154.52903	-	22.70065	-	220.82766	-	-	-	-	-
-	-	289.10796	-	154.52903	-	22.70065	-	220.82766	-	-	-	-	-

Electric	Biogas	TfL	TfL Hybrid	TfL Electric	TfL Biogas						Biodiesel	Biodiesel	Biodiesel	Biomethane	Biodiesel
Coaches	Coaches	Conventional	Buses	Buses	Buses	Motorcycles	Bioethanol	LPG Cars	Bioethanol	LPG LGVs	Rigid HGVs	Artic HGVs	Buses	Buses	Coaches
(g/km)	(g/km)	Buses (g/km)	(g/km)	(g/km)	(g/km)	(g/km)	Cars (g/km)	(g/km)	LGVs (g/km)	(g/km)	(g/km)	(g/km)	(g/km)	(g/km)	(g/km)
-	-	-	-	-	-	2.05169	-	10.61025	-	0.12554	-	-	-	-	-
-	-	-	-	-	-	2.05169	-	11.18435	-	0.14045	-	-	-	-	-

#### Figure K.6 Calculating Impact - Measures supporting transition to Electric Vehicle Parc

Source apportionment 2	2023								
Source Name	All Vehicles (g/km)	All LDVs (g/km)	All HDVs (g/km)	Total Cars	<b>Total Petrol</b>	Total diesel Cars	Total LGVs	Total Taxis	Total HGVs
Worcester Rd Combined	5,602.42638	4,567.80834	1,034.61804	3,724.45200	505.15726	3,219.29474	773.49677	66.46517	347.65337

Ev Eft 2029	_								
Source Name	All Vehicles (g/km)	All LDVs (g/km)	All HDVs (g/km)	Total Cars	<b>Total Petro</b>	Total diesel Cars	Total LGVs	Total Taxis	Total HGVs
Worcs Rd NEVIS Med	2,360.26382	1,962.20648	398.05735	1,656.62188	371.20879	1,274.80285	260.73899	42.79392	177.22969
Worcs Rd DfT	2,482.76334	2,084.70600	398.05735	1,746.42037	391.33068	1,343.90534	291.71543	44.51851	177.22969

% change 2023-2029									
Source Name	All Vehicles (g/km)	All LDVs (g/km)	All HDVs (g/km)	Total Cars	<b>Total Petrol</b>	Total diesel Cars	Total LGVs	Total Taxis	Total HGVs
Worcs Rd NEVIS Med	-57.87%	-57.04%	-61.53%	-55.52%	-26.52%	-60.40%	-66.29%	-35.61%	-49.02%
Worcs Rd DfT	-55.68%	-54.36%	-61.53%	-53.11%	-22.53%	-58.25%	-62.29%	-33.02%	-49.02%
Average	-56.78%	-55.70%	-61.53%	-54.31%	-24.52%	-59.33%	-64.29%	-34.32%	-49.02%

Page 258

Absolute Difference									
Source Name	All Vehicles (g/km)	All LDVs (g/km)	All HDVs (g/km)	Total Cars	<b>Total Petrol</b>	Total diesel Cars	Total LGVs	<b>Total Taxis</b>	Total HGVs
Worcs Rd NEVIS Med	-3242.16256	-2605.60187	-636.56069	-2067.83012	-133.94848	-1944.49189	-512.75778	-23.67125	-170.42368
Worcs Rd DfT	-3119.66303	-2483.10234	-636.56069	-1978.03163	-113.82658	-1875.38940	-481.78135	-21.94666	-170.42368
Average	-3180.91280	-2544.35210	-636.56069	-2022.93087	-123.88753	-1909.94064	-497.26956	-22.80895	-170.42368

#### **Bromsgrove District Council**

Source apportionm	ent 2023									
		Petrol		Diesel				Petrol		
		Plugin		Hybrid			Petrol	Hybrid	Diesel	Electric
	Petrol Hybrid	Hybrid Cars		Cars	Electric Cars		Taxis	Taxis	Taxis	Taxi
Petrol Cars (g/km)	Cars (g/km)	(g/km)	Diesel Cars (g/km)	(g/km)	(g/km)		(g/km)	(g/km)	(g/km)	(g/km)
490.62290	11.81167	2.72269	3,198.72758	20.56716	-		0.01659	1.31333	65.13524	-
Ev Eft <b>202</b> 9										
		Petrol		Diesel				Petrol		
				Hybrid			Petrol	Hybrid	Diesel	Electric
	Detuel their d	Plugin		-	Fla atria Carra					
	Petrol Hybrid	Hybrid Cars		Cars	Electric Cars		Taxis	Taxis	Taxis	Taxi
Petrol Cars (g/km)	Cars (g/km)	(g/km)	Diesel Cars (g/km)	(g/km)	(g/km)		(g/km)	(g/km)	(g/km)	(g/km)
368.70035	-	2.50844	1,274.80285	-	-	10.61025	0.06082			-
388.68627	-	2.64441	1,343.90534	-	-	11.18435	0.06327	0.34721	44.10803	-
% change 2023-2029	9									
		Petrol		Diesel				Petrol		
		Plugin		Hybrid			Petrol	Hybrid	Diesel	Electric
	Petrol Hybrid	Hybrid Cars		Cars	Electric Cars	LPG Cars	Taxis	Taxis	Taxis	Taxi
Petrol Cars (g/km)	Cars (g/km)	(g/km)	Diesel Cars (g/km)	(g/km)	(g/km)	(g/km)	(g/km)	(g/km)	(g/km)	(g/km)
-24.85%	-100.00%	-7.87%	-60.15%				266.54%	-74.59%	-34.91%	
-20.78%	-100.00%	-2.88%	-57.99%				281.32%	-73.56%	-32.28%	
-22.81%	-100.00%	-5.37%	-59.07%				273.93%	-74.07%	-33.59%	
Absolute Differenc	e									
		Petrol		Diesel				Petrol		
		Plugin		Hybrid			Petrol	Hybrid	Diesel	Electric
	Petrol Hybrid	Hybrid Cars		Cars	Electric Cars	LPG Cars	Taxis	Taxis	Taxis	Тахі
Petrol Cars (g/km)	Cars (g/km)	(g/km)	Diesel Cars (g/km)	(g/km)	(g/km)	(g/km)	(g/km)	(g/km)	(g/km)	(g/km)
-121.92255	-11.81167	-0.21425	-1923.92473	-20.56716	0.00000	10.61025	0.04423	-0.97957	-22.73591	0.0000
-101.93663	-11.81167	-0.07828	-1854.82224	-20.56716	0.00000	11.18435	0.04668	-0.96612	-21.02722	0.0000

#### Bromsgrove District Council

Source ap	portionme												
		Petrol											
- · ·	Petrol	Plugin					Rigid		Artic				
Petrol	Hybrid	Hybrid		Electric			Electric		Electric		Hybrid	Electric	Biogas
LGVs	LGVs	LGVs	Diesel LGVs	LGVs		Rigid HGVs	HGVs		HGVs	Conventional	Buses	Buses	Buses
(g/km)	(g/km)	(g/km)	(g/km)	(g/km)		(g/km)	(g/km)	(g/km)	(g/km)	Buses (g/km)	(g/km)	(g/km)	(g/km)
2.83912	-	-	770.65765	-		313.06953	-	34.58385	-	410.53798	8.05721	-	0.23450
	_												
Ev Eft 202	9	Petrol								I			
	Petrol	Plugin					Rigid		Artic				
Petrol	Hybrid	Hybrid		Electric			Electric		Electric		Hybrid	Electric	Biogas
LGVs	LGVs	LGVs	Diesel LGVs	LGVs		Rigid HGVs	HGVs	Artic HGVs	HGVs	Conventional	Buses	Buses	Buses
(g/km)	(g/km)	(g/km)	(g/km)	(g/km)	(g/km)	(g/km)	(g/km)	(g/km)	(g/km)	Buses (g/km)	(g/km)	(g/km)	(g/km)
2.20505	(6/ (11))	(6/ (11))	258.40841	(6/ 111)	0.12554	154.52903	(6/ 111)	22.70065		220.82766		(6/ ((1))	(5/ 111)
2.46701	_	_	289.10796	_	0.12034	154.52903	_	22.70065		220.82766			
2.40701			205.10750		0.14045	134.32303		22.70005		220.02700			
% change	2023-2029		1										
/* 0.10.180		Petrol											
	Petrol	Plugin					Rigid		Artic				
Petrol	Hybrid	Hybrid		Electric			Electric		Electric		Hybrid	Electric	Biogas
LGVs	LGVs	LGVs	Diesel LGVs	LGVs	LPG LGVs	Rigid HGVs	HGVs	Artic HGVs	HGVs	Conventional	Buses	Buses	Buses
(g/km)	(g/km)	(g/km)	(g/km)	(g/km)	(g/km)	(g/km)	(g/km)	(g/km)	(g/km)	Buses (g/km)	(g/km)	(g/km)	(g/km)
-22.33%			-66.47%			-50.64%		-34.36%		-46.21%			
-13.11%			-62.49%			-50.64%		-34.36%		-46.21%			
-17.72%			-64.48%			-50.64%		-34.36%		-46.21%			
Absolute	Difference												
		Petrol											
	Petrol	Plugin					Rigid		Artic				
Petrol	Hybrid	Hybrid		Electric			Electric		Electric		Hybrid	Electric	Biogas
LGVs	LGVs	LGVs	Diesel LGVs			Rigid HGVs	HGVs	Artic HGVs	HGVs	Conventional	Buses	Buses	Buses
(g/km)	(g/km)	(g/km)	(g/km)	(g/km)	(g/km)	(g/km)	(g/km)	(g/km)	(g/km)	Buses (g/km)	(g/km)	(g/km)	(g/km)
-0.63407	0.00000			0.00000			0.00000	-11.88319				0.00000	
-0.37211	0.00000		-481.54969	0.00000	0.14045	-158.54049	0.00000	-11.88319				0.00000	
-0.50309	0.00000	0.00000	-496.89947	0.00000	0.13299	-158.54049	0.00000	-11.88319	0.00000	-189.71032	-8.05721	0.00000	-0.23450

#### Source apportionment 2023 Convention Hybrid Electric Biogas Motorcyc les al Coaches Coaches Coaches Coaches (g/km) (g/km)(g/km)(g/km)(g/km) 3.39440 262.83636 Ev Eft 2029 **Biodiesel Biodiesel** Biometh Motorcyc Bioethan Electric Biogas Bioethan Artic Biodiesel Convention Hybrid Rigid **Biodiesel** ane ol Cars ol LGVs HGVs al Coaches Coaches Coaches Coaches les HGVs Buses Buses Coaches (g/km) 2.05169 2.05169 \_ % change 2023-2029 **Biodiesel Biodiesel** Biometh **Convention** Hybrid Motorcyc Bioethan Bioethan Rigid Artic **Biodiesel** ane Biodiesel Electric Biogas Coaches Coaches Coaches les ol Cars ol LGVs HGVs HGVs Buses Coaches al Coaches Buses (g/km) -39.56% -39.56% -39.56% Absolute Difference **Biodiesel Biodiesel** Biometh Motorcyc Bioethan Bioethan Artic Convention Hybrid Electric Biogas Rigid **Biodiesel** ane Biodiesel Coaches Coaches les ol Cars ol LGVs HGVs HGVs Buses Coaches al Coaches Coaches Buses (g/km) -262.83636 -5.20743 0.00000 -0.09119 -1.34271 0.00000 -0.09119 -1.34271 -262.83636 -5.20743 -262.83636 -5.20743 0.00000 -0.09119 -1.34271

**Bromsgrove District Council** 

#### Table K.1 Summary of Impact - Measures supporting transition to Electric Vehicle Parc

Total EV $\Delta$	Total Reduction	% Change 2023-29 Road Emissions		
Worcester Road, Bromsgrove	-2520.20044	-44.98%		
	Total/Road NOx Ratio	% Change 2023-29 Total NOx	Banding	Compliant
Total EV A Worcester Road	78%	-35.15%	Very Large	Y

112

Agenda Item 12d

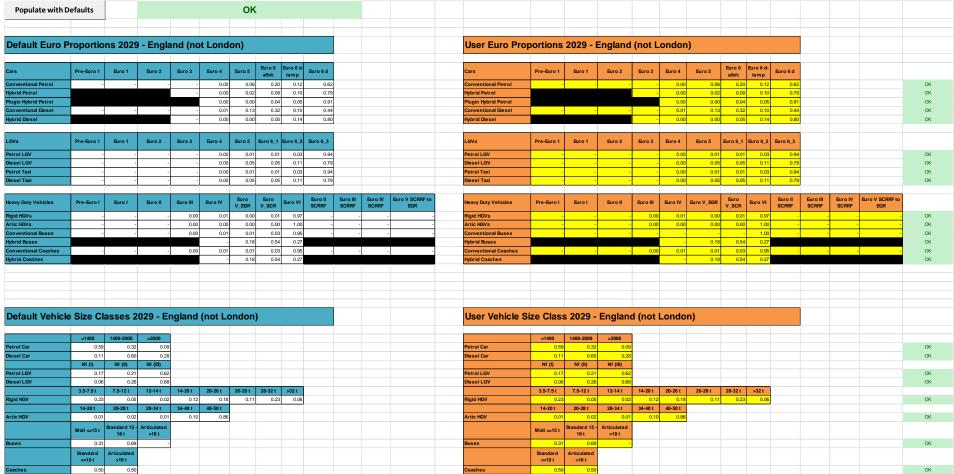
### **Bus Fleet Improvements**

#### Figure K.7 EFT Input – Bus Fleet Improvements

Primary Inputs		Pollutan	ts	Selected	Stand	lard Output	ts	Selected	Additonal Outputs	Selected
Area	England (not Lon	don) No	D <sub>x</sub>	Y	Air Qua	lity Modellin	g (g/km/s)		Breakdown by Vehicle	Y
Year	2029	PN	1 <sub>10</sub>		Emissio	ons Rates (g/k	m)	Y	Source Apportionment	Y
Traffic Format	Detailed Option	n 2 PN	1 <sub>2.5</sub>		Annual	Link Emission	IS		PM by Source	
	and a start of	co	D <sub>2</sub>						Primary NO <sub>2</sub> Fraction	
All must b	be selected								Export Outputs	
SourceID	Road Type	Traffic	Flow	% Car		% Taxi (black	cab)	% LGV	% Rigid HGV	% Artic HGV
Worcester Road Nor	Urban (not Lond	on)	8160	86.7769	5078		1.18872549	8.590686275	1.07843137	3 0.208333333
Worcester Road Sou	Urban (not Lond	on)	8715	86.655	1922	:	1.434308663	8.376362593	1.18187033	8 0.17211704
Worcester Rd Comb	Urban (not Lond	on)	16875	86.7140	7407		1.315555556	8.48	1.13185185	2 0.18962963
Advanced Options	Selected	Click the button to	:							
Bespoke Base Fleets			Du	in EFT						
Bespoke Euro Fleet	Y		Ku							
Fleet Projection Tool										
			lear Inpu	it Data						
% Bus and Coach	% Motorcycle	Speed(kph)	No	of Hours	Link Length (km)	% Gradient	Flow Dir	ection	% Load	
1.66666666	0.490196078	19.6		24						
1.62937464		22		24						
1.64740740	0.521481481	20.8		24						

#### **Bromsgrove District Council**

#### Figure K.8 Bespoke Euro Fleet – Bus Fleet Improvements



Agenda Item

12d

#### Pollut Petrol **Petrol Plugin** Diesel Electric ant All Vehicles All LDVs All HDVs Petrol Cars Hybrid Cars Hybrid Cars Diesel Cars Hybrid Cars Cars Name (g/km) (g/km) (g/km) (g/km) (g/km) Source Name (g/km) (g/km) (g/km) (g/km) 1,204.09327 Worcester Road Northbound NOx 1,024.71389 179.37938 199.79388 9.04127 3.22558 635.85271 10.68653 Worcester Road Southbound NOx 1,225.51656 1,050.58707 174.92949 207.73181 9.39949 3.35269 649.89624 10.92289 Worcester Rd Combined NOx 2,429.43118 2,075.28848 354.14270 407.54099 18.44145 6.57852 1,285.85453 21.61108

Ρ	etrol	Petrol	Diesel	Electric	Petrol	Petrol	Petrol Plugin		Electric				
Т	axis	Hybrid Taxis	Taxis	Тахі	LGVs	Hybrid LGVs	Hybrid LGVs	Diesel LGVs	LGVs	<b>Rigid HGVs</b>	<b>Rigid Electric</b>	Artic HGVs	Artic Electric
(	g/km)	(g/km)	(g/km)	(g/km)	(g/km)	(g/km)	(g/km)	(g/km)	(g/km)	(g/km)	HGVs (g/km)	(g/km)	HGVs (g/km)
	0.00043	0.75304	3.82073	-	1.18720	-	-	159.39936	-	78.88824	_	13.34237	-
	0.00053	0.93168	4.78535	-	1.21988	-	-	161.25315	-	82.05686	-	10.48858	-
	0.00097	1.68819	8.61487	-	2.40674	-	-	320.49945	-	161.14807	-	23.67301	-

	Hybrid	Electric	Biogas	Conventional	Hybrid	Electric	Biogas	TfL	TfL Hybrid	TfL Electric	TfL Biogas	
Conventional	Buses	Buses	Buses	Coaches	Coaches	Coaches	Coaches	Conventional	Buses	Buses	Buses	Motorcycles
Buses (g/km)	(g/km)	(g/km)	(g/km)	(g/km)	(g/km)	(g/km)	(g/km)	Buses (g/km)	(g/km)	(g/km)	(g/km)	(g/km)
39.86321	1.49658	-	0.05424	44.73670	0.97694	-	0.02109	-	-	-	-	0.95317
37.73954	1.42317	-	0.05663	42.22717	0.91553	-	0.02202	-	-	-	-	1.09336
77.54291	2.91586	-	0.11086	86.82026	1.88861	-	0.04311	-	-	-	-	2.05169

#### Figure K.9 EFT Output – Bus Fleet Improvements

#### Figure K.10 Calculating Impact – Bus Fleet Improvements

Page 266

Source apportionmen	t 👖														
Source Name	All Ve	hicles (g/km	) All	LDVs (g/km)	) A	II HDV	′s (g/km)	Total E	Buses	Petrol Ca	rs (g/km)	Petrol Hyl	orid Cars (¿	Petrol Plug	in Hybric
Worcester Rd Combin	ed	5,729.5977	4	4,567.8	80834	1,1	61.78940		814.13603		490.62290		11.81167		2.72269
Buses Eft 2029															
Worcs Rd EC VI 2029		2,429.4311	.8	2,075.2	28848	3	54.14270		169.32162		407.54099		18.44145		6.57852
% change 2023-2029															
Worcs Rd combined 20	029	-589	%		-55%		-70%		-79%		-17%		56%		142%
Absolute Difference															
Worcs Rd combined 20	029	-3300.16656	9	-2492.5	19862	-80	7.646707	-64	4.8144109	-83	08190764	6.	529775744	3.85	55828854
Source apportionment															
Diesel Cars (g/km) Dies	el Hybrid C	ars Electric Ca	ars (a)	Petrol Taxis	Petrol H	vh Die	sel Tax Fle	ctric Ta	Petrol I GV	Petrol Hy	Petrol Plu	Diesel I GV	Electric	Rigid HGVs	Rigid Flec
3,198.72758	20.567		- 13 (8	0.01659		-	.13524	-	2.83912			770.65765		313.06953	-
Buses Eft 2029	20.50	. 10		0.01055	1.010	55 05	.1332.1		2.03512			110.05705		515.00555	
1,285.85453	21.61	108	-	0.00097	1.688	19 8	.61487	-	2.40674	-	-	320.49945	_	161.14807	-
% change 2023-2029															
-60%		5%		-94%	29	9%	-87%		-15%			-58%		-49%	
Absolute Difference															
-1912.873051	1.043924	454	0	-0.0156258	0.3748	58 -56	.52037	0	-0.432379	0	0	-450.1582	0	-151.9215	0
Source apportionment															
Artic HGV Artic Elect Co	nventional	Hvbrid Bu Eleo	ctric B	Biogas Bu: C	Conventi	onal C	Hvbrid Co	Electric	C Biogas	Co: TfL Con	ve TfL Hvb	rid TfL Elect	ri TfL Bioga	s Motorcycle	es (g/km)
	537.70934	-	-	0.23450		83636	5.20743		- 0.091		-	-	-	3.39440	
Buses Eft 2029	,														
23.67301 -	77.54291	2.91586	-	0.11086	86.	82026	1.88861		- 0.043	11	-	-	-	- 2.05169	
% change 2023-2029															
-32%	-86%	-64%		-53%		-67%	-64%		-53	8% (	)% (	0% 0%	% 0%	-40%	
Absolute Difference														1 1	
-10.9108 0 -4	60.166436	-5.14134	0	-0.12363	-176.01	61011	-3.31882		0 -0.048	08	0	0	0	0 -1.34271	

#### Table K.2 Summary of Impact – Bus Fleet Improvements

Total Bus ∆	Total Reduction	% Change 2023-29 Road Emissions		
Worcester Road, Bromsgrove	-644.81441	-11.25%		
	Total/Road NOx Ratio	% Change 2023-29 Total NOx	Banding	Compliant
Total Bus ∆ Worcester Road	78%	-8.79%	Large	Y

### **Bus Service Improvement Plan**

#### Figure K.11 EFT Input - Bus Service Improvement Plan

Primary Inputs		Pollutants	Selected	Standard Outputs	Selected	Additonal Outputs	Selected
Area	England (not London)	NO <sub>x</sub>	Ŷ	Air Quality Modelling (g/km/s)		Breakdown by Vehicle	Y
Year	2023	PM <sub>10</sub>		Emissions Rates (g/km)	Ŷ	Source Apportionment	
Traffic Format	Detailed Option 2	PM <sub>2.5</sub>		Annual Link Emissions		PM by Source	
		CO <sub>2</sub>				Primary NO <sub>2</sub> Fraction	
All must	t be selected					Export Outputs	
SourceID	Road Type	Traffic Flow	% Car	% Taxi (black cab)	% LGV	% Rigid HGV	% Artic HGV
Worcs Rd combined	Urban (not London)	16791.5919	86.64807951	1.322090254	8.522122313	1.137474047	0.190571568

Page 268

Advanced Options	Selected	Click the button to:	:				
Bespoke Base Fleets			Run EFT				
Bespoke Euro Fleet	Y						
Fleet Projection Tool							
			lear Input Data				
% Bus and Coach	% Motorcycle	Speed(kph)	No of Hours	Link Length (km)	% Gradient	Flow Direction	% Load
1.655590498	0.524071812	20.8	24				

#### Figure K.12 Bespoke Euro Fleet – BSIP

	oportior	ns 2023	8 - Engla	nd (no	t Londo	on)		1					User Euro Pr	oportions	2023 -	England	(not L	ondon	)							
							Euro 6	Euro 6 d-												Euro 6	Euro 6 d-					
rs P	Pre-Euro 1	Euro 1	Euro 2	Euro 3	Euro 4	Euro 5	a/b/c	temp	Euro6d				Cars	Pre-Euro 1	Euro 1	Euro 2	Euro 3	Euro 4	Euro 5	a/b/c	temp	Euro 6 d				
ventional Petrol	-	-	-	0.02	0.10	0.23	0.31	0.16	0.19				Conventional Petrol	-	-	-	0.02	0.10	0.23	0.31	0.16	0.19				0
rid Petrol				0.00	0.02	0.11	0.23	0.21	0.43				Hybrid Petrol				0.00	0.02	0.11	0.23	0.21	0.43				0
gin Hybrid Petrol					0.00	0.02	0.16	0.14	0.68				Plugin Hybrid Petrol					0.00	0.02	0.16	0.14	0.68				0
nventional Diesel	-	-	-	0.01	0.10	0.34	0.37	0.09	0.08				Conventional Diesel	-	-	-	0.01	0.10	0.34	0.37	0.09	0.08				0
rid Diesel				0.00	0.00	0.01	0.10	0.23	0.65				Hybrid Diesel				0.00	0.00	0.01	0.10	0.23	0.65				0
's P	Pre-Euro 1	Euro 1	Euro 2	Euro 3	Euro 4	Euro 5	Euro 6_1	Euro 6_2	Euro 6_3				LGVs	Pre-Euro 1	Euro 1	Euro 2	Euro 3	Euro 4	Euro 5	Euro 6_1	Euro 6_2	Euro 6_3				
rol LGV	-	-	-	0.03	0.08	0.12	0.07	0.21	0.50				Petrol LGV	-	-	-	0.03	0.08	0.12	0.07	0.21	0.50				0
sel LGV	-			0.01	0.06	0.19		0.26					Diesel LGV		-	-	0.01	0.06	0.19	0.12	0.26	0.36				0
rol Taxi	-		-	0.03	0.08	0.12		0.20	0.50				Petrol Taxi		-	-	0.03	0.08	0.12	0.07	0.20	0.50				0
sel Taxi	-		<u> </u>	0.00	0.06	0.12		0.26					Diesel Taxi				0.00	0.06	0.12	0.12	0.26	0.36				0
Serrux				0.01	0.00	0.10	0.12	0.20	0.00				Dieber führ				0.01	0.00	0.10	0.12	0.20	0.00				
avy Duty Vehicles	Pre-Euro I	Euro I	Euro II	Euro III	Euro IV	Euro V_EGR	Euro V_SCR	Euro VI	Euro II SCRRF	Euro III SCRRF	Euro IV SCRRF	Euro V SCRRF EGR	Heavy Duty Vehicles	Pre-Euro I	Euro I	Euro II	Euro III	Euro IV	Euro V_EGR	Euro V_SCR	Euro VI	Euro II SCRRF	Euro III SCRRF	Euro IV SCRRF	Euro V SCRRF to EGR	
id HGVs	-	-	0.01	0.03	0.02	0.03	0.08	0.84	-	-		-	Rigid HGVs	-	-	0.01	0.03	0.02	0.03	0.08	0.84	-	-	-	-	0
c HGV s	-	-	0.00	0.00	0.00	0.01	0.03	0.96	-	-		-	Artic HGVs	-	-	0.00	0.00	0.00	0.01	0.03	0.96	-	-	-	-	0
ventional Buses	-		0.01	0.03	0.04	0.05	0.15	0.72	-	-		-	Conventional Buses	-	-	-	-	-	0.32		0.68	-	-	-	-	0
rid Buses					-	0.20	0.59	0.21					Hybrid Buses					-	0.20	0.59	0.21					0
ventional Coaches	-		0.01	0.03	0.04	0.05	0.15	0.72	-	-		-	Conventional Coaches	-	-	0.01	0.03	0.04	0.05	0.15	0.72				-	0
orid Coaches					-	0.20	0.59	0.21					Hybrid Coaches					-	0.20	0.59	0.21					0
efault Vehicle S	Size Cla	isses 2	023 - En	ngland	(not Lo	ndon	)	1					User Vehicle	Size Class	s 2023 -	Englan	d (not	Londo	n)							
	<1400	1400-2000	>2000											<1400	1400-2000	>2000										
ol Car	0.59	0.32	0.09										Petrol Car	0.59	0.32	0.09										0
el Car	0.11	0.60	0.28										Diesel Car	0.11	0.60	0.28										o
	N1 (I)	N1 (II)	N1 (III)											N1 (I)	N1 (II)	N1 (III)										
ol LGV	0.17	0.21	0.62										Petrol LGV	0.17	0.21	0.62										C
el LGV	0.06	0.26	0.68										Diesel LGV	0.06	0.26	0.68										c
	3.5-7.5 t	7.5-12 t	12-14 t	14-20 t	20-26 t	26-28 t	28-32 t	>32 t						3.5-7.5 t	7.5-12 t	12-14 t	14-20 t	20-26 t	26-28 t	28-32 t	>32 t					
I HGV	0.23	0.05	0.02	0.12	0.18	0.11	0.23	0.06					Rigid HGV	0.23	0.05	0.02	0.12	0.18	0.11	0.23	0.06					C
1	14-20 t	20-28 t	28-34 t	34-40 t	40-50 t									14-20 t	20-28 t	28-34 t	34-40 t	40-50 t								
HGV	0.01	0.02	0.01	0.10	0.86								Artic HGV	0.01	0.02	0.01	0.10	0.86								C
	Midi ≪=15 t	Standard 15 - 18 t	Articulated >18 t											Midi ⇐15 t	Standard 15 - 18 t	Articulated >18 t										
ĸ																										
													Buses	0.31	0.69											0
es	0.31	0.69 Articulated >18 t	-										Buses	0.31 Standard <=18 t	0.69 Articulated >18 t	-										0

#### Figure K.13 EFT Output – BSIP

	Pollut						Petrol Plugin		Diesel	Electric
	ant	All Vehicles	All LDVs	All HDVs	Petrol Cars	Petrol Hybrid	Hybrid Cars	Diesel Cars	Hybrid Cars	Cars
Source Name	Name	(g/km)	(g/km)	(g/km)	(g/km)	Cars (g/km)	(g/km)	(g/km)	(g/km)	(g/km)
Worcs Rd combined	NOx	5,708.36837	4,546.57896	1,161.78940	487.82635	11.74434	2.70717	3,180.49483	20.44993	-

Petrol	Petrol	Diesel	Electric	Petrol	Petrol	Petrol Plugin		Electric				
Taxis	Hybrid Taxis	Taxis	Taxi	LGVs	Hybrid LGVs	Hybrid LGVs	Diesel LGVs	LGVs	<b>Rigid HGVs</b>	<b>Rigid Electric</b>	Artic HGVs	Artic Electric
(g/km)	(g/km)	(g/km)	(g/km)	(g/km)	(g/km)	(g/km)	(g/km)	(g/km)	(g/km)	HGVs (g/km)	(g/km)	HGVs (g/km)
0.0165	59 1.31333	65.13524	-	2.83912	-	-	770.65765	-	313.06953	-	34.58385	_

Ū.		Hybrid	Electric	Biogas	Conventional	Hybrid	Electric	Biogas	TfL	TfL Hybrid	TfL Electric	TfL Biogas	
2	Conventional	Buses	Buses	Buses	Coaches	Coaches	Coaches	Coaches	Conventional	Buses	Buses	Buses	Motorcycles
) )	Buses (g/km)	(g/km)	(g/km)	(g/km)	(g/km)	(g/km)	(g/km)	(g/km)	Buses (g/km)	(g/km)	(g/km)	(g/km)	(g/km)
1	537.70934	8.05721	-	0.23450	262.83636	5.20743	-	0.09119	-	-	-	-	3.39440

### Figure K.14 Calculating Impact – BSIP

Source apportionment		_				_		
Source Name	<b>Pollutant Name</b>	All Vehicles (g/km)	All LDVs (g/km)	All HDVs (g/km)	Total Cars	Petrol Cars (g/km)	Petrol Hybrid Cars (§	Petrol Plugin Hybric
Worcester Rd Combined	NOx	5,729.59774	4,567.80834	1,161.78940	3,724.45200	490.62290	11.81167	2.72269
BSIP Eft 2029								
Worcs Rd EfT Less cars (BSIP)	NOx	5,708.36837	4,546.57896	1,161.78940	3,703.22262	487.82635	11.74434	2.70717
% change 2023-2029								
Worcs Rd Less cars (BSIP)		-0.37%	-0.46%	0.00%	-0.57%	-0.57%	-0.57%	-0.57%
Absolute Difference								
Worcs Rd Less cars (BSIP)		-21.2293764	-21.2293764	9.09495E-13	-21.2293764	-2.796550529	-0.067326521	-0.015519349

Sou	irce apportionm	ient												
Die	sel Cars (g/km)	<b>Diesel Hybrid Cars</b>	Electric Cars (g/	Petrol Taxis	Petrol Hyb	Diesel Tax	Electric Ta	Petrol LGV	Petrol Hyl	Petrol Plu	Diesel LGV	Electric LO	Rigid HGVs	Rigid Elec
	3,198.72758	20.56716	-	0.01659	1.31333	65.13524	-	2.83912	-	-	770.65765	-	313.06953	-
BSI	P Eft 2029													
	3,180.49483	20.44993	-	0.01659	1.31333	65.13524	-	2.83912	-	-	770.65765	-	313.06953	-
<mark>% c</mark>	hange 2023-2029	9												
	-0.57%	-0.57%	-	0.00%	0.00%	0.00%	-	0.00%	-	-	0.00%	-	0.00%	-
Abs	solute Differenc	e												
	-18.23274719	-0.117232813	0	-5.551E-17	-4.22E-15	-2.27E-13	0	-8.88E-16	0	0	0	0	1.648E-12	0

Source ap	portionme	nt													
Artic HGV	Artic Elect	Conventiona	Hybrid Bu	Electric Bu	<b>Biogas Bu</b>	Conventional C	Hybrid Co	Electric Co	Biogas Coa	TfL Conve	TfL Hybric	TfL Electri	TfL Biogas	Motorcycl	es (g/km)
34.58385	-	537.70934	8.05721	-	0.23450	262.83636	5.20743	-	0.09119	-	-	-	-	3.39440	
BSIP Eft 20	029														
34.58385	-	537.70934	8.05721	-	0.23450	262.83636	5.20743	-	0.09119	-	-	-	-	3.39440	
<mark>% change</mark>	2023-2029														
0.00%	-	0.00%	0.00%	-	0.00%	0.00%	0.00%	-	0.00%	-	-	-	-	0.00%	
Absolute I	Difference														
-1.3E-13	0	-3.4106E-13	-7.1E-15	0	-2.2E-16	-2.27374E-13	-3.6E-15	0	-6.9E-17	0	0	0	0	8.88E-16	

#### Table K.3 Summary of Impact – BSIP

Total BSIP $\Delta$	Total Reduction	% Change 2023-29 Road Emissions		
Worcester Road, Bromsgrove	-21.22938	-0.37%		
	Total/Road NOx Ratio	% Change 2023-29 Total NOx	Banding	Compliant
Total BSIP A Worcester Road	78%	-0.29%	Small	N

# Agenda Item 12d

#### **Bromsgrove District Council**

# **Glossary of Terms**

Abbreviation	Description
AQAP	Air Quality Action Plan - A detailed description of measures, outcomes, achievement dates and implementation methods, showing how the local authority intends to achieve air quality limit values'
AQMA	Air Quality Management Area – An area where air pollutant concentrations exceed / are likely to exceed the relevant air quality objectives. AQMAs are declared for specific pollutants and objectives
AQO	Air Quality Objective
AQS	Air Quality Strategy
ASR	Air quality Annual Status Report
BDC	Bromsgrove District Council
BEV	Battery Electric Vehicles
CO <sub>2</sub>	Carbon Dioxide
Defra	Department for Environment, Food and Rural Affairs
DfT	Department for Transport
EC	Euro Code. European vehicle emission standards for pollution.
EEA	European Environmental Agency
EFT	Emissions Factor Toolkit
EV	Electric Vehicles

# Agenda Item 12d

#### **Bromsgrove District Council**

HGV	Heavy Goods Vehicles
ICE	Internal Combustion Engine
LAQM	Local Air Quality Management
LCWIP	Local Cycling and Walking Infrastructure Plan
LEV	Low Emission Vehicle
LEVI	Local Electric Vehicle Infrastructure
LGV	Light Goods Vehicles
NEVIS	National Electric Vehicle Insight and Support
NHS	National Health Service
NO <sub>2</sub>	Nitrogen Dioxide
NOx	Nitrogen Oxides
PHE	Public Health England
PM <sub>10</sub>	Airborne particulate matter with an aerodynamic diameter of 10µm (micrometres or microns) or less
PM <sub>2.5</sub>	Airborne particulate matter with an aerodynamic diameter of 2.5µm or less
RCV	Refuse Collection Vehicles
WCC	Worcestershire County Council
WHO	World Health Organisation
WRS	Worcestershire Regulatory Services

# Agenda Item 12d

#### **Bromsgrove District Council**

# References

Bromsgrove District Council (2017) Bromsgrove District Local Plan (2011-2030)

Bromsgrove District Council (2019) Ultra Low Emission Vehicle Strategy

CBI Economics (2020) Breathing Life Into The UK Economy

CMO (2022) Chief Medical Officer's Annual report: Air Pollution

Defra (2017) UK plan for tackling roadside nitrogen dioxide concentrations

Department For Transport (2022) National Road Traffic Projections

NHS (2023) NHS Net Zero Travel and Transport Strategy

Public Health England (2018) Estimation of costs to the NHS and social care due to the health impacts of air pollution: summary report

Worcestershire County Council (2021) Bus Service Improvement Plan

Worcestershire County Council Corporate Plan (2022) 'Shaping Worcestershire's Future 2022-2027'

Worcestershire County Council (2023) Enhanced Partnership Plan and Scheme Final Draft

Worcestershire County Council (2024) *Draft* Worcestershire Electric Vehicle Charging Infrastructure (EVCI) Strategy

Worcestershire County Council (2017) Worcestershire's Local Transport Plan 2018 – 2030

Worcestershire Health and Well Bring Board (2022) Joint Health and Well Being Strategy 2022-2032

Worcestershire Regulatory Services (2024) Annual Status Report

This page is intentionally left blank